
# THE BOOK WAS DRENCHED

UNIVERSAL LIBRARY AWARINA AWARINA AWARINA

OSMANJA UNIVERSITY LIBRA	LRY
Call No. 910.9 / U26 H Accession No. Author Van Lorn H. W.	2566/
Title The Home of Manhund	1946
Title The Home of I mille	770

This book should be returned on or before the date last marked below,

# THE HOME OF MANKIND





THE STORY OF THE WORLD WE *LIVE* IN

Written and Pictured by

#### HENDRIK WILLEM VAN LOON

Author of ,, the story of Mankind the Liberation of Manikand etc.



GEORGE G. HARRAP & COMPANY LTD. LONDON SYDNEY BOMBAY

# MY SEVEREST CRITIC GEORGE G. HARRAP

First published April 1933 by GEORGE G. HARRAP & Co. LTD. 182 High Holborn, London, W.C.i Reprinted: April 1933; Not/ember 1933; February 1937; December 1939; February 1942; February 1946

Copyright. All rights reserved

BOOK PRODUCTION [WAR ECONOMYI STANDARD

THIS REPRINT IS IN CONFORMITY WITH THE AUTHORIZED ECCONOMY STANDARDS

Made in Great Britain. Text printed by Sherratt & Hughes, Manchester, illustrations by Bradford & Dickens, London

#### PUBLISHER'S NOTE

SINCE Dr Van Loon wrote his geography of the world international events have caused sudden and violent changes in certain national boundaries. In many European countries native forms of government were temporarily eclipsed, and conditions of life in those lands were largely hidden from observers in Great Britain and America.

During the war of 1939-45 it seemed well not to apply any process of revision to the geograpKical and political statements contained in the book. The cloud of war has now lifted, but the boundaries of, and the forms of government in, many countries are still in the melting-pot. In many things, however, Dr Van Loon's account is substantially correct, and no adjustment has been made for the present impression.

" History is the Fourth Dimension of Geography. It gives it both time and meaning."

### CONTENTS

CHAPTER ONE	PAGE 17
AND THESE ARE THE PEOPLE WHO LIVE IN THE WUKLD WE LIVE IN	17
CHAPTER TWO  A DEFINITION OF THE WORD ' GEOGRAPHY,' AND HOW I SHALL APPLY IT	23
CHAPTER THREE OUR PLANET: ITS HABITS, CUSTOMS, AND MANNERS	26
CHAPTER FOUR  MAPS: A VERY BRIEF CHAPTER UPON A VERY BIG AND FASCINATING SUBJECT! TOGETHER WITH A FEW OBSERVATIONS ON HOW PEOPLE SLOWLY LEARNED TO FIND THEIR WAY ABOUT ON THIS PLANET OF OURS	60
CHAPTER FIVE THE SEASONS, AND HOW THEY HAPPEN	77
CHAPTER SIX  CONCERNING THE LITTLE SPOTS OF DRY LAND ON THIS PLANET.  AND WHY SOME OF THEM ARE CALLED CONTINENTS AND OTHERS  ARE NOT	81
CHAPTER SEVEN	89
OF THE DISCOVERY OF EUROPE, AND THE SORT OF PEOPLE WHO LIVE IN THAT CONTINENT	
INTERLUDE  JUST A MOMENT, BEFORE WE GO FURTHER, WHILE I TELL YOU HOW TO USE THIS BOOK	93
CHAPTER EIGHT	96
GREECE, THE ROCKY PROMONTORY OF THE EASTERN MEDITER-RANEAN WHICH ACTED AS THE CONNECTING LINK BETWEEN THE OLD ASIA AND THE NEW EUROPE	
CHAPTER NINE	108
ITALY, WHICH BECAUSE OF HER GEOGRAPHICAL SITUATION COULD PLAY THE PART OF A SEA-POWER OR A LAND-POWER, AS OCCASION DEMANDED	

#### THE HOME OF MANKIND

CHAPTER TEN SPAIN, WHERE AFRICA AND EUROPE CLASHED	PAGE 127
CHAPTER ELEVEN FRANCE, THE COUNTRY THAT HAS EVERYTHING SHE WANTS	141
CHAPTER TWELVE BELGIUM, A COUNTRY CREATED BY SCRAPS OF PAPER	157
CHAPTER THIRTEEN LUXEMBURG, THE HISTORICAL CURIOSITY	164
CHAPTER FOURTEEN  SWITZERLAND, THE COUNTRY OF HIGH MOUNTAINS, EXCELLENT SCHOOLS, AND A UNIFIED PEOPLE WHO SPEAK FOUR DIFFERENT LANGUAGES	165
CHAPTER FIFTEEN  GERMANY, THE NATION THAT WAS FOUNDED TOO LATE	174
CHAPTER SIXTEEN AUSTRIA, THE COUNTRY THAT WAS AN EMPIRE	184
CHAPTER SEVENTEEN  DENMARK, AN OBJECT-LESSON WHICH SHOWS THAT A SMALL COUNTRY MAY ENJOY CERTAIN ADVANTAGES OVER LARGE ONES	188
CHAPTER EIGHTEEN  ICELAND, AN INTERESTING POLITICAL LABORATORY IN THE ARCTIC OCEAN	193
CHAPTER NINETEEN  THE SCANDINAVIAN PENINSULA, THE TERRITORY OCCUPIED BY THE KINGDOMS OF SWEDEN AND NORWAY	197
CHAPTER TWENTY  THE NETHERLANDS, THE SWAMP ON THE BANKS OF THE NORTH SEA THAT BECAME AN EMPIRE	209
CHAPTER TWENTY-ONE  GREAT BRITAIN, AN ISLAND OFF THE DUTCH COAST WHICH IS RESPONSIBLE FOR THE HAPPINESS OF FULLY ONE-QUARTER OF THE HUMAN RACE	216

CONTENTS	9
CHAPTER TWENTY-TWO  RUSSIA, THE COUNTRY WHOSE GEOGRAPHICAL POSITION PRE- VENTED HER FROM FINDING OUT WHETHER SHE WAS PART OF EUROPE OR OF ASIA	<b>PAGE</b> 236
CHAPTER TWENTY-THREE  POLAND, THE COUNTRY THAT HAD LONG SUFFERED FROM BEING A CORRIDOR AND THEREFORE NOW HAS A CORRIDOR OF HER OWN	256
CHAPTER TWENTY-FOUR CZECHOSLOVAKIA, A PRODUCT OF THE TREATY OF VERSAILLES	260
CHAPTER TWENTY-FIVE YUGOSLAVIA, ANOTHER PRODUCT OF THE TREATY OF VERSAILLES	263
CHAPTER TWENTY-SIX  BULGARIA, THE SOUNDEST OF ALL BALKAN COUNTRIES, WHOSE KING BET ON THE WRONG HORSE DURING THE GREAT WAR AND SUFFERED THE CONSEQUENCES	266
CHAPTER TWENTY-SEVEN RUMANIA, A COUNTRY WHICH HAS OIL AND A ROYAL FAMILY	270
CHAPTER TWENTY-EIGHT HUNGARY, OR WHAT REMAINS OF HER	272
CHAPTER TWENTY-NINE  FINLAND, ANOTHER EXAMPLE OF WHAT HARD WORK AND INTEL- LIGENCE CAN ACHIEVE AMID HOSTILE NATURAL SURROUNDINGS	275
CHAPTER THIRTY THE DISCOVERY OF ASIA	277
CHAPTER THIRTY-ONE WHAT ASIA HAS MEANT TO THE REST OF THE WORLD	281
CHAPTER THIRTY-TWO THE CENTRAL ASIATIC HIGHLANDS	283
CHAPTER THIRTY-THREE THE GREAT WESTERN PLATEAU OF ASIA	291
CHAPTER THIRTY-FOUR  ARABIAOR WHEN IS A PART OF ASIA NOT A PART OF ASIA?	308

to THE HOME OF MANKIND	
	PAGE
CHAPTER THIRTY-FIVE	313
INDIA, WHERE NATURE AND MAN ARE ENGAGED IN MASS-PRODUCTION	
CHAPTER THIRTY-SIX	326
BURMA, SIAM, ANNAM, AND MALACCA, WHICH OCCUPY THE OTHER GREAT SOUTHERN PENINSULA OF ASIA	
CHAPTER THIRTY-SEVEN	331
THE REPUBLIC OF CHINA, THE GREAT PENINSULA OF EASTERN ASIA	
CHAPTER THIRTY-EIGHT	348
KOREA, MONGOLIA, AND MANCHUKUO, WHICH MANY WILL CONTINUE TO CALL ' MANCHURIA'	
CHAPTER THIRTY-NINE	353
THE JAPANESE EMPIRE	
CHAPTER FORTY	367
THE PHILIPPINES, AN OLD ADMINISTRATIVE PART OF MEXICO	
CHAPTER FORTY-ONE	371
THE DUTCH EAST INDIES, THE TAIL THAT WAGS THE DOG	
CHAPTER FORTY-TWO	378
CHAPTER FORTY-THREE  NEW ZEALAND	389
CHAPTER FORTY-FOUR	393
THE ISLANDS OF THE PACIFIC, WHERE PEOPLE NEITHER TOIL NOR SPIN, BUT LIVE ALL THE SAME	
CHAPTER FORTY-FIVE	395
AFRICA, THE CONTINENT OF CONTRADICTIONS AND CONTRASTS	
CHAPTER FORTY-SIX	437
AMERICA, THE MOST FORTUNATE OF ALL	
CHAPTER FORTY-SEVEN	477
A NEW WORLD	
A FEW FACTS	487

489

**INDEX** 

# ILLUSTRATIONS IN COLOUR AND WASH

$\Lambda ND W \Lambda S \Pi$	PAGE
SPACE	PAGE
NEIGHBOURS	33
EROSION	64
WIND	65
50,000,000 B.C. AND A.D. 1933	96
THE OLD CONCEPTION OF THE WORLD WHEN THE EARTH WAS THE CENTRE OF THE UNIVERSE	97
WE CAN ONLY LIVE ON THE LAND BETWEEN THE HIGH MOUNTAINS AND THE SUEMERGED VALLEYS CALLED OCEANS AND SEAS	128
THE NEW CONCEPTION OF THE WORLD IN SPACE	129
EUROPE: THE CONTINENT OF COASTS, ISLANDS, AND RIVERS	160
THE GREAT ASIATIC-EUROPEAN PLANE	161
THE DIKE	192
THE NORTH SEA	193
IF THE ENGLISH CHANNEL SHOULD RUN DRY	224
COLD	225
ICE	256
WHAT LIES UNDERNEATH THE MAP OF THE ARCTIC OCEAN	257
SOUTH AMERICA	288
THE PANAMA CANAL	289
THE SUEZ CANAL	320
NORTH AMERICA	321
THE TOTAL AMOUNT OF LAND AND WATER ON OUR PLANET	328
THE MOUNTAIN PASSES OF ASIA	329
IF THE ATLANTIC SHOULD RUN DRY	344
IF THE PACIFIC OCEAN SHOULD RUN DRY	345
HOW JAPAN WAS MADE	384
AUSTRALIA AND NEW ZEALAND	385
AFRICA	416
THE ATLANTIC AND THE PACIFIC	417
THE DESERT	448
THE ZAMBESI FALLS	449
DISCOVERY OF THE SOUTH POLE	480
THE IRRIGATION DAM	481
II	

## LINE ILLUSTRATIONS

	FACE
FRONTISPIECE	2
THE HUMAN TOUCH	
ONLY ROUND OBJECTS GIVE ROUND SHADOWS	29
ECLIPSE	30
OUR SPEED THROUGH SPACE IS MUCH FASTER THAN THAT OF THE FASTEST CANNON-BALL	31
THOSE FEW SPECKS—AND THAT IS ALL WE KNOW OF OUR UNIVERSE	32
THE TIDES	33
THE LAYERS OF ATMOSPHERE	34
THEY KEEP US WARM LIKE SO MANY BLANKETS	35
HEAT	37
THE SUN HEATING THE EARTH	38
RAIN	39
RAINSTORMS ARE ONLY LOCAL AFFAIRS	41
THE CRUST OF THE EARTH IS AS FULL OF HOLES AS A SPONGE	44
WHY NOT MAKE YOUR OWN EARTHQUAKE?	45
THE RISE AND FALL OF ALL MOUNTAINS	47
THE GLACIERS IN AMERICA	48
THE GLACIERS IN EUROPE	49
IF THE HIGHEST MOUNTAINS SHOULD BE DUMPED INTO THE DEEPEST PART OF THE OCEAN!	50
HUNDREDS OF MILLIONS OF YEARS AGO THE CONTINENTS SEEM TO	
HAVE BEEN VERY DIFFERENT FROM TO-DAY	54
THE GULF STREAM IN YOUR KITCHEN	56
THE GULF STREAM	58
HOW MAPS BECAME MAPS	61
A ROMAN MAP	63
POLYNESIAN WOVEN MAP	64
MEDIEVAL MAP	65
CHURCH TOWER NAVIGATION	69
THE ZONES	78
ROCKALL—THE TOP OF A SUBMERGED CONTINENT IN THE NORTH	
ATLANTIC	82
ARE OUR PROUD CONTINENTS PERHAPS ISLANDS OF SOME LIGHTER MATERIAL?	83
13	

#### 14 THE HOME OF MANKIND

	PAG
MOUNTAINS AND SEAS MAKE EXCELLENT NATURAL BOUNDARIES	86
FROM ANIMAL TO MAN	91
COMPARE THE PROPORTIONS OF GREENLAND AND SOUTH AMERICA ON A GLOBE AND ON A FLAT MAP AND NOTICE WHAT A DIFFERENCE THAT MAKES!	94
GREECE	98
THE MEDITERRANEAN	101
ITALY	109
THE IBERIAN PENINSULA	129
A SPANISH CANYON	130
GIBRALTAR	133
FRANCE	143
THE GEOLOGY OF THE ILE DE FRANCE	148
THE ILE DE FRANCE EXPRESSED IN THE FORM OF SAUCERS	149
THE RHINE, THE MEUSE, AND THEIR DELTA	151
PARIS	153
FROM MAN TO MOLE	160
COAL IN THE MAKING	161
SWITZERLAND	167
THE MOUNTAIN PASS	168
THE CONQUEST OF THE BARRIERS	171
GERMANY	179
DENMARK IN RELATION TO NORWAY AND SWEDEN	191
ICELAND	195
THE BARREN SOIL OF THE MOUNTAINS	199
NORWAY	200
AND THE GULF STREAM DID IT	202
LOOK AT A MAP OF THE ARCTIC AND THIS IS ALL YOU SEE	204
A POLDER	212
LOCKS	213
THE ATLANTIC, IRELAND, ENGLAND, AND EUROPE	217
ENGLAND, SCOTLAND, AND IRELAND	219
THERE ARE MANY LIGHTHOUSES ON THE COASTS OF BRITAIN	224
ENGLAND ENJOYS THE ENORMOUS ADVANTAGE OF BEING SITUATED IN	
THE HEART OF THE LAND-MASSES OF OUR PLANET	226
IRELAND	232
EUROPE	237
THE RUSSIAN LANDSCAPE	239
THE OLD RUSSIAN TRADE-ROUTE	241
THE OLD RUSSIA	244
THE NEW RUSSIA	246
FASTERN SIRERIA	249

ILLUSTRATIONS	15
THE CREAT DUSCIAN BLAIN	PAGE
THE GREAT RUSSIAN PLAIN- ASIA	253
THE HIGH PLATEAU OF TIBET	278
THE MOUNTAIN GAP	285
THE LAND BRIDGE FROM ASIA TO EUROPE	288
JERUSALEM	295 299
THE DISTANCE BETWEEN THE HIGHEST MOUNTAIN TOF AND THE LOWEST OCEAN DEPTH IS II ½ MILES OR 1/700 OF THE EARTH'S	
DIAMETER	305
INDIA RICE	315 317
INDIA IS FULL OF INDIANS	320
THE BIG CHINESE RIVERS	333
THE CHINESE WALL IS THE ONLY STRUCTURE MADE BY HUMAN HANDS THAT WOULD BE VISIBLE TO AN ASTRONOMER OF THE MOON	335
THE GRAND CANAL IN CHINA	341
JAPAN	357
THE OLD JAPAN	361
THE NEW JAPAN	363
THE DUTCH EAST INDIES COMPARED TO EUROPE	373
JAVA	376
AUSTRALIA	381
AUSTRALIA'S ISOLATION	382
AUSTRALIA IS FOUND	385
THE PEARL DIVER	386
NEW ZEALAND LOOKS VERY MUCH LIKE NORWAY	391
THE CORAL ISLAND	394
AFRICA	397
ON THE WAY TO THE SLAVERY COAST	401
THE DELTA OF THE NILE	403
THE WATER HOLE	406
THE NILE	411
AFRICA	413
OASIS	4i7
CONGO AND NIGER	423
KILIMA NJARO	429
NORTH AMERICA	439
THE SEQUOIA AS HISTORICAL CONTEMPORARY	441
GREENLAND	443
NEWFOUNDLAND	444
THE THREE DISCOVERIES OF. AMERICA	447

#### THE HOME OF MANKIND

	PAGE
WASTE: THE DESERTED MINE	449
HOW AMERICA DAWNED UPON EUROPE	451
THE CARIBBEAN	452
IF THE CARIBBEAN SHOULD RUN DRY	453
THE FIRST RAILWAY TRACK	456
YOSEMITE	458
THE MISSISSIPPI	459
THE SOIL OF THE PLAINS	460
THE INTERIOR OF A VOLCANO AFTER THE OUTER CRUST HAS ERODED	462
AWAY REMAINS BEHIND AS A SOLID MOUNTAIN	
THE OLDEST MOUNTAINS ARE BY NO MEANS THE HIGHEST	465
SOUTH AMERICA	467
THE RAILWAY ACROSS THE ANDES	468
THE LLANOS OF VENEZUELA	470
THE AMAZON	471
F THE STRAIT OF MAGELLAN SHOULD RUN DRY	474
WE HAVE FERTILIZED FAR TOO MANY OF OUR FIELDS IN THIS WAY	481
WHAT IS THE ANSWER?	483

#### **ChapterII**

# AND THESE ARE THE PEOPLE WHO LIVE IN THE WORLD WE LIVE IN

IT sounds incredible, but nevertheless it is true. If everybody in this world of ours were six feet tall and a foot and a half wide and a foot thick (and that is making people a little bigger than they usually are), then the whole of the human race (and, according to the latest available statistics, there are now nearly 2,000,000,00 descendants of the original *Homo sapiens* and his wife) could be packed into a box measuring half a mile in each direction. That, as I just said, sounds incredible, but if you don't believe me figure it out for yourself, and you will find it to be correct.

If we transported that box to the Grand Canyon of Arizona and balanced it neatly on the low stone wall that keeps people from breaking their necks when stunned by the incredible beauty of that silent witness of the forces of Eternity, and then called little Noodle, the dachshund, and told him (the tiny beast is very intelligent and loves to oblige) to give the unwieldy contraption a slight push with his soft brown nose, there would be a moment of crunching and ripping as the wooden planks loosened stones and shrubs and trees on their downward path, and then a low and even softer *bumpity-bumpity-bump* and a sudden splash when the outer edges struck the banks of the Colorado River.

Then silence and oblivion.

The human sardines in their mortuary chest would soon be forgotten.

The Canyon would go on battling wind and air and sun and rain as it has done since it was created.

The world would continue to run its even course through the uncharted heavens.

The astronomers on distant and near-by planets would have noticed nothing out of the ordinary.

A century from now, a little mound, densely covered with vegetable matter, would perhaps indicate where humanity lay buried.

And that would be all.

I can well imagine that some of my readers will not quite like this story and will feel rather uncomfortable when they see their own proud race reduced to such proportions of sublime insignificance.

There is, however, a different angle to the problem—an angle which makes the very smallness of our numbers and the help-lessness of our puny little bodies a matter of profound and sincere pride.

Here we are, a mere handful of weak and defenceless mammals. Ever since the dawn of the first day we have been surrounded on all sides by hordes and swarms of creatures infinitely better prepared for the struggle for existence. Some of Man's early competitors were a hundred feet long and weighed as much as a small locomotive, while others had teeth as sharp as the blade of a circular saw. Many varieties went about their daily affairs clad in the armour of a medieval knight. Others were invisible to the human eye, but they multiplied at such a terrific rate that they would have taken entire possession of the earth in less than a year's time if it had not been for certain enemies, who were able to destroy them almost as fast as they were born.

Whereas Man could only exist under the most favourable circumstances, and was forced to look for a habitat among the few small pieces of dry land situated between the high mountains and the deep sea, these fellow-passengers of ours considered no summit too high and found no sea too deep for their ambitions. They were apparently made of the stuff that could survive regardless of its natural surroundings.

When we learn on eminent authority that certain varieties of insects are able to disport themselves merrily in petroleum (a substance we would hardly fancy as the main part of our daily

diet) and that others manage to live through such changes in temperature as would kill all of us within a very few minutes, when we discover to our gruesome dismay that those little brown beedes who seem so fond of literature that they are for ever racing around in our bookcases continue the even tenor of their restless days minus two or three or four legs, while we ourselves are disabled by a mere pin-prick on one of, our toes, then we sometimes begin to realize against what sort of competitors we have been forced to hold our own, ever since we made our first appearance upon this whirling bit of rock, lost somewhere in the darkest outskirts of an indifferent universe.

What a side-splitting joke Man must have been to his pachydermatous contemporaries, who stood by and watched this pinkish sport of nature indulge in its first clumsy efforts to walk on its hind legs without the help of a convenient tree-trunk or branch!

But what has become of those proud owners of almost 200,000,000 square miles of land and water (not to mention the unfathomable oceans of air) who ruled sublime by right of eminent domain based upon brute force and sly cunning?

The greater part has disappeared from view, except where as "Exhibits A" or "B" we have kindly given them a little parking space in one of our museums devoted to natural history. Others, in order to remain among those present, were foxctd to go into domestic service, and to-day in exchange for a mere livelihood they favour us with their hides and their eggs and their milk and the beef that grows upon their flanks, or drag such loads as we consider a little too heavy for our own lazy efforts. Many more have betaken themselves to out-of-the-way places, where we permit them to browse and graze and perpetuate their species, because, thus far, we have not thought it worth while to remove them from the scene and claim their territory for ourselves.

In short, during only a couple of thousand centuries (a mere second from the point of view of Eternity) the human race has made itself the undisputed ruler of every bit of land, and at this present day it bids fair to add both air and sea to its

domains. And all that, if you please, has been accomplished by a few hundred million creatures who enjoyed not one single advantage over their enemies except the divine gift of Reason.

Even there I am exaggerating. The gift of Reason in its more sublime form and the ability to think for oneself arc restricted to a mere handful of men and women. They therefore become the masters who lead. The others, no matter how much they may resent the fact, can only follow. The result is a strange and halting procession, for, no matter how hard people may try, there are ten thousand stragglers for every true pioneer.

Whither the route of march will eventually lead us we do not know. But in the light of what has been achieved during the last four thousand years there is no limit to the sum total of our potential achievements—unless we are tempted away from the path of normal development by our strange inherent cruelty, which makes us treat other members of our own species as we would never have treated a cow or a dog or even a tree.

The earth and the fullness thereof have been placed at the disposal of Man. Where they have not been placed at his disposal he has taken possession by right of his superior brain and by the strength of his foresight and his shot-guns.

This home of ours is a good home. It grows food enough for all of us. It has abundant quarries and clay beds and forests from which all of us can be provided with more than ample shelter. The patient sheep of our pastures and the waving flax fields with their myriad of blue flowers, not to forget the industrious little silk-worm of China's mulberry-trees, all contribute to shelter our bodies against the cold of winter and protect them against the scorching heat of summer. This home of ours is a good home, ilt produces all these benefits in so abundant measure that every man, woman, and child could have his or her share with a little extra supply thrown in for the inevitable days'of rest!

\3ut Nature has her own code of laws. They are just, these laws, but they are inexorable and there is no court of appeal.

Nature will give unto us and she will give without stint, but

**in return** she demands that we study her precepts and abide by her dictates.

A hundred cows in a meadow meant for only fifty spell disaster—a bit of wisdom with which every farmer is thoroughly familiar. A million people gathered in one spot where there should be only a hundred thousand cause congestion, poverty, and unnecessary suffering, a fact which apparendy has been overlooked by those who are supposed to guide our destinies.

That, however, is not the most serious of our manifold errors. There is another way in which we offend our generous fostermother. (Man is the only living creature capable of mass movements of hostility against its kind. Dog does not eat dog—tiger does not eat tiger—yea, even the loathsome hyena lives at peace with the members of his own species. But Man hates Man, Man kills Man, and in the world of to-day the prime concern of every nation is to prepare itself for the coming slaughter of some more of its neighbours.

This open violation of Article I of the Great Code of Creation, which insists upon peace and goodwill among the members of the same species, has carried us to a point where soon the human race may be faced with the possibility of complete annihilation. For our enemies are ever on the alert. If *Homo sapiens* (the all-too-flattering name given to our race by a cynical scientist to denote our intellectual superiority over the rest of the animal world)—if *Homo sapiens* is unable or unwilling to assert himself as the master of all he surveys, there are thousands of other candidates for the job, and it ofttimes seems as if a world dominated by cats or dogs or elephants or some of the more highly organized insects (and how they watch their opportunity!) might offer very decided advantages over a planet top-heavy with batdeships and siege-guns.

Will Mankind find and grasp a clue which will lead them safely through this hideous and shameful labyrinth?

In a humble way the author of this little book hopes to point to **the** one and only path out of that lugubrious and disastrous blind alley into which we have strayed through the clumsy ignorance of our ancestors. It will take time, it will take hundreds of years of slow and painful education to enable us to find the true road of salvation. But that road leads towards the consciousness that we are all of us fellow-passengers on one and the same planet. Once we have got hold of this absolute verity—once we have realized and grasped the fact that for better or for worse this is our common home—that we have never known another place of abode—that we shall never be able to move from the spot in space upon which we happened to be born—that it therefore behoves us to behave as we would if we found ourselves on board a train or a steamer bound for an unknown destination—we shall have taken the first but most important step towards the solution of that terrible problem which is at the root of all our difficulties.

We are all of us fellow-passengers on the same planet, and the weal and woe of everybody else means the weal and woe of ourselves!

Call me a dreamer and call me a fool—call me a visionary or call for the police or the ambulance to remove me to a spot where I can no longer proclaim such unwelcome heresies. But mark my words, and remember them on that fatal day when the human race shall be requested to pack up its little toys and surrender the keys of happiness to a more worthy successor.

The only hope for survival lies in that one sentence:

WE ARE ALL FELLOW-PASSENGERS ON THE SAME PLANET, AND WE ARE ALL EQUALLY RESPONSIBLE FOR THE HAPPINESS AND WELL-BEING DF THE WORLD IN WHICH WE HAPPEN TO LIVE.

#### Chapter II

# A DEFINITION OF THE WORD 'GEOGRAPHY,' AND HOW I SHALL APPLY IT

BEFORE we start out upon a voyage we usually try to find out more or less definitely whither we are bound and how we propose to get there. The reader who opens a book is entitled to a little information of the same sort, and a short definition of the word 'Geography' will therefore not be out of order.


I happen to have the *Concise Oxford Dictionary* on my desk and that will do as well as any other. The word I am looking for appears on page 479, edition of 1931.

**Geography.** Science of the earth's surface, form, physical features, natural and political divisions, climate, productions populations, etc.

I could not possibly hope to do better, but I shall stress some of the aspects of the case at the expense of others, because I intend to 'place Man in the centre of the stage. This book will not merely discuss the surface of the earth and its physical features, together with its political and natural boundaries. I would rather call it a /study of Man in search of food and shelter and leisure for himself and for his family, and an attempt to find out the way in which. Man has either adapted himself to his background or has reshaped his physical surroundings in order to be as comfortable and well-nourished and happy as is compatible with his own limited strength.

It has been truly said that the Lord hath some very strange customers among those who love Him, and indeed we shall find our planet inhabited by a weird and extraordinary variety of fellow-boarders. Many of them, upon first acquaintance, will appear to be possessed of very objectionable personal habits and of general characteristics which we would rather not encounter in our own children. But **two** billion human beings, even if they do not cut

much of a figure when packed in a wooden box, arc still a very respectable number of people, and amongst so many there is of course the widest possible scope for all sorts of experiments of an economic and social and cultural nature. It seems to me that those



THE HUMAN TOUCH

experiments deserve our attention before anything else. For a mountain is, after all, merely a mountain until it has been seen by human eyes and has been trod by human feet and until its slopes and valleys have been occupied and fought over and cultivated by a dozen generations of hungry settlers.

The Atlantic Ocean was just as wide and deep and as wet and salty before the beginning of the thirteenth century as after, but it took the human touch to make it what it is to-day—a bridge between the New World and the Old, the highway for the commerce between East and West.

For thousands of years the endless Russian plains lay ready to offer their abundant harvests to whomsoever should take the trouble to sow the first grain. But the aspect of that country to-day would be a very different one if the hand of a German or a Frank, rather than that of a Slav, had guided die iron-pointed stick that ploughed the first furrows.

The islands of Nippon would shake and quake just as incessantly whether they happened to be inhabited by Japanese or by the remnants of die now defunct Tasmanian race, but in the latter case they would hardly be able to feed 85,000,000 people, while the British Isles, if they had been overrun by Neapolitans or Berbers instead of having been conquered by resdess fighters from northern Europe, would never have become the centre of an empire one hundred and fifty times as large as the mother-country and containing one-quarter of all the human beings now assembled on our planet.

Generally speaking, I have paid more attention to the purely <sup>1</sup> human' side of geography than to the commercial problems which are held to be of such great importance in a day and age devoted to mass production.

But experience has taught me that no matter how eloquent you wax upon the subject of importing and exporting, and the output of coal mines and oil reservoirs and bank deposits, you will never be able to tell your reader something which he can remember from one page to the next. Whenever he has need of such figures he will be obliged to look them up once more and verify them with the help of a dozen contradictory (and often self-contradictory) handbooks on commercial statistics.

Man comes first in this geography.

His physical environment and background come next.

The rest is given whatever space remains.

#### Chapter III

# OUR PLANET: ITS HABITS, CUSTOMS, AND MANNERS

LET US begin with an old and trusted definition: "The world is a small, dark object, entirely surrounded by space."

It is not a 'sphere' or a ball but a 'spheroid,' which is first cousin to a sphere, and consists of a ball slighty flattened at the poles. The so-called 'poles' you can find for yourself by sticking a knitting needle through the centre of an apple or an orange and holding the object straight in front of you. Where the knitting needle emerges from the apple or the orange, there the poles are situated, one in the middle of a deep sea (the North Pole) and the other on top of a high mountain plateau.

As for the 'flatness' of the polar regions, it need not disturb you in the least. For the axis of the earth from pole to pole is only ah shorter than the diameter taken at the equator. In other words, if you were the proud possessor of a globe of three feet in diameter (and few globes that you can buy in the shops are as large as that—you would have to go to a museum to find one), the axis would be only  $\frac{1}{8}$  of an inch shorter than the equatorial diameter, and it would hardly show unless the workmanship had been of exceptional fineness.

Nevertheless the fact is of considerable interest to explorers who are trying to find their way through the polar regions and to those who make a study of the higher forms of geography. But for die purposes of the present book it is sufficient that I have mentioned it. Your physics master has probably one of those little contraptions in his laboratory that will show you hdw the poles could not help becoming flat as soon as our speck of dust began to revolve upon its own axis. Ask him to let you see it. That will save you a trip to the home of all the meridians.

The earth, as we all know, is a planet. We have inherited the word from the Greeks, who had observed or thought they had observed that certain stars were for ever moving across the skies while others apparently stood still. They therefore called the former 'planets' or 'wanderers,' and the latter 'fixed stars,' because, having no telescopes, they could not follow them on their peregrinations. As for the word 'star/we do not know its origin, but it probably has something to do with a Sanskrit root, which was in turn connected with the verb 'to strew.' If that be true the stars would then be the little flames 'strewn' all over the heavens, a description which is quite pretty and fits the case admirably.

The earth spins round the sun and depends upon the sun for its light and heat. As the sun is more than seven hundred times as large as all the planets put together, and as the temperature of the sun near the surface is about 6000° Centigrade, the earth need not feel apologetic because she borrows her humble little portion of comfort from a neighbour who can so easily spare these few charitable rays.

In olden days people believed that the earth was situated in the centre of the universe, a small, flat disc of dry land entirely surrounded by the waters of the ocean and suspended in the air like the coffin of Mohammed. A few of the more enlightened Greek astronomers and mathematicians seem to have had a very definite suspicion that this theory must be wrong. After several centuries of very hard and very straight thinking they came to the conclusion that the earth was not flat, but round, and that it did not hang quietly suspended in the air and in the exact centre of the universe, but that it was flying through space at a considerable speed round a much larger object which was called the sun.

At the same time they suggested that those other shining little orbs which seemed to revolve around us against a common background of so-called 'fixed stars' were merely our fellow-planets, children of the same mother-sun and subject to the identical laws of behaviour which regulated our own daily conduct—such as getting up and going to bed at certain regular hours, and being

obliged to follow a track which had been laid out for us at the day of our birth and from which we could not stray without running the risk of instant destruction.


During the last two hundred years of the Roman Empire the thinking part of the population had accepted this hypothesis as something so self-evident that it could no longer be considered a subject for debate. But when the Church became all-powerful, in the fifth century, it was no longer safe to harbour such ideas, least of all that one which proclaimed the earth to be round. We should not judge them too harshly. In the first place, the earliest converts to Christianity generally belonged to those classes of society that had been the least exposed to the current learning of the times. And, furthermore, they were firmly convinced that the end of the world was near at hand, when Christ would return to the former scene of His sufferings to separate the good from the evil. He would return in the midst of all His glory and for every one to behold. But, so they reasoned, and quite correctly from their own point of view, if this were to be the case (and they had no doubt upon the subject) then the world must be flat. For otherwise Christ would have to make His reappearance twice—once for the benefit of the people on the western hemisphere and once for the benefit of those on the other side of the world. Such a procedure, of course, would be absurd and undignified, and therefore entirely out of the question.

The Church, therefore, for almost a thousand years insisted upon teaching that the earth was a flat disc and that it was the centre of the universe. In learned circles, among the scientists of a few of the monasteries and among the astronomers of some of the rapidly growing cities, the old Greek conception of a round world, revolving around the sun, together with a number of other planets, was never quite discarded. Most of the men who held this to be true did not openly dare to talk about the subject, but kept their ideas stricdy to themselves. For they knew that a public discussion would merely upset the peace and quiet of millions of their less intelligent fellow-citizens while it would do nothing to bring the solution of the problem any nearer.

Since then, the Church people too, with very few exceptions.

have been forced to accept the notion that the planet on which we live must be a ball. By the end of the fifteenth century the evidence in favour of this ancient Greek theory had become too overwhelming to be refuted any longer. And it was and is based upon the following observations:

In the first place, there is the fact that when we approach a mountain or a ship at sea we first of all notice the summit or the



ONLY ROUND OBJECTS GIVE ROUND SHADOWS

top of the mast and only very gradually, as we come nearer, are we able to see the rest of the object under observation.


In the second place, when a partial eclipse of the moon takes place, the shadow of the earth on the moon is a circle, and only a ball will cause a circular shadow.

In the third place, the other planets and stars too are spheres, and why should ours alone among so many billions be an exception?

And finally, when we travel northward towards the pole, the familiar constellations of the stars (the signs of the Zodiac of

the ancients) disappear lower and lower below the horizon, but they arise again and come higher and higher the nearer we return to the equator.

I hope that I have brought forward enough indisputable facts to prove that the planet on which we happen to live must be round. But should the evidence be insufficient to satisfy you, go to any reliable professor of physics. He will take one of those stones that arc for ever falling from high towers and he will let it do tricks with the law of gravity which prove beyond the shadow



ECLIPSE


of a doubt that the earth must be a sphere. If he uses very simple words and does not talk too fast you may be able to understand him, but only if you know a great deal more about mathematics and physics than I do.

Here I could indulge in a great many very learned statistics, which, however, would not be of the slightest use to you. The average mind (the author's mind included) is simply not fit to follow such calculations with any degree of comfort. Take light for example. Light travels at the rate of speed of 186,000 miles per second. It goes seven times round the earth while you snap your fingers once. And yet the light from the nearest of the fixed stars (Alpha Ccntauri, if you want the correct address) must travel four and one-third years at the rate of 186,000 miles per second ere it strikes our eyes. The sun can reach us in eight minutes and Jupiter in three minutes, but the Pole Star, which plays such an important *rolle* in the science of navigation, would

#### OUR PLANET: HABITS AND MANNERS 31

need four hundred and sixty-six years to send us a single ray of light.

Alas, most of us get slightly dizzy when we are asked to 'imagine' such a distance, and the very idea of a light-year, or the distance covered by a ray of light in a single year, or  $365 \times 24 \times 60 \times 60 \times 186,000$  miles, becomes something so enormous that as a rule we say, "Oh, yes,' and then go out and play with the cat or turn on the radio.



OUR SPEED THROUGH SPACE IS MUCH FASTER THAN THAT OF THE FASTEST CANNON-BALL


But we are all familiar with railway trains. Let us try it that way:

An ordinary passenger train, going day and night without stops, would need five-sevenths of a year to reach the moon. But it would need three hundred years to get to the sun. It would need 8,300 years to get to the suburbs where the planet Neptune lives. All that, however, would be mere child's play compared to a trip to the nearest of the fixed stars, for that would mean a voyage of 75,000,000 years. As for the Pole Star, the train would need 700,000,000 years to get there, and 700,000,000 years is a long time, a very long time. If we put the duration of life for the average human being at about seventy years (which is a very sanguine estimate), 10,000,000 generations of human beings would have been born and would have died ere that train got to the star of the mariner.

And now we are talking only about the visible part of the

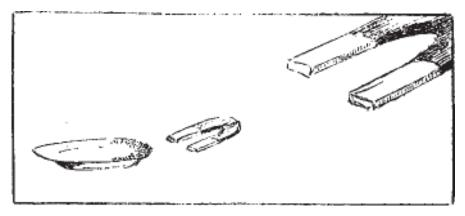


THOSE FEW SPECKS—AND THAT IS ATJL WE KNOW OF OUR UNIVERSE





universe. Our telescopes are a great deal better than the funny little contraptions with which the contemporaries of Galileo searched the sky, and incidentally made some of the most remarkable discoveries. Even so, they are still very imperfect, and until we improve our lenses a thousand-fold we shall not make much headway. Therefore, when we talk about the universe, what we really mean is "that small part of the universe which is visible and which has come under human observation, or under



THE TIDES

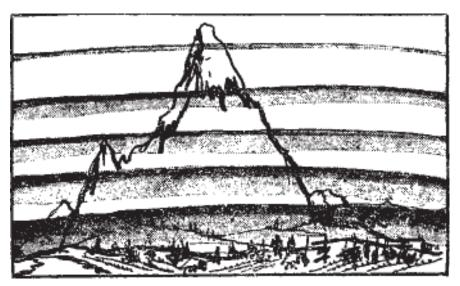
the observation of those sensitive photographic plates which are substituted nowadays for the human eye." As to the rest of the universe, the still invisible part, alas, we know nothing about it. And what is worse, we dare not even guess.

Among all those millions of luminaries which are our more immediate neighbours there are only two which influence our own existence in a very direct and noticeable fashion, and those two are the sun and the moon. The sun, because he provides our planet with heat and light and helps to produce that strange aquatic phenomenon which we know as the 'tides'; the moon, beciuse she takes a larger part in influencing the behaviour of the ocean, being so much nearer to the earth.

The moon is really quite near to us. Therefore, although it is much smaller than the sun (if we represent the sun by our familiar out-sized globe of three feet diameter, the earth would Bu

be a green pea and the moon the mere point of a pin) the moon has a much stronger 'pull' on the surface of the earth than the sun.

If the earth consisted entirely of solid matter, that pull of the moon would hardly make itself felt. But almost three-fourths of the surface of the earth consists of water and that water follows the moon on its peregrination across the earth, just as iron filings



THE LAYERS OF ATMOSPHERE

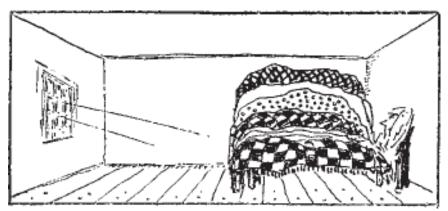
spread out upon a sheet of paper will follow the toy magnet you pass over the table.

All day and all night long a broad strip of water, several hundred miles wide, is following in the wake of the moon. When it enters bays and harbours and the mouths of rivers, and becomes gready condensed, it causes the tides of twenty or thirty or forty feet difference which make navigation in those waters such a very difficult feat. When the sun and the moon happen to be on the same side of the earth, the pull is of course much stronger than when the moon is there alone, and then we get a so-called 'spring-tide'; and a spring-tide in many parts of the world is something very much akin to a small inundation.

The earth is entirely surrounded by a layer of nitrogen and

oxygen which we call the atmosphere or the 'air/ This layer is supposed to be about 300 miles thick, and it turns round together with the earth just as the skin of an orange turns round with the inside of the orange which it protects.

Recently a Swiss professor in a specially designed balloon went over ten miles up in the air, into that part of the atmosphere which had never been visited before. That was quite a feat, but 290 miles remain to be explored.



THEY KEEP US WARM LIKE SO MANY BLANKETS

The atmosphere, together with the surface of the earth and the sea, is the laboratory in which all our different sorts of weather, our winds and our rainstorms and blizzards and our dry periods, are manufactured. As these influence our happiness and well-being every hour of our lives we ought to discuss them here in considerable detail.

The three factors which make our climate what it is (but rarely, alas, what it should be) are the temperature of the soil, the prevailing wind, and the amount of moisture which is present in the air. Originally 'climate' meant the 'slope of the earth.' For the Greeks had noticed that as the surface of the earth 'sloped' further and further towards the poles, both the temperature and the humidity of the spots they visited also changed, and thus 'climate' came to mean the atmospheric condition of any given region rather than its exact geographic position.

(To-day, when we speak of the 'climate' of a country we mean

the average weather conditions which prevail there during the different seasons of the year, and it is in that sense that I shall use the word.


First let me say something about those mysterious winds which Jiave played such a great part in the civilization of mankind. For without the regular 'trade-winds' of the equatorial ocean the discovery of America might have been deferred until the age of the steamboat. Without the dew-laden breezes, California and the countries of the Mediterranean would never have reached that degree of prosperity which sets them apart from their neighbours in the north and in the east. Not to mention the particles of rock and sand which, swept forward by the wind, will act as gigantic, invisible sheets of sand-paper, and which after millions of years will grind even the most powerful mountain ranges from the face of the earth.

A wind is a current of air which flows from one place to another. But why does a current of air flow from one place to another? Because some of the air is usually warmer than the rest and therefore lighter, and has a tendency to rise as high as it can go. When that happens cooler air flows inward at lower levels to replace it.

We know, of course, how we can produce hot air in any given room—by the simple expedient of lighting a fire. Among the planets the sun is the stove and the planets are the rooms which are to be heated. Now a stove causes a considerable commotion in the air—a circular commotion. The hot air will rise towards the ceiling. As soon as it gets there it will be further removed from the original source of heat than it was before, and as a result it will begin to cool off. The cooling process will cause it to lose its lightness and to fall back towards the earth. But as soon as it gets a little lower it will once more get in touch with the stove. Once more it will grow warmer and lighter and once more it will begin to rise. And so on and so forth, until the stove goes 3ut. But then the walls of the room, which have absorbed considerable heat while the stove was burning, will keep the room warm for a shorter or longer time, depending upon the material of which they are made.

These walls may be compared to the soil on which we happen to live. Sand and rocks absorb heat quicker than a rain-soaked marsh, but by the same token they let go of it with much greater ease. As a result, the desert is uncomfortably cold a short time after the setting of the sun, while a forest remains warm and comfortable for hours after the entrance of darkness.

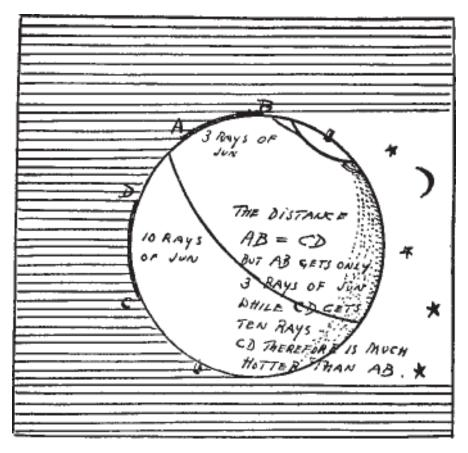
Water is a veritable reservoir for the storing up of heat. As a result all countries situated on or near the ocean enjoy a much



more even temperature than those set in the heart of a continent.

If you have tried to make the bathroom a little less shivery on an extra cold day with a small electric heater, you will know that much depends upon the angle at which that little stove is placed. The same holds true for the sun. In the tropics the rays of the sun hit the surface of the earth much more directly than near the poles. Rays of sunlight, therefore, a hundred miles wide, landing fairly and squarely upon a hundred miles of African forest or South American wilderness, will be able to devote their entire strength to these hundred miles of territory and to nothing else. But near the poles rays of sunlight a hundred miles wide will cover a stretch of land or ice that is twice as wide (as the picture will show you much more easily than a thousand words could hope to do), and the heating power of those hundred miles of sunlight near the poles will therefore be halved, just as an oilburner which is supposed to keep a six-room flat at a comfortable temperature will prove a failure when called upon to perform a similar service for a twelve-room flat.

On their way to our planet the sunrays pass through the atmosphere, but they pass through so easily and quickly that they hardly influence the temperature of that faithful terrestrial blanket. Then they hit the earth, and the earth stores up the heat and slowly surrenders part of it to the atmosphere. That fact,



THE SUN HEATING THE EARTH

incidentally, explains why it is so cold on the top of a mountain. For the higher we get, the less the heat of the earth has been able to make itself felt. If the sun heated the atmosphere directly and the atmosphere in its turn heated the earth, it would be just the other way round and our mountain tops would not be covered with snow.

And now we come to the most difficult part of the problem. Air is not just 'air' in our sense of the word. It has both




substance and weight. The lower layers of air, therefore, are under a much higher pressure than the higher ones. When you want to flatten out a leaf or a flower you put it between the pages of a book and then put twenty other volumes on top of it because you know that the pressure will be greatest in the book that is at the bottom of the pile. The pressure under which we human beings live is considerably more than most of us suspect. It is fifteen pounds per square inch. That means that we would be crushed flat except for the fortunate circumstance that we are filled with the same air as that which surrounds us. Even so, 30,000 pounds (the pressure upon a body of average size) is a respectable amount. If you have any doubts upon the subject, try to lift a small goods wagon.

Within the realm of the atmosphere itself, however, that pressure is constandy changing. We know this through an invention of Evangelista Torricelli, a pupil of Galileo, who about the middle of the seventeenth century gave us the barometer, that well-known instrument by which we are able to measure the pressure of the air at any time of day or night.

As soon as these Torricellian tubes had been placed upon the market, people began to experiment with them. They noticed that the pressure fell by about an inch for every 900 feet one ascended above sea-level. Then followed another discovery which did much to make meteorology, the study of atmospheric phenomena, a reliable science in forecasting the weather.

Certain physicists and geographers began to suspect that there was a definite connexion between the pressure of the air and the direction of the prevailing winds, or vice versa. But, in order to establish some irrefutable law regulating the behaviour of all air-currents, it was first necessary to spend several centuries collecting the data from which to draw a few definite conclusions. When this had been done it was shown that certain parts of the world enjoyed an air pressure well above that of the mean sea-level, while others had pressures far below that at mean sea-level. The first of these were then called high-pressure areas and the second low-pressure areas. Next it was definitely established that winds would always tend to blow from high-pressure areas to

low-pressure areas and that the velocity and strength of the wind would depend upon the highness of the high-pressure area and the lowness of the low-pressure area. And when the high-pressure



RAINSTORMS ARE ONLY LOCAL AFFAIRS

was very high and the low-pressure was very low, then we would have a very violent wind—a storm, a cyclone, or a hurricane.

The winds not only keep our living quarters, the earth, decendy ventilated, but they also play a great part in the distribution of that rain without which a normal development of plant life and animal life would be completely impossible.

Rain is merely evaporated water from the oceans and from the inland seas and from the inland snow-fields, which is carried

along by the air in the form of vapour. As hot air can hold much more vapour than cold air, the water-vapour will be carried along without much difficulty until the air grows colder. Then part of it is condensed and falls back upon the surface of the earth in the form of rain or hail or snow.

The rainfall of any given region therefore will depend almost entirely upon the winds to which it is exposed. If we have a seacoast separated from the mainland by mountains (a very common occurrence) and the winds blow from the sea, the coastal region will be wet and damp. For the wind, being forced to rise into higher regions (where the pressure is lower), will cool off as it gets further and further away from the sea-level and it will shed its vapour in the form of rain and snow and will reappear on the other side of the mountain range as a dry wind.

The rainfall of the tropics is both regular and abundant because the enormous heat of the land makes the air rise to a great height, where it gets cooled off and is obliged to release most of its vapour, which thereupon returns to earth in the form of heavy sheets of rain. But as the sun is not always right over the equator, but moves to the north and south of it, most of the equatorial regions have two seasons during which there are terrific rainstorms and two seasons relatively dry.

But those regions which are exposed to steady air-currents flowing from colder to warmer regions are by far the worst off. For as the winds pass from the cold area to the hot one, their capacity for absorption becomes steadily greater, and therefore they do not release the vapour they carry, causing many parts of this earth to be turned into deserts where it may not rain more than once or twice every ten years.

So much for the general subject of wind and rain. A detailed discussion will follow when we describe each individual country.

And now a few words about the earth itself, and about that thin crust of hardened rock on which we live.

There are a great many theories about the nature of the interior of our planet, but our definite knowledge upon the subject is still exceedingly vague. Let us be honest. How high have we ever been up in the air or how low down into the bowels of the earth?


On a globe of three feet in diameter, the highest mountain in the world, Mt Everest, would appear about as thick as a thin piece of tissue paper, and the deepest hole in the ocean, just east of the Philippine Islands, would be represented by a dent of the size and shape of a postage stamp. Well, we have never yet descended to the utmost depths of the ocean and we have never yet climbed Everest. We have been a little higher than the top of this Himalayan giant in balloons and flying machines, but when all is said and done, even after the successful flights of the Swiss Professor Piccard and others,  $^{29}/_{30}$  of the atmosphere still remain to be explored. As for the water, we have never yet descended below <sup>1</sup> of the total depth of the Pacific Ocean, and, incidentally, the depth of the deepest sea is greater than the height of the highest mountain. If we dumped Everest into the deepest part of the ocean its top would be several thousand feet below the surface of the sea.

In the light of our present-day knowledge, however, these facts prove nothing at all about the origin and the subsequent development of the crust of the earth. Neither (as our grandfathers so fondly hoped) can we turn to our volcanoes for information about the true inner nature of our planet, for we have come to realize that those are not outlets for the hot substance that is supposed to fill the interior of the earth.

In round numbers there are still some 320 active volcanoes left. There used to be 400 others on the active list, but these have since been retired and pensioned off with the rank of ordinary or common mountains.

The great majority of these volcanoes are situated near the seacoast. Indeed, the most restless part of the world's crust, Japan (where the seismograph shows a slight volcanic disturbance four times every day, or 1447 times a year), is a group of islands, and Krakatoa and Martinique, the most tragic victims of recent volcanic outbursts, were islands also.

In view of the close proximity of sea to volcano, it was quite natural that people should have tried to explain all volcanic eruptions as the result of water seeping into the inner part of the earth, thereby causing a sort of gigantic boiler explosion with the well-known disastrous results of an overflow of lava and steam. But since then we have discovered several very busy volcanoes hundreds of miles away from the sea, and that theory, too, has therefore come to nought. Ask me again about all this two cen-

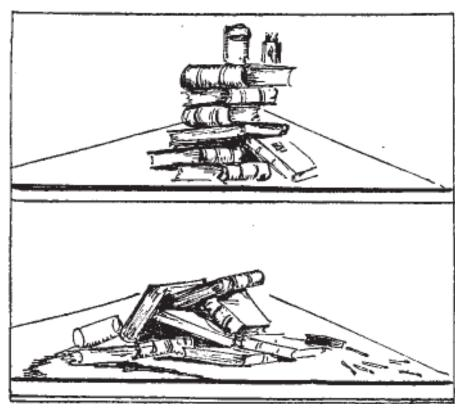


THE CRUST OF THE EARTH IS AS FULL OF HOLES AS A SPONGE

turies hence; at the present moment we can only shake our heads and repeat: "We do not know."

Meanwhile, what about the surface of the earth itself? We used to talk so glibly about the rock of ages that would for ever defy the changes of time. Modern science is less confident and regards this rock and all other rocks as something living and therefore subject to constant change. The rain raineth upon it and the wind bloweth upon it, and together, with the help of Jack Frost and his glaciers, they cause the mountains to wither away at the rate of three inches every ten centuries. If there

were no counter-moves to offset these erosive attacks, the older mountains would have disappeared long ago; even the Himalayas would have been turned into a vast plain in about 116,000,000 years. But there are counter-activities and plenty of them.



WHY NOT MAKE YOUR OWN EARTHQUAKE?


In order to get at least a vague idea of what is really happening all around us, take half a dozen clean handkerchiefs and spread them out flat on the table, one on top of the other. Then push all six together by moving your hands very slowly towards each other. You will get a pile of curiously wrinkled linen with mountains and valleys and folds and counter-folds all over it, and that pile of curiously wrinkled linen will bear a very close resemblance to the crust of the earth. That crust is part of an enormous structure racing through space and constantly losing some of its heat. Like all things that are cooling off, it is slowly

contracting. As you probably know, when an object contracts the outer surface will get curiously rumpled and creased, like a couple of handkerchiefs being pushed together.

The best guess at the present moment (but remember that it is only a guess) tells us that the diameter of the earth has shrunk some thirty miles since the beginning of our independent existence as a planet. That does not seem very much when you think of it as a straight line. But remember the tremendous scope of the cujrved planes with which we are dealing. The surface of the world is 96,550,000 square miles. A sudden change of only a few yards in diameter would be enough to cause a catastrophe which none of us would survive.


Nature therefore works very slowly her wonders to perform. She insists upon maintaining a proper balance in everything she does. When she allows one expanse of water to run dry (Great Salt Lake, Utah, is rapidly dwindling away, the Lake of Constance in Switzerland will be gone in another 100,000 years) she starts another in some other part of the world; and when she permits certain mountain-ranges to disappear (the Alps in Central Europe will be as flat as the American prairies in another 60,000,000 years) then another part of the crust in a totally different corner of the globe is slowly being reshaped and wrinkled into a fresh mountain-range. That, at least, we believe to be the case, although as a rule the process is far too slow and gradual to allow us to make any concrete observations of the changes that are taking place.

There is, however, an exception to this general rule. When left to herself, Nature is in no particular hurry. But when aided and abetted by man, she sometimes proves herself an uncomfortably fast worker. And ever since man became truly civilized and invented his little steam-engines and his little sticks of dynamite, the surface of the earth has been transformed so rapidly that our great-grandparents would hardly recognize their own pastures and gardens, were they to come back to us for a little holiday. Our greed for timber and the ruthlessness with which we have denuded whole mountain-ranges of their blanket of forests and shrubs have turned vast regions into primeval wildernesses. For



THE RISE AND FALL OF ALL MOUNTAINS

as soon as the forests were gone, that fertile soil which for so many years had faithfully clung to the rocky surface of the hill-sides was brutally washed away and the barren slopes became a menace to the surrounding country-side. The rain was then no longer held captive by the turf and by the roots of the trees, but was able to



THE GLACIERS IN AMERICA

rush down in torrents and cataracts, destroying everything it met on its way towards the valleys and plains.

And this unfortunately is not said in a flight of high rhetorical exaggeration. We don't have to go back to the glacial periods when, for reasons as yet unexplained, the whole of northern Europe and northern America lay buried beneath a heavy blanket of ice and snow which dug such dangerous grooves through entire mountain ranges. We need only go as far back as the era of the Romans, who were first-rate exploiters (weren't they the ' practical men' of antiquity?) and who in less than five genera-

tions completely changed the climate of their own peninsula by the senseless destruction of everything that had thus far helped to make Italy a country of well-balanced and even temperature. And what the Spaniards did to the mountains of South America,



THE GLACIERS IN EUROPE

when they allowed the fertile terraces, built by countless generations of patient little Indians, to go to ruin, is a fact of such recent occurrence as to need no further elucidation.

Of course that was the easiest way to deprive the natives of their livelihood and reduce them to obedience by way of starvation—just as the extinction of the buffaloes by the United States Government was the most practical method of turning fierce warriors into dirty, slovenly reservation-parishioners. But these



IK THE HIGHEST MOUNTAIN SHOULD BE DUMPED INTO IHE DEEPEST PART OF THE OCEAN!

## EXPLANATION OF PAGE 50

If we dumped the highest mountains of the world into the deepest part of the ocean (35,410 feet) situated between the Philippines and Japan, even Mount Everest would be more than 6,000 feet under water and the others in proportion. They are: 1. Everest (29,141); 2. Kinchinjinga, also in Asia, near Nepal (28,146); 3. Aconcagua in the Argentine (22,863); 4. Chimborazo in Ecuador (20,498); 5. McKinley in Alaska (20,300), the highest mountain in North America; 6. Kilima Njaro in Africa (19,321); 7. Logan in Canada (19,850); 8. Elbruz in the Caucasus (18,600); 9. Popocatepetl in Mexico (17,881); 10. Ararat in Armenia (16,925), the mountain on which Noah's ark stranded; 11. Mont Blanc in the French Alps, the highest mountain in Europe (15,781); 12. Fujiyama in Japan (12,991). (Incidentally, there are twelve more mountains in the Himalayas which are higher than Aconcagua, but I do not mention them here because no one has ever heard of them.)

The highest spot on which human beings live all the year is the village of Gartok (13) in Tibet (14,518). The highest lake is Titicaca (14) in Peru (12,466). The highest cities are (15) La Paz (11,800) and (16) Quito (9,343) in South America. The cloister of the Saint Bernard Pass (17) in Switzerland is the highest spot where people live all the year round in Europe (8,111); while Mexico City (18) is the highest town in North America (7,415). Finally there is the Dead Sea (19) in Palestine, which is 1,290 feet below sea-level.

cruel and senseless measures carried their own punishment with them, as any one familiar with the North American plains or the Andes will tell you.

Fortunately this is among the few problems of practical geographical importance which have at last penetrated to the consciousness of those who sit in the seats of the mighty. No Government to-day would any longer tolerate such scandalous interference with the soil upon which we all depend for our well-being. We have no control over the cosmic changes which take place in the crust of our planet. But to a certain extent we can control a vast number of details which make for a greater or smaller rainfall in any given territory and which will prevent fertile regions from being turned into howling deserts. We may not know anything about the inside of this earth, but we have at least learned a great many things about the outside. And every day we add to the sum total of this useful knowledge and use it wisely for the benefit of all.

But I regret to say that we have no such control over the greater part of the earth's surface—that part which we call the oceans and the seas. Almost three-quarters of our globe are uninhabitable because they are covered by a layer of water, differing in depth from a couple of feet (near the shore) to over 35,000 feet in the famous 'deep' just east of the Philippines.

This layer of water can be roughly divided into three main parts. The most important of these is the Pacific Ocean, which covers 64,000,000 square miles. The Atlantic Ocean covers 31,500,000 square miles, and the Indian Ocean 29,000,000. Inland seas account for another 2,000,000 square miles, while lakes and rivers take up about 1,000,000 square miles of their own. All this submerged territory was and is lost to us as a place of residence, unless we are able to re-develop those gills which our ancestors of a few million years ago possessed and of which we still show the traces on the day of our birth.

This abundant supply of water may at first seem a complete waste of perfectly good territory and it may make us regret thai

our planet is as wet as it happens to be. For when we remember that 5,000,000 square miles of the land that is at our disposal are desert and that 19,000,000 square miles are steppes or plains of the semi-useless Siberian variety, while a considerable number of other millions of square miles are uninhabitable because they are either too high for us to live in (like the Himalayas and the Alps) or too cold (like the territory around the North and South Poles) or too wet (like the swamps of South America) or too densely covered with forests (like the forests of central Africa) and must therefore be deducted from the 55,510,000 square miles that are described as 'land,' we feel that we could make excellent use of a few more miles of added territory.


But it is extremely doubtful whether we could exist if it were not for this vast reservoir of heat, which we call the sea. The geological remnants of prehistoric times show us conclusively that there have been times when there was more land and less water than to-day, but invariably these were periods of intense cold. The present balance of 1:3 between land and water is an ideal one if our present climate is to continue indefinitely, and we shall all of us be much better off if it does not get disturbed.

This vast ocean which encircles the entire globe (in this respect the ancients had guessed right) is, like the solid crust of the earth, in constant motion. The moon and the sun, through their power of gravity, attract it and cause it to rise to a considerable height. Then there is the heat of the day which takes part of it away in the form of vapour. The cold of the polar regions covers it with ice. But from a practical point of view as something directly affecting our own well-being, the air-currents or winds must be accorded first rank for their influence upon the surface of the ocean.

When you blow long enough on your plate of soup, you will notice that the soup begins to move in the direction away from your mouth. When certain air-currents hit the surface of the ocean for years and years in succession, they will cause 'drifts' which will move in a direction away from that particular current. Whenever there are a number of air-currents blowing from different directions, these different 'drifts' will neutralize each

## THE HOME OF MANKIND

other. But when the winds are steady, as they are for example on both sides of the equator, the drifts become veritable currents, and these currents have played a very important part in the history of the human race and in making certain areas of the world inhabitable which otherwise would be as cold as Greenland's icy shores.



HUNDREDS OF MILLIONS OF YEARS AGO THE CONTINENTS SEEM TO HAVE BEEN VERY DIFFERENT FROM TO-DAY

A map of these ocean rivers (for that is what many of those currents really are) will show you where they are situated. The Pacific Ocean has a number of such currents. The most important of these, as important in its way as the Gulf Stream of the Atlantic, is the Japan current, or Kuro Siwo (which means the Blue Salt Current), which is caused by the north-east trade-winds. After having done its duty by Japan, it crosses the northern Pacific

and bestows its blessings upon Alaska, which it keeps from being too cold for human habitation, and then, turning sharply towards the south, gives California its agreeable climate.

But when we speak of ocean currents we think first of the Gulf Stream, that mysterious river, some fifty miles wide and 1500 feet deep, which for untold centuries has kept the northern part of Europe well supplied with the tropical heat of the Gulf of Mexico and which accounts for the fertility of England, Ireland, and all the North Sea countries.

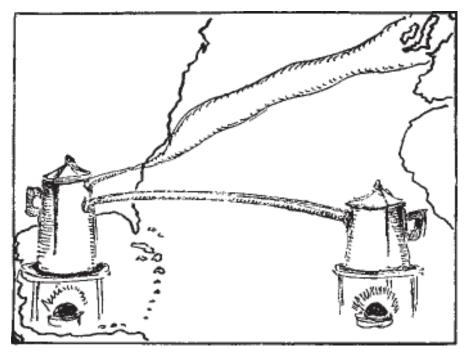
The Gulf Stream has an interesting career of its own. It begins with the famous North Atlantic Eddy, a drift rather than a current, which like a gigantic maelstrom turns round and round in the central part of the Atlantic and enfolds within itself that pool of semi-stagnant water which has become the home of billions of little fishes and floating plants and which, as the Sargasso or 'Seaweed Sea,' played a most important part in the history of early navigation. If once the trade-winds (the eastern winds that blew just north of the tropics) had blown your ship into the Sargasso Sea, you were lost. At least, that is what the sailors of the Middle Ages firmly believed. Your vessel would find itself caught by miles and miles of solid seaweed and every one on board would slowly perish through hunger and thirst, while the ghastly wreck would remain for ever bobbing up and down beneath the cloudless sky as a silent warning to others who might be tempted to defy the gods.

When finally Columbus sailed placidly through the heart of this dullish stretch of water, it was shown that the fairy story about miles and miles of solid seaweed had been grossly exaggerated. But even to-day there is something mysterious and uncanny to most people in that name 'Sargasso Sea.' It sounds medieval. It smacks of one of Dante's infernal circles. Actually, however, it is no more exciting than the duck pond in your park.

But to return to the Gulf Stream. Part of the North Atlantic Eddy finally finds its way into the Caribbean Sea. There it is joined by a current that moves westward from the coast of Africa. These two currents, in addition to its own water, are too much

for the Caribbean Sea. Like a cup that has been over-filled, the stream flows over into the Gulf of Mexico.

The Gulf of Mexico has not got room for all this additional water, and, using the straits between Florida and Cuba as a spigot, it pours forth a broad stream of hot water (80° Fahrenheit) which thereupon is called the Gulf Stream. When the Gulf Stream leaves the spigot it flows at the rate of five miles an hour,



THE GULF STREAM IN YOUR KITCHEN

which is one of the reasons why the old sailing vessels gave it a wide berth whenever they could and preferred to make a lengthy detour rather than try to navigate against a current which so severely delayed their progress.

From the Gulf of Mexico the Gulf Stream moves up northward, following the American coast until finally it is deflected by the shape of the eastern shore, when it begins its voyage across the north Atlantic. Just off the Grand Banks of Newfoundland it meets the so-called Labrador Current, which, coming fresh from the glacial regions of Greenland, is as cold and uninviting as the Gulf Stream is warm and hospitable. Out of the meeting of these

two mighty currents arises that terrible fog which has given that part of the Atlantic such a dreadful reputation. It also accounts for the presence of those large numbers of icebergs which have played such a hideous part in the nautical history of the last fifty years. For, cut off by the summer's sun from their solid Greenland moorings (those glaciers that still cover ninety per cent of that vast island), these bergs drift slowly southward until they are caught by the eddy caused by the meeting of the Gulf Stream and the Labrador Current.

There they float around while they slowly melt. This melting process it is that makes them so dangerous, for only the tops remain visible while the ragged edges stay under water, just deep enough to cut through the hull of a ship as a knife cuts through butter. That whole region to-day is forbidden territory for all ocean liners, and it is constantly watched by United States patrol vessels (a special ice patrol, paid for by all nations) which blow up the smaller bergs and warn vessels of die presence of the bigger ones. Fishing boats, however, love this territory, for fishes which were born in the Arctic and were therefore accustomed to the cold temperature of the Labrador Current feel very unhappy in the tepid water of the Gulf Stream. While they are slowly making up their minds whether to go back to the Pole or try to swim across the warm Gulf Stream, they are caught by the nets of those French fishermen whose ancestors patronized the legendary Grand Banks of America hundreds of years before any one else. The two little islands of St Pierre and Miquelon, off the coast of Newfoundland, are the last remaining remnants of that vast French empire which two centuries ago covered the greater part of the North American continent.

As for the "Gulf Stream, after leaving the so-called Cold Wall (produced by the difference in temperature between the Gulf Stream and the Labrador Current) well to the north, it then leisurely moves across the Atlantic Ocean and spreads fan-wise over the coast of western Europe. Some of it turns southward and drifts along the coasts of Spain and Portugal. France and England and Ireland and Holland and Belgium and Denmark and the Scandinavian peninsula also benefit from a much milder



THE GULF STREAM

temperature than they would otherwise enjoy. Having thus done its duty by humanity, this strange current, carrying more water than all the rivers of the world combined, withdraws discreedy into the Arctic Sea. This sea thereupon finds itself so full of aquatic substance that it must find relief by sending out a current of its own, that Greenland Current which in turn is responsible for that Labrador Current I have just described. But remember it is the air that is warmed by these currents that benefits these countries and not the current itself.

It is a fascinating story.

It is such a fascinating story that I am sorely tempted to give far too much space to this chapter alone. But that I must not do.

This chapter can only be a background—a general background of meteorology and oceanography and astronomy against which, the actors in our play shall shortly act their part.

Now let us drop the curtain for a second.

When it rises the stage is set for a new act.

That act will show you how men learned to find their way across those mountains and seas and deserts that had to be conquered ere we could truly call this world our home.

The curtain rises again.

Act II: Maps and methods of navigation.

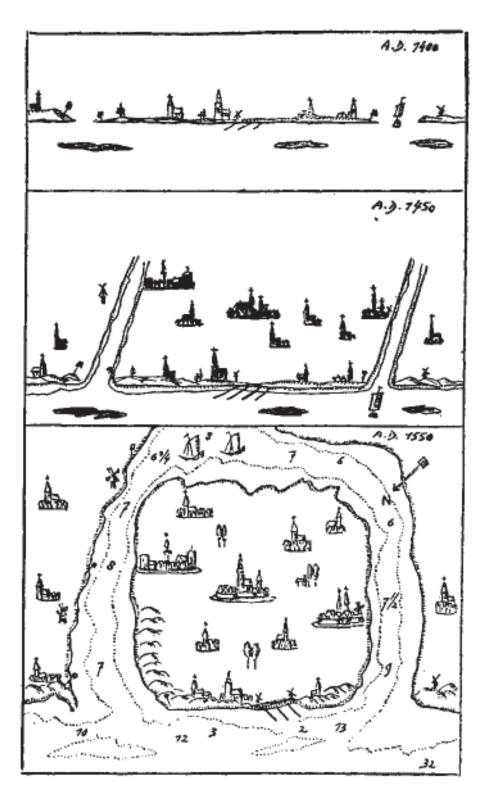
## Chapter IV

MAPS: A VERY BRIEF CHAPTER UPON A VERY BIG AND FASCINATING SUBJECT: TOGETHER WITH A FEW OBSERVATIONS ON HOW PEOPLE SLOWLY LEARNED TO FIND THEIR WAY ABOUT ON THIS PLANET OF OURS

WE ARE SO accustomed to maps that it is almost impossible for us to imagine a time when there were no maps, when the notion of travelling according to a map was as foreign to man's conception of ultimate possibilities as the idea of traversing space in the form of a mathematical formula would be to us to-day.

The ancient Babylonians, who were such excellent geometricians that they could make a cadastral survey of their entire kingdom (that survey was made in 3800 B.C., or 2400 years before Moses was born), have left us a few clay tablets containing what must have been an oudine of their domains, but these were hardly maps in our sense of the word. The Egyptians, in order to get every penny of taxes they could sweat out of their hard-working subjects, also made a survey of their kingdom, which showed that they knew enough about practical mathematics to perform this difficult task. But no maps in the modern sense of the word have so far been found in any of the royal sepulchres.

The Greeks, the most curious-minded and nosey people of the ancient world, wrote endless treatises upon the subject of geography, but we know next to nothing about their maps. Here and there in some great commercial centre there seem to have been engraved bronze tablets showing the best route to be followed if a merchant wanted to get from one part of the eastern Mediterranean to another. But none of these tablets has ever been dug up and we have no idea what they looked like. Alexander



HOW MAPS BECAME MAPS

the Great, who covered greater distances than any other human being did before him and than many have done after him, must have been possessed of a certain 'geographical sense,' for he maintained a special body of professional 'pacers'—men who went ahead of the army and kept an accurate account of the distances the indefatigable Macedonians wandered in their search for the gold of India. But of regular maps, which would have been understandable to ourselves, not a vestige, not a scrap, not a line.

The Romans (the most marvellously organized 'systematic plunderers' of which the world has any account until the beginning of the great colonial epoch in Europe), who in quest of plunder went everywhere, lived everywhere, built roads everywhere, gathered taxes everywhere, hanged and crucified people everywhere, left the ruins of their temples and swimming-pools everywhere, seem to have been able to administer a world-empire without a single map worthy of the name. It is true their writers and orators quite frequently make mention of their maps and assure us that these were of remarkable accuracy and entirely dependable. But the only Roman map that has come down to us (if we except a small and insignificant piece of an ancient plan of Rome in the second century of our era) is something so primitive and clumsy that it is of no earthly value to modern man except as a historical curiosity.

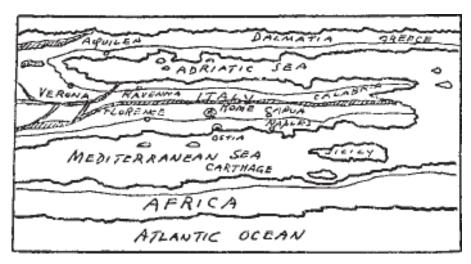
It is known to historians as the Peutinger map because it was a man called Conrad Peutinger, town clerk to the city of Augsburg, who first conceived the idea of having it broadcasted by means of the recently invented printing-presses of Johann Gutenberg of Strassburg. Unfortunately Peutinger did not have the original to work from. The manuscript map he used was a thirteenth-century copy of a third-century original, and during those thousand years rats and mice had made away with a great many important details.

Even so, the general outline was undoubtedly that of the Roman original, and if that was the best the Romans could do they still had a great deal to learn. I will draw a copy of it here and let you judge for yourself. After a long and patient study

MAPS 63

of the document you will slowly begin to recognize what was in the mind of the Roman geographers. But you will also recognize that we have made enormous progress since the days when this spaghetti-shaped 'world' was the last word in travel literature for a Roman general bound for England or the Black Sea.

As for the maps of the Middle Ages, we can pass them by without any special comment. The road to Heaven was more important than the shortest route from the mouth of the Rhine

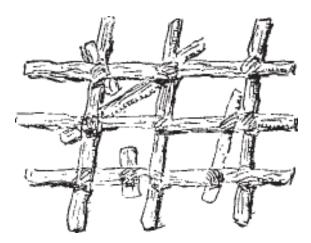


A ROMAN MAP

to the mouth of the Danube, and maps became mere funny pictures, full of headless monsters (the poor Eskimos, huddled in their furs until their heads were no longer visible, were the originals for this fanciful notion) and snorting unicorns and spouting whales and hippogrifs and krakens and mermaids and griffons and all the other denizens of a world bewildered by fear and superstition. Jerusalem was of course shown as the centre of the world, and India and Spain were the ultimate limits, beyond which no man could hope to travel, and Scotland was a separate island, and the Tower of Babel was ten times as big as the entire city of Paris.

Compared to these products of the medieval cartographers, the woven maps of the Polynesians (they look for all the world like something done by the children in a kindergarten, but they are exceedingly handy and very accurate) are veritable masterpieces of the navigator's ingenuity. Not to mention the work of the Arabs, and of the Chinese, whose very existence, however, was hardly realized in medieval times. Nor was there any real improvement until the end of the fifteenth century.

For then the Turks conquered the bridge-head connecting Europe with Asia, land traffic into the Orient was permanendy



POLYNESIAN WOVEN MAP

interrupted, and it suddenly became necessary to find a new, way to the Indies by the way of the open sea. That meant an end to the old familiar system of sailing by the church-towers of the nearest mainland or sailing by the sound of the dogs barking along the shore. And it was this necessity of finding one's way across the ocean without seeing anything at all for weeks at a time except sky and water which brought about the great improvement in the navigating methods of that day.


The Egyptians seem to have ventured as far as Crete but no further, and there was a constant interchange of commerce between the two peoples. The Cretans sent colonists to Palestine in the time of Ramescs II. The Phoenicians and the Greeks were 'church-tower sailors' at heart, although a few times they did quite remarkable things and even ventured as far as the Congo River and the Scilly Islands. Even then they undoubtedly hugged the shore as much as possible and at night pulled their boats up






mmmn

k • X





WIND

MAPS 65

on dry land to escape being blown towards the open sea. As for the medieval merchants who navigated the Mediterranean, the North Sea, and the Baltic before the mariner's compass was known to them, they were never for more than a few days without a glimpse of some distant mountain range.



MEDIEVAL MAP

If they found themselves lost in the open, they had only one way in which to discover where the nearest land might be. For that purpose they always carried a few pigeons. They knew that pigeons would take the shortest route to the nearest bit of dry land. When they no longer knew what course to follow, they set one of their pigeons loose and observed the way it flew. Then they steered in that general direction taken by the bird until they saw the mountain tops and could make for the nearest harbour to ask where they might happen to be.

Of course during the Middle Ages even the average person was more familiar with the stars than we are to-day. He had to be, because he lacked all sorts of information which nowadays comes to us in the printed form of almanacs and calendars. The more intelligent skippers therefore could find their way by studying the stars and by setting their course according to the Pole Star and the constellations. But in northern climes, where the sky was usually overcast, the stars were no great help. And navigation would have continued to be a painful and costly business of sailing by God and by guess (mostly the latter) if it had not been for the compass, which was in use in Europe about the middle of the thirteenth century. But the origin and the history of the compass are still shrouded in deep mystery, and what I tell you here is a matter of speculation rather than formal knowledge.

Genghis Khan, a little slant-eyed Mongolian who during the first half of the thirteenth century ruled an empire slightly larger than any other that ever existed (it reached from the Yellow Sea to the Baltic and maintained itself in Russia until 1480), seems to have carried some sort of compass with him when he crossed the vast central Asiatic deserts. But it is impossible to say when the sailors of the Mediterranean had their first glimpse of this "blasphemous invention of the Devil," as the Church people called it, which soon afterwards was to carry their vessels to the ends of the earth.

Inventions of that sort, which are of world-wide importance, all seem to start in the same vague way. Some one returning from Jaffa or Famagusta probably brought a compass with him which he had bought from a merchant in Persia, who had told him that he had got it from some one who had just returned from India or China. The rumour spread through the ale-houses of the ports. Others wanted to see the funny little needle that had been bewitched by Satan and that would tell you where the north was, no matter where you happened to be. Of course, they did not believe such a thing could be true. Nevertheless, they asked their friend to bring them one too the next time he came back from the East. They even gave him the money, and

MAPS 67

six months later they had a little compass of their own. The darned thing worked! Then everybody must have a compass. Merchants in Damascus and Smyrna received urgent calls for more compasses. Instrument-makers in Venice and Genoa began to manufacture compasses on their own account. Suddenly we hear of compasses in every part of Europe. And within a few years the little glass-covered metal box had become such a commonplace sight that no one thought it worth while to write about an instrument that everybody had long since taken for granted.

So much for its career which must for ever remain shrouded in mystery. But as for the compass itself, our knowledge about it has made great progress since first the sensitive needle guided the Venetians from their lagoons to the delta of the Nile. For example, we have discovered that the needle of the compass does not point to the true north except on a few spots on the globe, while at all other places it points either a little to the east or a little to the west—a difference which is technically known as the 'variation of the compass.' This is due to the fact that the magnetic north and south poles do not coincide with the North and South Poles of our planet but are several hundred miles towards the south and the north of the geographic Poles. The northern magnetic pole is situated in the island of Boothia Felix, an island to the north of Canada, where Sir James Ross first located it in 1831, and the southern magnetic pole is situated at 73° S. Lat. and 156° E. Long.

It follows therefore that it is not enough for a captain to have merely a compass on board. He must also have charts which show him the variations of his compass in different parts of the world. That however has to do with the science of navigation and the present volume is not a handbook on navigation. Navigation is an exceedingly difficult and complicated branch of learning which refuses very positively to let itself be reduced to simple little words of one syllable. For our present purpose it is enough if you will kindly remember that the compass was used in Europe during the thirteenth and fourteenth centuries and that it was of tremendous help in making navigation a reliable science, and notimerely a matter of fortunate guessing and

hopelessly complicated calculations, which were far beyond the mental reach of most people.

But that was only a beginning.

One could now tell whether one were sailing north or north-by-cast or north-east or north-east or north-east or north-east or north-east or north-east or in any of the other thirty-two 'general directions' indicated by the compass. But for the rest, the medieval skipper had only two other instruments to help him to find out in what part of the ocean he might be.

In the first place, there was the lead-line. The lead-line was almost as old as the ships themselves. It would show the depth of the sea at any given point, and if one had a chart indicating the different depths of the sea through which one was slowly wending one's way the lead-line would give some indication of the approximate neighbourhood in which one found oneself.

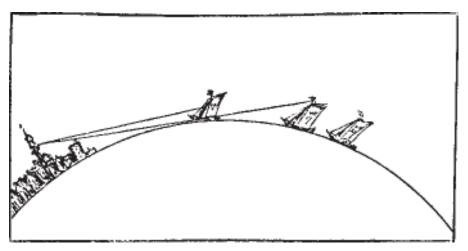
And then there was the log. The log originally was a small log of wood which was thrown overboard from the bow and which was then closely watched to see how long it took to pass the stern. As the length of the ship from stern to bow was of course known, one could then figure out how much time the vessel needed to pass a given point and that would show (more or less) how many miles the ship was making per hour.

The log of wood was gradually given up for the log-line, a long and thin but very strong piece of rope with a triangular piece of wood at the end. This rope had been beforehand divided into so many pieces by means of knots made at regular intervals and the moment it was heaved overboard another sailor started a sand-glass running. When all the sand had run through the glass (one knew of course beforehand how long that would take—two or three minutes) one pulled in the line and counted the knots that had run through one's hands while the sand-glass was emptying its contents from one bulb into the other. After that, a very simple calculation would show how fast the vessel was going, or as sailors say, "how many knots."

But even if the captain knew the speed of his ship and the general direction it was following, there were the currents and the tides and the winds to upset even the most careful of his MAPS 69

calculations. As a result, an ordinary ocean voyage, even long after the introduction of the compass, remained a most hazardous undertaking. The people who worked on the theoretical end of the problem realized that in order to make it something else, they would have to find a substitute for the old church-tower.

I am not trying to be funny when I say this. The church-tower or the tree on top of the high dune or the windmill on the dike or the barking of a watch-dog had been of such tremendous



CHURCH-TOWER NAVIGATION

importance in the realm of navigation because it was a *fixed point*, something that would not change its position, no matter what happened. And given one such 'fixed point/ the sailor could then make his own deductions. "I must go further towards the east," he would say to himself, remembering the last time he had been in that part of the world, or "further towards the west or south or north to arrive where I want to be." And the mathematicians of that day (brilliant men, by the way, who, considering the scanty information and the faulty instruments at their disposal, did as good work as was ever done in their particular field) knew perfectly well where the crux of the situation lay. They must find a fixed point in nature to act as a substitute for the fixed point established by man.

They began their search about two centuries before Columbus (I am mentioning his name because 1492 is a date every man,

woman, and child seems to know) and they have not finished it even in this day of wireless time-signals and under-water signals and mechanical steering-gears.

Suppose you find yourself at the foot of a tower on top of which there waves a flag. That flag will then be right straight over your head and as long as you remain at the foot of your tower it will be right straight over your head. But if you move away from it and try to look at it, you must lift your eyes at an angle, and that angle will depend upon the distance you are away from the tower.

And once this 'fixed spot' had been discovered the rest would be comparatively easy, for it would all be a matter of angles, and even the Greeks had known how to measure angles, for they had laid the foundation for the science of trigonometry which deals with the relationship between the sides and the angles of the triangle.

This brings us to the most difficult part of this chapter, indeed, I might say of the entire book—the search for what we now call latitude and longitude. The true method to establish one's latitude was discovered hundreds of years before longitude. Longitude (now that we know how to find it) looks much simpler than latitude. But it offered certain almost insurmountable difficulties to our clockless ancestors. Whereas latitude, being merely a matter of careful observation and even more careful figuring, was something they were able to solve at a comparatively early date.

Since navigation, depending as it does on measuring latitude and longitude, is entirely an affair of angles, no possible advance could be made in that science until trigonometry had once more been discovered by the people of Europe. The Greeks had laid the foundations for this science a thousand years before, but after the death of Ptolemy (the famous geographer of Alexandria) trigonometry had been forgotten or discarded as a superfluous luxury—something a little too clever to be quite safe. But the people of India, and after them the Arabs of northern Africa and Spain, had no such scruples and they had nobly carried on where the Greeks had left off. The word 'Zenith' (the astronomical

MAPS 71

name for the point in the visible heavens immediately above an observer) and 'Nadir' (the point in the invisible heavens immediately under the observer), both of which are pure Arabic, bear witness to the fact that when trigonometry was once more admitted to the curriculum of the European schools (which happened some time during the thirteenth century) it was a Mohammedan and not a Christian branch of learning. But during the next three hundred years the Europeans made up for lost time. For although they were once more able to work with angles and triangles, they still found themselves faced by the problem of discovering some definitely fixed point away from the earth to act as a substitute for their church-tower.

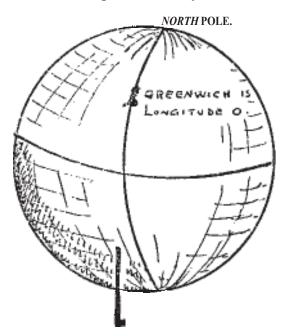
The most reliable candidate for this sublime honour was the North Star. The North Star was so far away from us that it never seemed to change its position, and besides, it was so easy to locate that even the most stupid fisherman could find it once he had lost sight of land. All he had to do was to draw a straight line through the two stars that were farthest to the right in the Plough and he couldn't miss it. And, of course, there was always the sun, but its course had never been scientifically mapped out and only the most intelligent mariners could avail themselves of its assistance.

As long as people were forced to believe that the earth was flat, all calculations were bound to be hopelessly at odds with the true state of affairs. Early during the sixteenth century there came an end to these makeshift methods. The 'disc' theory was discarded for the 'sphere' theory and the geographers at last came into their own.

The first thing they did was to cut the earth into two equal halves, which were divided by a plane running at right angles with the line connecting the North and the South Poles. The dividing line was called the equator. The equator therefore was everywhere equally far removed from both the North and the South Pole. Next the distance between the Poles and the equator was divided into ninety equal parts. Next ninety parallel lines (circles, of course, for remember the earth was round at last) were drawn between the Poles and the equator, each one about

sixty-nine miles away from the next, since sixty-nine miles represented one-ninetieth of the supposed distance between the Pole and the equator.

Geographers gave these circles numbers, beginning from the equator and going up (or down) to the Poles. The equator itself became o° and the Poles 90°. Those lines were called degrees of latitude (the elongated base of the capital L in my sketch will



make you remember that latitude runs horizontally) and a little <sup>0</sup> placed at the right of the number was used as a convenient symbol for the word <sup>c</sup> degree/ which was too long to be used in mathematical calculations.

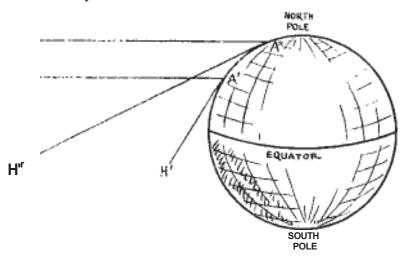
All this meant an enormous step forward. But even so, the business of going to sea remained a very dangerous experience. A dozen generations of mathematicians and sailors had to devote themselves to compiling data about the sun, giving its exact position for every day of every year and every clime, before the average skipper was able to solve the latitude problem, and this is how it was done.

Experience teaches us that as we approach the North Pole the angle between the lines drawn from the point at which we stand

MAPS 73

to the sun and to the horizon below the sun will gradually grow smaller. Thus in my figure the angle SA" H" is clearly less than the angle SA' H'. This angle is therefore becoming smaller as the latitude grows higher. By using this fact the mathematicians were able to draw up tables giving the latitude of any place when its sun-horizon angle at mid-day has been measured.

Then at last any reasonably intelligent sailor, provided he could read and write, was able to determine within a couple of miles how far away he was from the North Pole and from the



equator, or in technical terms, in what N. lat. (degree of latitude north of the equator) or S. lat. he might find himself. It was not quite so easy once he had crossed the equator, for then he was no longer able to fall back upon the Pole Star, which is not visible on the southern hemisphere. But that problem too was eventually solved by science, and after the end of the sixteenth century latitude ceased to be a matter of concern to those who went down to the sea in ships.

There remained, however, the difficulty of determining one's longitude (the word makes it easy for you to remember that the longitudinal degrees run in a vertical direction), and it took two whole centuries more before that puzzle had been successfully solved. In trying to establish the different latitudes the mathematicians had been able to start out with two fixed points—the North Pole and the South Pole. "Has," so they could

say, "stands my church-tower, the North Pole (or the South Pole) and it will remain there until the end of time."

But there was no East Pole and no West Pole either, because the axis of the earth did not happen to run that way. Of course one could draw an endless number of meridians, circles going round the earth and crossing both Poles. But which one of these millions of meridians was the one to choose as \* the Meridian' that was to divide the world into halves, so that thereafter the sailor could say, "lama hundred miles east or west of 'the Meridian' "? The old notion of Jerusalem as the centre of the earth was still strong enough to make many people demand that the meridian running through Jerusalem be recognized as long. o°, or our vertical equator. But national pride prevented this plan. Every country wanted long. o° to run through its own capital, and even to-day, when we are supposed to be a little more liberal-minded in this respect, there still are German, French, and American maps which show long. o° running through Berlin, Paris, and Washington. And in the end, as England was the country which happened to do most for the advancement of nautical knowledge during the seventeenth century (when the problem of longitude was finally solved), and as all nautical affairs were then under the supervision of the Royal Observatory, built at Greenwich, near London, in 1675, the meridian of Greenwich was finally adopted as the particular meridian which was to divide the world into longitudinal halves.

Then at last the sailor had his longitudinal church-tower, but he was still faced with another difficulty. How was he to discover how many miles he was either east or west of that Greenwich meridian once he was out on the high seas?

In the eighteenth century much progress was made towards solving his hardest problems. A long step forward was made when the sextant was invented. Three men, two Britons and one American, share the credit for this invention; they were John Hadley, Sir Isaac Newton, and Thomas Godfrey of Philadelphia. It has often happened in the history of inventions that the same idea has struck several people almost at the same moment.

The sextant is a complicated instrument (a sort of miniature

MAPS 75

nautical observatory which one can carry under one's arm) which allows the sailor to measure all sorts of angular distances. It was direct heir to the clumsy medieval astrolabe and cross-staff and the quadrant of the sixteenth century.

A group of merchants and naval officers petitioned Parliament in 1714 to take steps to encourage the invention of some method of determining the longitude of ships at sea. A committee was set up, known as the Board of Longitude, and its most distinguished member, Sir Isaac Newton, pointed out that if a ship could carry a clock which kept exact time, she would be able to find her longitude. But variations of climate and differences in the gravitational 'pull' of the earth had so far prevented the manufacture of such a clock. The British Government offered a prize of &20,000 to anyone who could overcome these difficulties, and it was gained by a Yorkshireman who had begun life as a carpenter. His name was John Harrison. He made a clock with a pendulum like a gridiron of alternate brass and steel bars, so that the metals, expanding and contracting with heat or cold, should counteract each other and keep the clock accurate. His invention was tried out on board H.M.S. Centurion in 1735. The ship was able to reckon her course with absolute correctness, while her navigating officer, dispensing with Harrison's chronometer, was ninety miles 'out' in his calculations.

And to-day, no matter where a ship happens to be, provided she carries a chronometer, she will, thanks to Harrison, always know what time it is in Greenwich. And since the sun revolves round the earth in twenty-four hours (it is the other way round, but I am using the expression for the sake of convenience) and passes through fifteen degrees of longitude in one hour, all we need to do in order to determine how far we have travelled east or west of the Meridian is first to determine what time it is on the spot where we ourselves happen to be and then compare our local time with Greenwich time and note the difference.

For example, if we find (after careful calculations which every ship's officer can make) that it is twelve o'clock where we are, but two o'clock by our chronometer (which gives us the exact Greenwich time), then we know that since the sun travels

through fifteen degrees in one hour (which means four minutes for every single degree) and since there is a difference of two hours between our time and that of Greenwich, that we must have travelled exacty  $2^{\circ}$  x  $15^{\circ} = 30^{\circ}$ . And we write down in the log-book (so called because it was originally used to record the ship's rate of progress by means of a log of wood attached to a knotted cord and dropped into the water) that on such and such a day at noon our ship found itself at long.  $30^{\circ}$  west.

To-day that startling invention of the year 1735 has lost a great deal of its importance. Every day at noon the Greenwich Observatory broadcasts the correct time all over the world. Chronometers are rapidly becoming superfluous luxuries. Indeed, if we are to believe our navigators, wireless telegraphy will eventually do away with all our complicated tables and our diligent calculations and computations. Then that lengthy chapter of finding one's way across those uncharted seas, where one wave looked so hopelessly much like the next that even the best of sailors could lose himself in less time than it takes to write down this sentence —then that marvellous chapter of courage and endurance and high intelligence will also have come to an end. The imposing man with the sextant will disappear from the bridge. He will sit in his cabin with a telephone clasped to his ear and he will ask: "Hallo, Plymouth! or Hallo, Nantucket! or Hallo, Cherbourg! Where am I? " And Plymouth, or Nantucket, or Cherbourg will tell him. And that will be that.

But these twenty centuries of effort to make man's progress across the face of the earth safe and pleasant and profitable will not have been in vain. For they represented one of the first successful experiments in international co-operation. Chinese, Arabs, Indians, Phoenicians, Greeks, Englishmen, Frenchmen, Dutchmen, Spaniards, Portuguese, Italians, Norwegians, Swedes, Danes, Germans, one and all did their share to help the good work along (whether unconsciously or intentionally does not matter).

That particular chapter in the history of co-operation has now been closed. But there remain enough others to **keep** us busy for quite a long time.

## Chapter V

#### THE SEASONS, AND HOW THEY HAPPEN

O U R word 'season' is of Latin origin, and it comes from the verb *severe*\ which means \* to sow/ 'Season' should therefore be used only to indicate the spring—the 'sowing time.' But very early in the Middle Ages 'season' lost that exclusive connotation. Three other seasons were added to divide the year into four equal parts: The winter, or wet season; the autumn, the period of increase, and the summer, which was the old Sanskrit name for the entire year.

Aside from their practical and their romantic interest to the human race, the four seasons have a most prosaic astronomical background, for they are the direct result of the earth's behaviour on its yearly peregrination around the sun, as I shall tell you as briefly and as dully as the subject allows.

The earth turns upon its own axis in twenty-four hours. The earth revolves round the sun in about  $365^{1}/_{4}$  days. To get rid of that \ day and keep the calendar more or less pure (no, it is not correct, but it is extremely doubtful whether the nations just now would find time in which to agree upon a decent revision) we have a year of 366 days, or leap-year, every four years except in the years which end with two zeros, such as 900, 1100, 1300, or 1900. But the years which can be divided by 400 are an exception to this exception. The last exception was Anno Domini 1600. The next one will be the year of grace 2000.

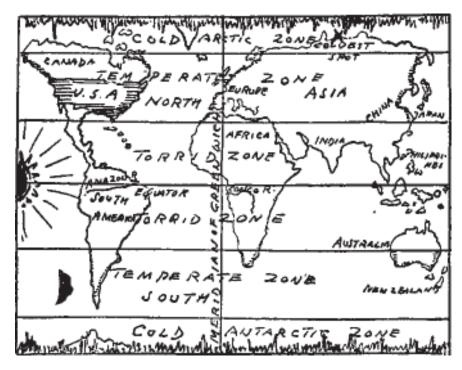
The earth does not describe a perfect circle on its way round the sun, but an ellipse. It is not much of an ellipse, but enough to make the study of the earth on its course through space a great deal more complicated than if we had to deal with a perfect circle.

The axis of the earth does not stand at right angles to the plane

which we could draw through the sun and our own planet, but at an angle of 66½°.

But on its course round the sun the axis of the earth always remains at the same angle, which is directly responsible for the deviations and the intensity of the different seasons in different parts of the world.

On March 21 the position of the earth in relation to the sun



THE ZONES

is such that the light of the sun illuminates exactly one-half of the surface of our planet. As a result, on that particular day, day and night are of equal length in every part of the world. Three months later, when the earth has finished one-fourth of her voyage round the sun, the North Pole is turned towards the sun and the South Pole is turned away from the sun. As a result, the North Pole is celebrating its yearly day of six months while the South Pole is enjoying its yearly night of six months; and the northern hemisphere is partaking of the long, shining

days of the summer while the southern hemisphere is spending the long winter evenings reading a good book by the fireside. Remember that when we go skating at Christmas the people in Australia and the Argentine are dying of sun-stroke, and while we suffer from our annual heat-wave it is time for them to light their furnace fires.

The next day of seasonal importance is September 23, because then once more the days and nights are of equal length all over the world. Then we reach December 21, when the South Pole has turned its face towards the sun and the North Pole has turned its back upon our source of heat. Then the northern hemisphere is cold and the southern hemisphere is warm.

But the peculiar slant of the axis of the earth, together with the earth's rotation, is not alone responsible for the change in seasons. That 66<sup>°</sup> angle also gives us our five zones. On both sides of the equator we have the tropical zone, where the rays of the sun hit the surface of the earth either vertically or almost vertically. The northern and southern temperate zones are those regions between the tropics and the polar regions where the sun's rays hit the earth a little less vertically and therefore have to warm a greater surface of soil or water than they do in the tropics. Until finally the two polar regions receive the rays of the sun at such an angle that even in summer each sixty-nine miles of sunlight is called upon to heat almost double that amount of land.

It is not easy to make these things clear on paper. There are great planetariums where you can see all this, and understand it too, in much less time than you need to read this. But these are few in number. Perhaps one of your friends may have an orrery, which is a small working model of the planetary system; if not, you may try your luck with oranges or apples and a candle and a litde black ink to mark off the zones. A couple of matches will do for the North Pole and South Pole. And don't indulge in comparisons when a fly descends upon your little home-made planet. Don't say to yourself, "Suppose—just suppose—that we too should be only some sort of fly, crawling aimlessly across the surface of a gigantic orange, a gigantic orange

illuminated by a gigantic candle—both of them litde playthings in the hands of some colossus who wanted an afternoon's entertainment!"

Imagination is a good thing.
But not in the realm of astronomy.

## Chapter VI

CONCERNING THE LITTLE SPOTS OF DRY LAND ON THIS PLANET, AND WHY SOME OF THEM ARE CALLED CONTINENTS AND OTHERS ARE NOT


ALL of us, without exception, live on islands. But some of these islands on our planet are so much larger than the others that we have decided to let them belong to a class of their own and have called them 'continents.' A continent, therefore, is an island which 'contains' or 'holds together \* more territory than just an ordinary island like England or Madagascar or Manhattan.

But there are no hard and fast rules. America and Asia and Africa, being the biggest continuous pieces of land, are continents by right of their enormous size. Europe, which to the astronomers of the planet Mars undoubtedly looks like a peninsula of Asia (a little larger, perhaps, than India, but not very much), has always insisted on being a continent by itself. The Australians would undoubtedly be annoyed if anyone dared to suggest that their island was not really big enough and had not enough inhabitants to be ranked among the continents. The Greenlanders, on the other hand, seem quite contented to remain plain, ordinary Eskimos, although the country of their birth is half as large again as the combined area of New Guinea and Borneo, the two biggest islands on our planet; while the penguins of the South Pole, if they were not such humble and amiable creatures, might easily claim to be living on a continent, for the Antarctic region is larger than the land between the Arctic Sea and the Mediterranean.

I don't know how all this confusion arose. But the science of geography passed through many centuries of absolute neglect. During that period, erroneous notions attached themselves to

the body of our geographical information as barnacles attach themselves to the keel of a ship that lies neglected in port. In the course of time (and the dark ages of our ignorance lasted about 1400 years) some of those masses of barnacles assumed such gigantic proportions that they were finally mistaken for parts of the ship.

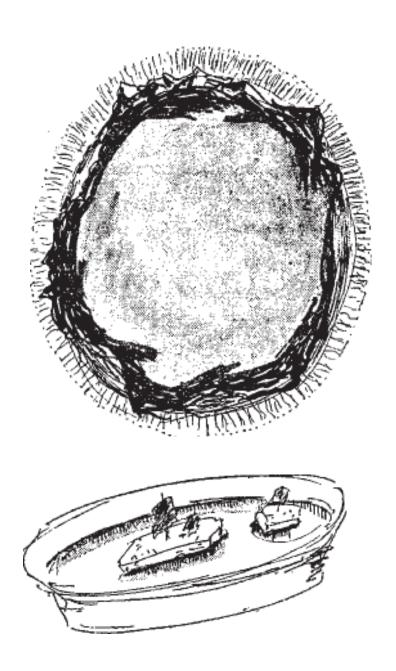
But rather than add to the confusion, I will stick to the generally



ROCKALL—THE TOP OF A SUBMERGED CONTINENT IN THE NORTH ATLANTIC

accepted divisions and I will say that there are five continents: Asia, America, Africa, Europe, and Australia, and that Asia is four and a half times as large as Europe, America four times as large, Africa three times, while Australia is a few hundred thousand square miles smaller. Asia and America and Africa therefore ought to be placed before Europe in a handbook on geography; but if we do not merely pay attention to size but also consider the *role* any given part of the world has played in the historical development of the entire planet, we must begin with Europe.

Let us first look at the map. As a matter of fact, let us look at our maps oftener than we look at the printed page. For you might



ARE OUR PROUD CONTINENTS PERHAPS ISLANDS OF SOME LIGHTER MATERIAL WHICH FLOAT UPON THE HEAVIER SUBSTANCE OF THE EARTH'S INTERIOR AS PIECES OF CORK WILL FLOAT ON WATER IN A BASIN?

as well attempt to learn music without an instrument, or swimming without water, as to try to learn geography without a map. And as soon as you look at a map, or better still, if you can get hold of a globe, you will notice that the European peninsula, bounded by the Arctic Ocean and the Adantic Ocean and the Mediterranean Sea, is situated right in the heart of that part of the world which contains the greatest amount of land. Just as poor, neglected Australia happens to be situated in the centre of that other half of our planet which contains the greatest percentage of water. That was advantage number one which Europe enjoyed; but there were others. Asia might be about five times as large as Europe but while one-quarter of all its land is too hot for comfort, another quarter is situated in such close proximity to the North Pole that no one but a reindeer or a polar bear would choose it as a permanent place of residence.

There again Europe scored, for it enjoyed certain advantages which none of the other continents did. The toe of Italy, the southernmost point, although fairly warm, is still some 2600 miles removed from the equator. Northern Sweden and Norway run quite a distance beyond the Polar circle, but it happens that the Gulf Stream visits their shores and keeps them warm, while Labrador, in an equal latitude, is a frozen wilderness.

Furthermore, Europe has a greater proportion of peninsulas and of gulfs, bays, and inlets than any other continent. Just think of the coastlines of Spain, Italy, Greece, Denmark, Scandinavia, think of the Baltic, the North Sea, the Mediterranean, the Aegean Sea, the Sea of Marmora, the Bay of Biscay, the Black Sea, and compare them with Africa or with South America, which have the lowest indented sea-boards. The result of such a large extent of water touching almost every part of the mainland is a very moderate climate. That means that the winters are not too cold and the summers are not too hot. Life is neither too easy nor too difficult, so that man becomes neither a loafer (as he does in Africa) nor a beast of burden (as he does in Asia) but is able to mix work and leisure in a more agreeable and useful proportion than anywhere else.

But it was not only the climate that helped Europeans to make

85

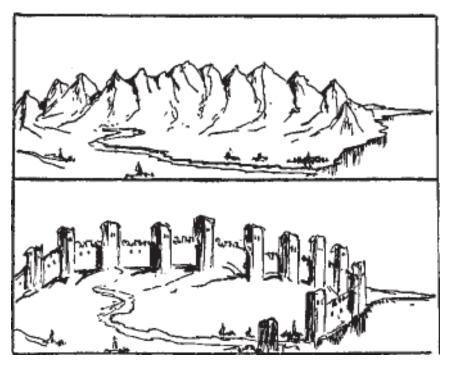
themselves masters of the greater part of our planet. Their geological background was another point in their favour. This, of course, was a mere accident for which they deserve no personal credit. But just the same, they plucked the fruit of all those colossal volcanic eruptions and those gigantic glacial invasions and those catastrophic floods which had made their continent what it was, which had placed their mountains where they could most easily be turned into national frontiers, and which made their rivers flow in such a way that practically every part of the interior enjoyed direct communication with the sea, a most important point for the development of trade and commerce before the invention of the railway and the motor car.

The Pyrenees cut the Iberian peninsula off from the rest of Europe and became the natural frontier of Spain and Portugal. The Alps performed a similar service for Italy. The great plain of western France lay hidden behind the Cevennes, the Jura, and the Vosges mountains. The Carpathians acted as a bulwark which separated Hungary from the vast plains of Russia. The Austrian Empire, which played such an important part in the history of the last eight hundred years, consisted, roughly speaking, of a circular plain, surrounded by difficult mountain-ranges which protected it against its neighbours. Without these barriers Austria would never have existed so long as it did. Germany too was no mere political accident. It consisted of a large square of territory which sloped gently from the Alps and the mountains of Bohemia towards the Baltic Sea. And then there were islands, like England and those of the old Greek Aegean Sea, and swamps like Holland and Venice, all of them natural fortresses which Providence itself seemed to have placed there for the development of independent political units.

Even Russia, which we so often hear described as the result of que man's terrific desire for power (Peter the Great of the House of Romanov), was really much more the product of certain natural and inevitable causes than we are sometimes willing to believe. The great Russian plain, situated between the Arctic Ocean, the Caspian Sea, the Black Sea, and the Baltic, and between the Ural Mountains and the Carpathians, was ideally situated for

the foundation of a highly centralized empire. The ease with which the United Soviet Republics went on ruling after the downfall of the Romanov dynasty seems to be conclusive proof of this.

But the rivers, too, in Europe, as I have already remarked, ran in such a way that they could play a most important and practical part in the economic development of that continent. Draw a line



MOUNTAINS AND SEAS MAKE EXCELLENT NATURAL BOUNDARIES

from Madrid to Moscow, and you will notice that all the rivers, except the Danube, run either north or south, giving every part of the interior direct access to the sea. Since civilization has always been a product of water rather than land, this fortunate arrangement was of tremendous help in making Europe the richest and therefore the dominant centre of our planet until the disastrous and suicidal war of 1914-18 made her lose that enviable position. But let the maps bear me out.

Compare Europe with North America. On the latter continent two high mountain-ranges run almost parallel with the sea; and the entire middle part, the great central plain of the Middle West,

has but one direct outlet to the sea, the Mississippi River and its tributaries, which run into the Gulf of Mexico, a sort of inland sea far removed from both the Atlantic and the Pacific Oceans. Or compare Europe with Asia, where a wrinkling process of the earth's surface and the irregular slopes of all the mountain-ranges make the rivers run in any old direction, while the most important of those waterways, traversing the vast Siberian steppes, lose themselves in the Arctic Ocean and arc of no earthly use to any one except a few local fishermen. Or with Australia, which has next to no navigable rivers. Or with Africa, a vast central plateau which forces the rivers to break through the high fringe of mountains near the coast and prevents sea traffic from using the natural waterways to reach the interior. Then you will begin to understand why Europe, with its convenient mountain-ranges and its even more convenient river systems, with four times as much coast-line as it would have if it were rounded off as neatly as Africa or Australia, with its moderate climate and its convenient situation right in the heart of the land masses of this earth, was predestined to play the part of the leading continent.

But those natural advantages alone would not have been enough to allow this tiny corner of the world to lord it over all its neighbours. The ingenuity of the inhabitants had to lend a hand. Their mathematics and their astronomy and trigonometry taught them how to sail the Seven Seas with a reasonable assurance of being able to return whence they had come. Their interest in chemistry provided them with an internal combustion machine (that queer motor called a 'gun') by means of which they could kill other human beings and animals faster and more accurately than any other nation or tribe had ever been able to do. Their pursuit of medicine taught them how to make themselves comparatively immune against a variety of diseases which hitherto had kept whole regions of the earth in a state of chronic depopulation. And finally the comparative poverty of great tracts of their own soil (poor when compared to the plains of the Ganges or the mountain-ranges of Java) and the everlasting necessity of living rather 'carefully' had gradually developed such deep-seated habits of thrift and greed that Europeans would go to any extreme in

order to acquire the wealth without which their neighbours regarded and scorned them as regrettable failures.

As soon as the introduction of that mysterious instrument known as the compass had made them independent of the church-tower and the familiar coast-line and allowed them to roam at will, and as soon as the rudder of the ship had been moved from the side to the stern (an improvement which seems to have occurred during the first half of the fourteenth century) the people of Europe were able to leave their little inland seas, the Mediterranean and the North Sea and the Baltic, and to make the gigantic Atlantic the highroad for their further exploits of a commercial and military character. Then at last they were able to make the fullest possible use of the fortunate incident which had placed their continent right in the heart of the greatest amount of land on our planet.

They maintained this advantage for more than five hundred years. The steamer succeeded the sailing vessel, but since trade has always been a matter of cheap modes of communication, Europe was able to continue at the head of the procession. And those military authors have been right who maintained that the nation with the biggest navy was also the nation that could dictate its will to the rest of the world. In obedience to this law, the Norsemen had been succeeded by Venice and Genoa, and Venice and Genoa had been succeeded by Portugal, and Portugal as a world-power had been succeeded by Spain, and Spain by Holland, and Holland by England, because each country in turn had had the largest number of battleships. To-day, however, the sea is rapidly losing its former importance. The ocean as a highroad for commerce is being succeeded by the air.

The son of a Genoese wool-merchant changed the course of history by discovering the unlimited possibilities of the ocean.

The owners of a simple bicycle repair shop in the outskirts of Dayton, Ohio, did the same for the air. As a result, the children of a thousand years hence may never have heard of Christopher Columbus, but they will be familiar with the names of Wilbur and Orville Wright,

## Chapter VII

# OF THE DISCOVERY OF EUROPE, AND THE SORT OF PEOPLE WHO LIVE IN THAT CONTINENT

1 HERE are twice as many people in Europe as there are in North and South America together. There are more people within the confines of that small continent than in America, Africa, and Australia together. Only Asia has a greater number of inhabitants than Europe, 950,000,000 against Europe's 550,000,000. These figures are more or less accurate, for they were gathered by the International Statistical Institution connected with the League of Nations, a gathering of learned men who are able to consider such matters with a cool and detached eye and who are under no obligation to doctor the returns to please the local pride of any particular country.

According to that same erudite body, the average net increase in population on this planet is 30,000,000 per year. And that is a very serious matter. For at that rate of speed, the population of the world will double itself in about six centuries. And as we still have millions and millions of years to go, I hate to think what conditions will be later on, in the year 19330 or 193300 or 1933000. "Standing room only " on the underground is bad enough. "Standing room only " on our planet would be absolutely unbearable.

And yet that is the prospect before us unless we are willing to face facts and take certain measures before it is too late.

All that, however, belongs rather to a handbook on political economy. The question that faces us here is the following: Where did these early setders of the European continent, who were to play such a great *role* in history, come from, and were they the first to arrive upon the scene? The answer, I regret to say, must be exceedingly vague. Those people probably came from Asia

and they probably entered Europe through the gap between the Ural Mountains and the Caspian Sea, and they probably found that earlier races of immigrants and older forms of civilization had preceded them. But until the anthropologists shall have gathered many more data than are now at their disposal, the story of those pre-prehistoric invaders is still too vague to be incorporated in a popular handbook of geography and we must stick to the later arrivals.

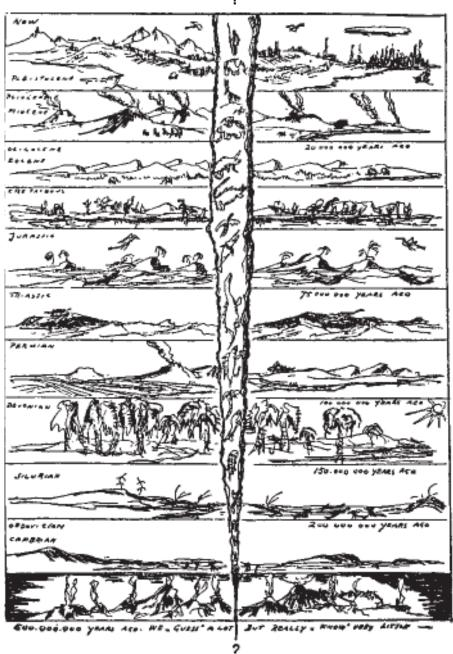
Why did they come? For the same reason that made over a hundred million people move from the Old to the New World during the last hundred years because they were hungry and the lands toward the west offered them a better chance of survival.

These immigrants scrambled all over Europe, as the immigrants of a later day were to scatter all over the great American plains. And in the mad rush for land and for lakes (in those early days a lake was even more valuable than a piece of land) all traces of 'pure racial stock' were speedily lost. Here and there along the more inaccessible parts of the Adantic sea-shore, or in the hidden depths of some obscure mountain valley, a few of the weaker tribes continued to vegetate, proud of their purity of race, but having little else to console them for the loss of touch with the outside world. And therefore when we speak of \* race 'to-day we have given up all idea of absolute ethnological purity.

We use the expression for the sake of convenience to describe certain large groups of people who happen to speak the same language (more or less); who have a common historical origin (more or less); and who during the last two thousand years of written history have developed certain traits of character and certain modes of thought and social behaviour which have made them conscious of belonging to what, for lack of a better word, we continue to call a racial group.

According to this notion of race (the x of the algebraic equation, invented solely for the sake of cutting through a thousand difficulties) there are three great racial groups in the Europe of to-day and half a dozen smaller ones.

There are, first of all, the Germanic races, which include the



FROM ANIMAL TO MAN

English, the Swedes, the Norwegians, the Danes, the Dutch, the Flemish, and part of the Swiss. Then the Latin race, including the French, Italians, Spaniards, Portuguese, and Rumanians. Finally the Slavonic races, consisting mainly of the Russians and the Poles, the Czechs, the Serbians, and the Bulgarians. Together they account for about 93 per cent of the total population.

The rest are a couple of million Magyars or Hungarians, a slightly smaller number of Finns, about a million people of Turkish descent (in the little remnant of the old Turkish Empire around Constantinople) and some three million Jews. Then there are the Greeks, who have been so hopelessly mixed with other 'races' that we can only guess at their origin but who arc more closely akin to the Germanic group than to any other. Then the Albanians, also probably of Germanic origin, who now seem a thousand years behind the times, but who had been comfortably setded on their present-day farms five or six centuries ere the first of the Romans and Greeks made their appearance on European territory. And finally the Celts of Ireland, Scodand, Wales, and Brittany, and the Letts and Lithuanians of the Baltic Sea, and the Gypsies, of indefinite number and hazy origin, who are chiefly interesting as an historical warning of what will happen to those who come too late and who arrive just when the last piece of empty land has been occupied by some one else.

So much for the people who populated both mountains and plains of the old continent. Now we must see what they made of their geographical background and what that background in turn made of them. For out of that struggle grew our modern world. Without it, we would still be like the beasts of the fields.

#### Interlude

# JUST A MOMENT, BEFORE WE GO FURTHER, WHILE I TELL YOU HOW TO USE THIS BOOK

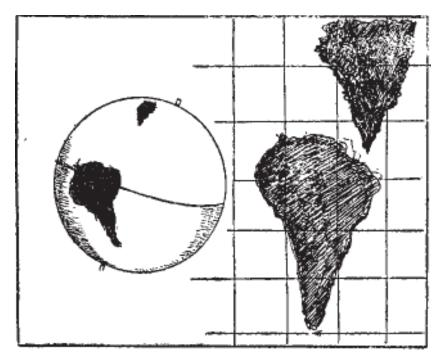
1 HIS book should be read with an adas. There are a large number of excellent adases and almost any one will do. For adases are like dictionaries. Even a bad one is better than none at all.

As you will soon discover, there are quite a number of maps in this volume, but these are not meant as a substitute for a regular atlas. I drew them merely to show you the many ways of approach to a subject under discussion and (if I must tell you the truth) to get you personally interested in drawing maps according to your own notion of geographical right and wrong. You see, flat maps, however ingeniously conceived, must be somewhat out of gear. The only approximately correct maps are those pasted on globes, but even our globes are not entirely above suspicion, for they should really be spheroids. We make them spheres merely for the sake of convenience. The earth, of course, is slightly flattened near the poles, but it would take a gigantic globe to show the difference, and so we need not worry about that minor irregularity. Get yourself a globe (I wrote this book with the help of a ten-cent-store globe which was really a pencil-sharpener) and use it to your heart's content, but remember that it is an- 'approximation ' and not an ' established fact.' The ' established facts' will only enter into your life if you should try to qualify for a master-mariner's certificate. But in that case, you would have to spend many years mastering an exceedingly difficult branch of science; and this book was not written for specialists but for the average reader who wants to get some general ideas about the planet upon which he happens to live.

Now let me tell you one thing. The best and most convenient

way to learn geography is to revaluate everything into pictures. Don't copy me or anybody else. Look at my pictures if you care to do so, but regard them merely as a sort of geographical appetizer, as polite suggestions for the meal you intend to prepare for yourself by and by,

I have tried to give you quite a number of samples according to the geographical notions of the author himself. I have drawn



COMPARE THE PROPORTIONS OF GREENLAND AND SOUTH AMERICA ON A GLOBE AND ON A FLAT MAP AND NOTICE WHAT A DIFFERENCE THAT MAKES!

you two-dimensional maps and three-dimensional maps. It will take you some time to get accustomed to these three-dimensional contraptions, but, once you see them, you will no longer like the two-dimensional variety. I have given you maps as seen from mountain tops and according to the different angles from which you are able to contemplate a landscape. And I have given you maps as seen from aeroplanes and zeppelins. I have given you a few maps which are merely pretty and ornamental and others which resemble geometrical patterns. Take your choice, and then

draw your own maps according to your own notions of how the thing should be done.

Draw maps. . . . Get yourself a small globe or a large globe and an atlas. Buy yourself a pencil and a pad of paper, and then draw your own pictures.

For there is only one way in which you can learn geography so that you will never forget it—draw pictures.

### Chapter VIII


# GREECE, THE ROCKY PROMONTORY OF THE EASTERN MEDITERRANEAN WHICH ACTED AS THE CONNECTING LINK BETWEEN THE OLD ASIA AND THE NEW EUROPE

GTREECE is the country that occupies the southernmost part of the much larger Balkan peninsula and the neighbouring islands. This peninsula is bounded on the north by the Danube, on the west by the Adriatic, which separates it from Italy, on the east by the Black Sea, the Sea of Marmora, the Bosporus and the Aegean Sea, which separate it from Asia, and on the south by the Mediterranean, which separates it from Africa.


I have never seen the Balkan peninsula from the air, but it seems to me that from a height it must look like a hand reaching out from Europe to Asia and Africa. Greece is the thumb. Thrace the little finger. Constantinople the nail on the little finger. The other fingers are the mountain-ranges that run from Macedonia and Thessaly to Asia Minor. In some cases only the tops of these mountain-ranges are visible. The lower parts are covered by the waves of the Aegean, but from a great height one would undoubtedly be able to follow them as closely as the fingers of a hand pardy submerged by the water in a wash-bowl.

The skin of this hand is stretched across a skeleton of sturdy mountain-ranges. In the main, these run from north-west to south-east, I might almost say, diagonal-wise. They have Bulgarian, Montenegrin, Serbian, Turkish, Albanian, and Greek names, but there are only a few important enough for you to remember.

These are the Dinaric Alps, stretching from the Alps of Switzerland to the Gulf of Corinth, the wide bay which separates the northern half of Greece from the southern half, the triangle



50,000,000 B.C. AND A.D. 1933



THE OLD CONCEPTION OF THE WORLD WHEN THE EARTH WAS THE CENTRE OF THE UNIVERSE

97

GREECE 97

which the early Greeks mistook for an island (small wonder, since the isthmus of Corinth which connects it with the mainland is only about four miles wide) and which they called the Peloponnesus or the Island of Pelops, who, according to Greek tradition, was the son of Tantalus and a grandson of Zeus, and who at Olympia was honoured as the father of all good sportsmen.


The Venetians who conquered Greece during the Middle Ages were prosaic merchants with no interest in a young man who once upon a time in his career had been served up as a roast at his father's dinner table. They found that a map of the Peloponnesus looked very much like the leaf of a mulberry-tree. And so they called it the Morea, and that is the name you will find on all modern adases.

There are two mountain-ranges in this part of the world which have a separate existence of their own. In the north there are the Balkans which have given their name to the entire peninsula. The Balkans are merely the southern end of a half circle of hills of which the northern part is known as the Carpathians. They are cut off from the rest of the Carpathians by the so-called 'Iron Gate'—the narrow ravine through which the Danube has dug itself a path on its way to the sea; and they act as a barrier which forces the Danube to run straight from east to west and to lose itself finally in the Black Sea instead of the Aegean Sea, towards which that river seems bound when it leaves the plains of Hungary.

Unfortunately, this wall separating the peninsula from Rumania is not as high as the Alps and so does not succeed in protecting the Balkan region from the chilly blasts that come blowing down from the jjreat Russian plain. The northern part of the peninsula therefore is quite familiar with snow and ice, but ere the clouds can reach Greece they are stopped by a second wall, the Rhodope Mountains which, by their very name of the 'rose-covered hills' (the same word as you will find in rhododendron, the rose-tree, and in Rhodes, the 'rose-covered island' of the Aegean), indicate a milder climate.

The Rhodope Mountains reach a height of almost 9000 feet.

The highest top in the Balkans, situated near the famous Shipka pass which the Russian armies forced in September of 1877 with a great deal of discomfort, is only 8000 feet. The Rhodope



GREECE

Mountains therefore play a very important part in deciding the climate of the rest of the peninsula, and for good measure dicre is snow-covered Olympus, nearly 10,000 feet high, which stands sentinel over the plains of Thessaly, where the real Greece begins.

This fertile plain of Thessaly was once upon a time an inland

GREECE 99

sea. But the river Peneus (the Salambria of the modern map) cut itself a road-bod through the famous valley of Tempe, and the vast Thessalian lake emptied itself into the Gulf of Salonika and became dry land. As for Thessaly, the granary of ancient Greece, the Turks neglected it, as they neglected everything, not so much through wickedness- of heart as that hopeless Mohammedan inertia which answers all questions of immediate practical importance with a shrug of the shoulder and a brief "What is the use?" And as soon as the Turks had been driven out, the Greek money-lenders got hold of the peasants and continued where the others had left off. To-day Thessaly is growing tobacco. It has one harbour, Volo, from which the Argonauts set forth on their quest of the Golden Fleece. It also has one industrial town and railway centre, Larissa.

As a matter of curiosity and in order to show how strangely people got intermingled in the olden days, I might mention that this city in the heart of the Greek land of Thessaly has a negro quarter of its own. The Turks, who did not care who got killed fighting their battles for them, had imported several regiments of Sudanese natives from their Egyptian possessions to help them suppress the great Greek uprising of 1821-1829. Larissa was their headquarters during that war and after the war the poor Sudanese were forgotten. They remained stranded and they are still there.

But you will meet with stranger things than that ere we get through. You will hear of Red Indians in northern Africa and Jews in eastern China and horses on an uninhabited island in the Atlantic Ocean. This much for the benefit of the 'pure race' enthusiasts.

From Thessaly we cross the Pindus Mountains into the Epirus. This mountain-range, as high as the Balkans, has always been a barrier between the Epirus and the rest of Greece. Why Aristotle should have identified this part of the world with the original home of the human race will ever remain a mystery, for it is a poverty-stricken country of high hills and wandering herds of cattle, without harbours or decent roads. Of its early population little remained when the Romans on one of their campaigns sold 150,000 Epirotes into slavery. But two parts of the Epirus,

separated from the mainland by narrow stretches of water from the Ionian Sea, are interesting. One is Ithaca, the legendary home of long-suffering Odysseus, and the other is Corfu, the early home of the Phaeacians, whose king, Alcinous, was the father of Nausicaa, one of the loveliest of all women in ancient literature. To-day the island (one of the Ionian islands, occupied first by Venice, later by the French, then by the English until ceded by them to Greece in 1864) is chiefly famous as the place of retreat for the defeated Serbian armies in the year 1916 and as a target for some very loose and useless shooting on the part of the Fascist navy only a few years ago. It may have a great future as a winter resort, but is undoubtedly situated on one of the great European earthquake belts.

The Dinaric Alps have a bad record as earthquake producers, while the neighbouring island of Zante suffered most severely from an earthquake as recently as 1893. But earthquakes have never yet prevented people from going where it was pleasant to be and we can discount the element of danger. We shall meet with a great many volcanoes on our trip around the world and still find their gentle slopes more densely populated than the less energetic parts of the earth's brittle surface. Explain this who may. I proceed from the Epirus further towards the south, and behold, Boeotia!

I mention this region, which lies like a vast, empty soup-plate between the hills of Attica towards the south and Thessaly and the mountains of the Epirus towards the north, most particularly because it is a classical example of that influence of Nature upon Man which I mentioned in the beginning of this book.

To the average Greek of the good classical days, a Boeotian, although he came from the land of Mount Parnassus, the home of the Muses, on the slopes of which the Delphic Oracle had established its shrine, was a clodhopper, a heavy-witted rustic, a clown, an oaf, a lout, a gawk, a thick-skulled duffer, predestined for all the cheap slap-stick humour of the early stage.

And yet, the Boeotians by nature were no less intelligent than the rest of the Greeks. Epaminondas, the strategist, and Plutarch, the biographer, were Boeotians but they had left their native haunts at an early age. Those who remained behind suffered from the poisonous vapours that arose from the swamp-ridden borders of Lake Copais. In plain, modern medical terms, they probably were victims of malaria, a disease which does not tend to make people brilliant-minded.

The French Crusaders, who set up as rulers of Athens during the entire thirteenth century, began to drain these quagmires, and conditions among the Boeotians improved. The Turks, of course, allowed the mosquitoes to breed to their hearts' content and

SPAIN SARDINIA/»xy

AEGEAN

ISLAND

ASIA



THE MEDITERRANEAN

the Boeotians grew worse. Finally under the new kingdom, a French and afterwards an English company let the muddy waters of Lake Copais flow into the Euboic Sea and turned the bottom of this inland sea into fertile pasture-land.

To-day the Boeotian is no more 'Boeotian' dian an Athenian or Brooklyn bootblack and, Heaven knows, they are quick-witted enough to get an extra coin out of a Scotsman or an Armenian. The marshes are gone, the vapours are gone, the malaria mosquitoes are gone. And an entire countryside that had been derided for centuries as Exhibit A of rustic numskullery and ignoble imbecility was restored to normal behaviour by the draining of a few miasmatic swamps.

And then we come to Attica, most interesting of the Greek lands. Nowadays we take the train that goes from Larissa to Athens and that connects with the trunk-lines of Europe. But in the olden days those who wanted to get from Thessaly in the north to Attica in the south had only one route at their disposal, the route of the famous pass of Thermopylae. It was not really a

pass in the modern sense of the word—a narrow gap between two high mountains. It was a narrow track, about 45 feet wide, between the rocks of Mount Oeta and the Gulf of Halae, which was part of the Euboic Sea. It was here that Leonidas and three hundred Spartans sacrificed themselves to the last man to save Europe from Asia, when they tried to halt the advancing hordes of Xerxes in the year 480 B.C.

Here two hundred years later the barbarous Gauls were prevented from invading Greece. Even as late as 1821 and 1822 the pass played an important military part in the war between Turks and Greeks. To-day the pass is no longer visible. The sea has retreated almost three miles from the mainland, and all that remains is a fifth-rate bathing establishment where people afflicted with rheumatism and sciatica try to find relief in those hot springs (\* thermos' is Greek for 'hot/ as you will know from 'thermometer' and 'thermos flask') which gave their name to a battlefield which shall be remembered as long as mankind continues to honour those who die in defending lost causes.

As for Attica, it is a small triangle—a rocky promontory bordered by the blue waters of the Aegean Sea. Between its many hills lie numerous small valleys, all having direct access to the sea and kept fresh and pure by the breezes that come in from the shore. The ancient Athenians declared that their sharpness of wit and clearness of vision were due to the delightful air they breathed. They may have been right. There were no stagnant Boeotian pools to encourage the thrifty malaria mosquito. As a result, the Athenians were healthy and kept healthy. They were the first people to recognize that man is not divided into two equal parts, body and soul, but that body and soul are one, that a healthy body is necessary to encourage a healthy soul, that a healthy soul is an indispensable part of a healthy body.

In that air it was possible to look all the way from the Acropolis to the Pentelican Mountains that dominated the plain of Marathon and provided the city with marble. But it was not only the climate that made the Athenians what they were, and for that matter are to this very day,

There was the sea that gave the people of Attica direct access to every part of the inhabited and uninhabited world. And there was that geological freak of Nature which had dumped a steep but flat-topped miniature mountain, a sort of *mesa* more than 500 feet high, 870 feet long, and 435 feet wide, right in the heart of the plain surrounded by Mt Hymettus (home of the best Athenian honey), by Mt Pentelicus and by that Aegaleus from the slopes of which the unhappy fugitives from Athens watched the annihilation of the Persian fleet in the straits of Salamis a few days after the troops of Xerxes had set their city on fire. This flat-topped, steeply-sloped hill had first of all attracted the immigrants from the north, for there they found what we all need—food and safety.

It is a curious fact that both Athens and Rome (like modern London or Amsterdam), the most important settlements of ancient Europe, were situated not immediately on the sea but several miles away from it. The example of Cnossus, the Cretan centre of the Mediterranean world hundreds of years before either of them had been founded, may have acted as a warning of that dreadful thing that may happen when one is for ever exposed to a surprise attack by pirates. Athens, however, was more conveniently near to the sea than Rome. A short time after he had landed in the Piraeus, then as now the harbour of Athens, the Greek sailor could be with his family. The Roman merchant needed three days for the trip. That was a little too long. He lost the habit of going back to his home city, settled down in the port at the mouth of the Tiber, and Rome gradually lost that intimate touch with the high seas which is of such tremendous benefit to all nations aspiring to world domination.

But gradually these *mesa* people, these inhabitants of the 'top-most city' (for that is what *acro-polis* meant), moved into the plain, built houses round the foot of their hill, surrounded them with walls, finally connected these fortifications and those of the Piraeus and settled down to a glorious life of trade and robbery which ere long made their impregnable fortress the richest metropolis of the entire Mediterranean Sea. Then their Acropolis was given up as a place of abode and became a shrine—a

shrine which lifted its white marble temples proudly against the violet-tinted sky of Attica—a shrine which even to-day, when an explosion in a Turkish powder-magazine has destroyed some of its more important buildings (during the siege of Athens in 1645), remains unique and sublime among those show-places where the genius of man is revealed in its highest forms of perfection.

When Greece regained her liberty in 1829 Athens had dwindled to a mere village of 2000 inhabitants. In 1870 it had a population of 45,000. To-day it has 453,000. If the Greeks had not gambled with fate immediately after the Great War, and had not foolishly thrown away all those immensely valuable possessions they had acquired in Asia Minor, Athens to-day would be the centre of a mighty Aegean power. But all that may still happen in the near future. The mills of the gods grind slowly but they continue day and night. And the city, called after the shrewdest and wisest daughter of Zeus, born out of her father's brain, has shown tremendous power of recuperation.

This brings us to the last and most distant part of the great Greek peninsula and there, alas, our confident and prophetic words of hope are of no further avail. The curse that rested upon Pelops on account of his father's great wickedness has never been lifted from the land upon which that unfortunate prince bestowed his name. Here, hidden from the sea by mighty mountain-ranges, lay the idyllic land of Arcadia, praised by all poets as the home of simple but honest and lovable shepherds and shepherdesses. Poets are apt to wax most enthusiastic about that of which they know least. For the Arcadians were not more honest than the rest of the Greeks. If they did not practise the shabby tricks of their more sophisticated fellow-Hellenes, it was not because they disapproved of them. It was simply because they had never heard of them. It is true they did not steal, but there was nothing worth the taking in a country of dates and goats. They did not lie, but their hamlets were so small that everybody knew everything about everybody anyway. And if they kept away from the refined and decadent luxuries of those

gods worshipped in Elcusis and other Athenian centres of mysteries, they, had a deity of their own, the great god Pan, who easily out-distanced the other Olympians when it came to coarse jokes and the low wit of country yokels.

It is true, then as now, that the Arcadians could fight, but it did them little good, for like most peasants they loathed discipline and could never agree upon who should be their commander-inchief.

Southward of mountainous Arcadia stretched the plain of Laconia, a fertile plain, infinitely more fertile than the valleys of Attica, but sterile as to independence of thought and barren of all ideas that stretched beyond the mere necessities of life. In this plain the most curious city of antiquity was situated. Its name was Sparta, and it stood for everything the northern Greeks held in abhorrence. Athens said "yea" unto life and Sparta said "nay." Athens believed in inspired brilliancy, while Sparta worked towards efficiency and service. Athens proudly preached the divine right of her exceptional individuals. Sparta reduced all men to the dreary monotony of the mediocre. Athens opened its doors wide to foreigners. Sparta kept them out of the country or murdered them. The Adienians were born traders, but no Spartan was allowed to soil his hands with business. If we are to judge by the final success of these two policies, die town of Sparta did not do so well. The spirit of Athens has penetrated the whole world. The spirit of Sparta has gone the way of the city that gave it birth—it has disappeared.

You will find a place called Sparta on the modern maps of Greece. It is a village composed of small farmers and humble keepers of silkworms. It was built in 1839 on the apot where ancient Sparta was supposed to have stood. English enthusiasm provided the money, a German architect drew the plans. But no one wanted to go and live there. To-day, after almost a century of effort, it has 6000 inhabitants. The old curse of Pelops! A curse that makes itself felt even more distinctly in another part of the peninsula—a curse that comes to full fruition in the prehistoric fortress of Mycenae.

The ruins of Mycenae are not far away from Nauplia, the best-

known harbour of the Peloponnesus, situated on the gulf of that name. The town was destroyed five centuries before the birth of Christ. But to us people of the modern world it is of more direct importance than even Athens or Rome. For it was here that long before the beginning of written history civilization for the first time touched the shores of savage Europe.

In order to understand how this came about, look at the three half-submerged ridges of the great Balkan hand that reaches from Europe to Asia. These fingers are composed of islands. Those islands nowadays belong to Greece except for a few in the eastern part of the Aegean which Italy has occupied and continues to occupy for the reason that no other nation wants to go to war on account of a few worthless rocks in a distant sea. For convenience sake we divide those islands into two groups, the Cyclades near the Grecian coast, and the Sporades near the coast of Asia Minor. Those islands, as St Paul knew, are within short sailing distance of each other. And they formed the bridge across which the civilization of Egypt and Babylonia and Assyria moved westward until it reached the shores of Europe. Meanwhile that civilization, under the influence of those early immigrants of Asiatic origin who had settled down on die Aegean islands, had already been very distincely 'Easternized,' and it was in that form that finally it reached Mycenae, which should have become what Athens afterwards became, the centre of the classical Greek world.

Why didn't this happen? We do not know. No more than we know why Marseilles, the logical successor to Athens as the dominating power of the Mediterranean, should have been forced to surrender that honour to a very modern and very upstart village called Rome. The short-lived glory of Mycenae and its abrupt decline will ever remain a mystery.

But, you will object, all that is history and this is supposed to be a book on geography. But in Greece, as in many ancient lands, history and geography have become so interwoven that the two cannot be discussed separately. And from a modern point of view there are only a few geographical items really worth mentioning. The isthmus of Corinth has been pierced by a canal about four miles long but too shallow and too narrow for large vessels. Greece, as a result of a series of wars with Turkey (alone and together with Bulgaria, Serbia, and Montenegro), almost doubled her territory, then lost one-half of all those new acquisitions because in her dreams of grandeur she underestimated the fighting qualities of the Turks. The Greeks to-day, as in ancient times, take readily to the sea, and the blue and white flag of the republic (the ancient Bavarian colours imported by the first king of the country after it had regained its independence in 1829) is to be seen in every part of the Mediterranean. Also occasionally in the Nortli Sea and the Baltic, where such Grecian vessels are famous for their slovenliness and dirt. And for the rest, there are the figs and die olives and currants that are exported to all countries that care for such delicacies.

Will Greece ever return to her ancient glories as so many of her people hope and fervently expect? Perhaps.

But a nation overrun in turn by Macedonians, by Romans, by Goths and Vandals and Slavs, conquered and turned into a colony by Normans, Byzantines, Venetians, and the unspeakable riffraff of the Crusades, then almost completely depopulated and repopulated by Albanians, forced to live under Turkish domination for almost four entire centuries, and used as a base of supply and a battlefield by the forces of the Allies in the Great War—such a nation has suffered certain hardships from which it will find it extremely difficult to recuperate. As long as there is life there is hope. But for Greece it is a slender one.

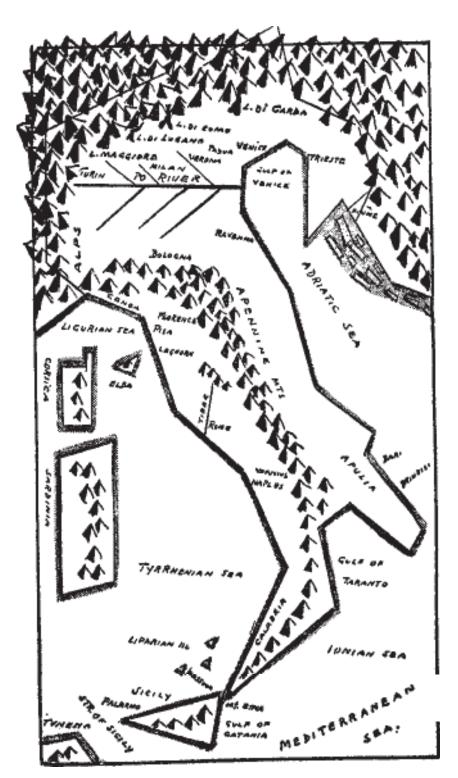
## Chapter IX

## ITALY, WHICH BECAUSE OF HER GEOGRAPHICAL SITUATION COULD PLAY THE PART OF A SEA-POWER OR A LAND-POWER, AS OCCASION DEMANDED

CJEOLOGICALLY speaking, Italy is a ruin—all that is left of a vast mountain complex which formed a square like modern Spain but which withered away (as even die hardest rock will do in die course of a few million years) and finally disappeared beneath the waters of the Mediterranean. Only the easternmost part of that ancient mountain-range is visible to-day, die Apennines, which reach from the valley of the Po to Calabria in the toe of the boot.

Corsica, Elba, and Sardinia are visible remnants of that high prehistoric plateau. Sicily was of course another part of it. Here and there in the Tyrrhenian Sea small islands betray the presence of ancient pinnacles. It must have been a terrific tragedy when all diat land was captured by the sea. But as it happened some 20,000,000 years ago, when the earth suffered from the last of its great volcanic epidemics, there was no one present to tell the tale. And in die end it proved to be of enormous benefit to those who afterwards were to occupy the Apennine peninsula, for it gave them a country enjoying such sublime natural advantages of climate, soil, and geographical position that it seemed predestined to become the dominating power of antiquity and one of the most important factors in the development and dissemination of art and knowledge.

Greece was the hand that reached out to Asia, caught hold of the ancient civilization of the valleys of the Nile and the Euphrates, and re-exported this commodity to the rest of Europe. But all that time the Greeks themselves remained something apart from the continent upon which they bestowed their manifold



ITALY

blessings. Their country might just as well have been an island. The fact that it was a peninsula did not do it any good, for rows and rows of mountains, indeed die whole of the Balkan range, cut it off from the rest of European humanity.

Italy, on the other hand, enjoyed the advantages of being both a sort of island, surrounded on three sides by the sea, and at the same time very distinctly a part of the land-mass of northern Europe. We often overlook that fact and talk of Spain and Greece and Italy as if they more or less resembled each other. Spain and Greece had much in common. The Pyrenees and the Balkan mountain ranges were impassable barriers between north and south. But the great plain of the Po was a salient that reached well up into the heart of Europe. The northernmost cities of Italy enjoy a higher latitude than Geneva or Lyons. Even Milan and Venice are of a higher latitude than Bordeaux and Grenoble, while Florence, which we unconsciously associate with the very heart of Italy, is almost on a line with Marseilles.

And furdiermore, the Alps, although much higher than die Pyrenees and the mountains of the Balkans, had been formed in such a way as to offer comparatively easy access from south to north. The Rhine and the Rhone cleave through the Alps, and the valleys of the little brooks and streams running into the Rhine and Rhone, making an angle of ninety degrees with the mother river, offered convenient short-cuts into the plain o( the Po—as Hannibal, with his elephants, was the first to prove, to the great dismay of die unsuspecting Romans.

Italy therefore was able to play a dual *role*, that of a maritime nation, dominating the Mediterranean, and that of a continental power, conquering and exploiting the rest of Europe.

When the Mediterranean ceased to be a world sea, and die discovery of America had made the Atlantic Ocean all-important for commerce and civilization, Italy lost her former advantages. Without coal and iron she could not hope to compete with the industrial countries of the West. But for almost twelve hundred years, from the founding of Rome in 753 B.C. till the fourth century of our era, Italy dominated and administered every part of Europe south of the Elbe and the Danube.

ITALY III

Unto the wild Germanic tribes from Asia that had invaded Italy in the fifth century and were now quarrelling violendy for the possession of this desirable ' far west,' Italy gave their first conception of law and order and the superior advantages of a semi-civilized life over the uncertainties and filth of a merely nomadic existence. Of course she enriched herself incredibly at the expense of every one else. But while taking a heavy toll of taxes, she delivered certain 'goods' that were to shape the destinies of all those different regions for all times to come. And even to-day, the more than casual observer, visiting Paris or Bucharest, Madrid or Treves, will at once be struck by a certain similarity of look and oudook on the part of the inhabitants. He will be surprised that he can read the signs on the shops, no matter whether they are in French or Spanish or Rumanian or Portuguese. And then he will realize: "I am in an old Roman colony here. All this land once upon a time belonged to Italy. The first houses were built by Italian architects, the first streets were laid out by Italian generals, the first traffic and commercial regulations were written in the tongue of central Italy," and he will begin to appreciate what tremendous natural advantages were enjoyed by this country that was all but an island, yet part of die mainland.

At die same time, the fortunate geological accident which had enabled Italy to conquer the whole of the known world carried with it certain very decided drawbacks. A country born out of volcanic upheavals was for ever threatened with death by the very mother that had given it birth. For Italy is not only the classical land of moonlit ruins, orange trees, mandolin concerts, and picturesque peasants. It is also the classical land of volcanic eruptions.

Every Italian who reaches threescore and ten (it should be easy in a country where laughter and gracious manners seem to come as natural as grouchy grins and boorishness do in other less favoured parts of the world, but, alas! statistics tell a different story) is sure to have been an active participant in at least one major earthquake and a couple of minor ones before he is reverently carried to the family grave in the Campo Santo. The seismograph (most reliable of instruments—I wish all instruments

were as painstakingly true) reported 300 quakes for the period of 1905-1907 alone. The next year, 1908, Messina was completely destroyed. If you want a few vital statistics (and mere figures are often infinitely more eloquent than pages of print) here is the record for the island of Ischia, situated just opposite Capri.

That island alone suffered from earthquakes in 1228,1302,1762, 1796, 1805, 1812, 1827, 1828, 1834, 1841, 1851, 1852, 1863, 1864, 1867,1874, 1875, 1880, 1881,1883, etc., etc.

.As a result of these millions of years of volcanic eruptions, enormous tracts of Italian land got gradually covered with thick layers of tufa or tuff, a soft sort of rock composed of volcanic ash, thrown up by craters when in a state of violent eruption. These layers of tufa are very porous and they have a very decided influence upon the landscape of the entire peninsula. Some of those tufa fields cover areas of not less dian 4000 square miles, and the classical seven hills of Rome were really nothing but heaps of hardened volcanic ash.

But there are other geological developments, also die result of prehistoric upheavals, which make the soil of Italy so treacherous. The Apennines, which run the entire length of the peninsula, dividing it nearly into halves, are for a great part composed of limestone, a softish substance which lies on top of the older and harder rock formations. This limestone is apt to slide. The ancient Italians were so thoroughly familiar with this fact that even in die absence of volcanic upheavals they used to inspect the boundary lines of every large country estate *once* in twenty years to see whether the stone marks, indicating where one man's property ended and another man's began, were still in their correct position. And the modern Italians are made to realize this 'sliding process' of their soil (and in a very cosdy and painful way) every time a railway is pushed out of shape or a road is squashed to pieces or another village is rolled down the embankment of a lovely green mountain.

When you visit Italy you will be surprised at the large number of towns perched on the tops of high hills. The usual explanation is that the original inhabitants fled to those eagles' nests for ITALY 113

safety's sake. That, however, was only a secondary consideration. When they moved to diose uncomfortable pinnacles, so far removed from the main routes of communication, they did so primarily to avoid the dangers of sliding to death. Near the top of the mountains the base rocks of the ancient geological structure usually came to the surface and offered future residents a permanent place of abode. The sides of the hills, covered with soapy limestone, were as dependable as quicksand. Hence those picturesque villages that look so marvellous from a distance and are so incredibly uncomfortable once one is inside.

And this brings us to a consideration of modern Italy. For Italy, unlike Greece, does not merely have its future behind it. It works intelligently and courageously towards a new goal, and if it keeps long hours, it does so to undo the damage of a thousand years of neglect and once more regain its ancient and honourable status among the ranking nations of die earth.

In the year 1870 Italy once more became a united nation, and as soon as the struggle for independence was over and the foreign rulers had been driven back across the Alps (where they belonged) the Italians started upon the gigantic and well-nigh hopeless task of putting dieir long-neglected house in order.

First she turned her attention to the valley of die Po—the larder from which the whole peninsula could be conveniendy fed. The Po is not a very long river as rivers go. As a matter of fact, if you will look at the picture of the comparative length of rivers, you will notice that the Volga is the only European river that is a fit candidate for such honours. The Po, which keeps close to 45 ° N. lat., is only 420 miles long, but its basin area, the territory from which it draws its tributaries and which therefore comes under its direct influence, is 27,000 square miles. That is not as much as several other rivers have, but the Po has some other qualities which make it unique.

It is navigable for nearly five-sixths of its entire length and it is one of the fastest delta-builders of the world. Every year it adds almost three-quarters of a square mile to its delta and pushes it 200 feet further outward. If it continues to do this for another ten centuries, it will have reached the opposite coast of the Istrian

peninsula, and Venice will be situated on a lake, separated from the rest of the Adriatic by a dam seven miles wide.

Part of this vast amount of sediment which the Po carries to the sea has of course sunk to the bottom of the river and has filled it up with a layer of solid substance several feet thick. In order to keep the ever-rising river from flooding die surrounding landscape, the people living along its banks had to build dikes. They began to do diis in Roman times. They are still doing it. As a result, the surface of the Po is much higher dian die plain through which it flows. In several villages the dikes are thirty feet high and the river runs at the same height as the roofs of the houses.

But the Po region is famous for something else. Once upon a time, and not so very long ago geologically speaking, the entire northern plain of Italy was part of the Adriatic Sea. Those lovely Alpine gorges which are now so popular with the summer tourists were narrow bays, like the fjords, die submerged valleys of die modern Norwegian mountains. These valleys were the oudet for the water that descended from the glaciers which then covered the greater part of Europe and of course a great deal more of the Alps than tiley do to-day. Glaciers get thickly covered with stones that roll down on them from the mountain slopes between which they pass on their way downward. Such fringes of rocks are called moraines. When two glaciers meet, two moraines are bound to combine into a moraine double as high as the original ones, which is then called a 'median moraine,' and when the glacier finally melts, it drops diis rocky ballast, which is called the 'terminal moraine.'

These terminal moraines are a sort of geological beaver-dam; they wall off the uppermost part of the valley from the lower. As long as the glacier period lasts, there will be enough water to make the terminal moraines a negligible hindrance for the water on its downward course. But gradually, as the glaciers disappear and there is less and less water, the terminal moraine rises higher than the water and we get a lake.

All the north Italian lakes, the Lago Maggiore, the Lago di Como and the Lago di Garda, are mainly moraine lakes. When man appeared upon the scene and began his works of irrigation, those moraine lakes acted as handy reservoirs. For in the spring, when the snow began to melt, they caught the surplus water which, if it had descended upon the valley in one solid body, would have caused the most destructive inundations. The Lago di Garda can rise twelve feet and the Lago Maggiore as much as fifteen feet and still take care of the extra water. A simple system of locks will then do the rest and tap those lakes according to necessity.

At a very early date the inhabitants of the great Po plain began to make use of this fortunate circumstance. They connected with canals the hundreds of litde streams that feed the Po. They built dams and dikes, and to-day thousands of cubic feet of water pass through these canals every few minutes.

It was an ideal region for the growing of rice. In the year 1468 the first rice plants were introduced by a Pisa merchant and to-day the rice-terraces are a common sight on the central plain of the Po. Other crops, corn and hemp and beet-root, were added, and the vast plain, although it has less rainfall than the rest of the Italian peninsula, is die most fertile region of the entire country.

But not only did it provide man with food. It also looked after his wife's garments. Early during the nindi century, the mulberry tree, which is the basic necessity for the cultivation of the silkworm, made its entrance, brought hither from China by way of Byzantium, the eastern half of the Roman Empire, which survived until 1453 when the Turks took its chief city, Constantinople, and turned it into the capital of their own empire. The mulberry tree found ideal living conditions in Lombardy, the plain of the Po, so called after the Lombards or Long Beards, a Teutonic tribe from the mouth of the Elbe who lived there for a long time. To-day almost half a million people are engaged in the silk industry, and their product ranks much higher than that of China and Japan, the original home of *Bombyx mori* that inconspicuous litde insect who provides us with the most luxurious of our wearing apparel.

No wonder that the whole of the plain is densely populated. The original town builders, however, kept at a safe distance from the river. Their engineering technique had not yet far enough

advanced to provide them with reliable dikes, and furthermore they feared the marshes, which appeared every year after the spring floods. Turin, the old residence of the house of Savoy, which now rules over the whole of Italy, and the connecting point for the passes that lead into France and Switzerland (the pass of the Mont Cenis going to France and the St Bernard pass, famous for its dogs and monastery, giving access to the valley of the Rhone), is the only city of any importance directly situated on the Po. But it is so high that it needed have no fear of drowning. As for the other cities, Milan, the capital of that region, meetingpoint for five important trade-routes (the St Gotthard road, the Simplon, the small St Bernard, the Maloja and the Spligen pass), lies half-way between the river and the Alps. Verona, the end station of the Brenner pass, one of the oldest connexions between Germany and Italy, lies at the foot of the Alps themselves. Cremona, famous as the home of Stradivarius, Guarnerius, and the Amati family, the fiddle-making dynasties, lies near the Po, but Padua and Modena, Ferrara and Bologna (the home of one of the oldest universities of Europe) are all at a safe distance from that main artery upon which they depend for their prosperity.

The same is true of two of the most romantic cities of the ancient world. Venice and Ravenna. Venice, the town in which 157 canals, 28 miles in length, serve the purpose of streets, was originally a place of shelter for those who no longer considered themselves safe on the mainland and who preferred the discomforts of the mud banks thrown up by the Po and several smaller rivers to the dangers that followed in the wake of the barbarian invasions. Once there, these fugitives discovered that they had a mine of wealth in the salt which lay there, so to speak, for the picking. Their salt monopoly started them on the road to riches. straw-covered huts became marble palaces. Their fishing boats assumed the size of warships. For almost three entire centuries they were the leading colonial power of the entire civilized world and lorded it over Pope, Emperor, and Sultan with a most haughty and at the same time a most elegant air. When news of the safe return of Columbus and the discovery (the supposed discovery, of course) of the road to India reached the Rialto, their

ITALY 117

business quarter, there was a panic. All stocks and bonds dropped fifty points. For once the brokers were prophets, for Venice never recovered from this blow. Her well-protected trade-routes became a useless investment. Lisbon and Seville succeeded her as the international store-house towards which all of Europe turned for its spices and other Asiatic and American products. Venice, gorged with gold, became the Paris of the eighteenth century. All die rich young men who cared for a genteel education and some rather less genteel entertainment went to Venice. When the carnival began to last the greater part of the year the end had come. Napoleon conquered the city with a corporal's squad. The canals are still there for you to admire. Another twenty years and the motor-boat will have destroyed them.

The other city, also a product of Po mud, was Ravenna. To-day it is an inland city removed from the Adriatic by six miles of mud. A dull hole, a city that must have driven such famous guests as Dante and Byron to drink and distraction. During the fifth century of our era it was more important than die New York of to-day, for it was the capital of the Roman Empire—it harboured an enormous garrison and was the main naval base of that time, with the largest wharves and timber supplies.

In 404 the Emperor decided that Rome was no longer safe. The barbarians were getting too powerful. And so he moved to the 'city in the sea' where he had a much better chance to protect himself against surprise attacks. Here he and his descendants lived and ruled and loved, as you may see to this very day when you stand speechless before those incredible mosaics of that dark-eyed woman who started life as a dancing girl in the circus of Constantinople and died in an odour of sanctity as Theodora, the beloved wife of the famous Emperor Justinian.

Then the town was conquered by die Goths and turned into the capital of their newly founded empire. Then the lagoons began to fill up. Then Venice and the Pope fought for it. Then for a while it became the home of that pathetic exile, whose services to his native city of Florence had been rewarded by a threat of being burned at the stake. He spent silent hours among those famous pine forests that surrounded the city. Then he descended into his grave. And soon afterwards the famous old imperial residence followed his example.

One more word about northern Italy. The kingdom has no coal but it has an almost unlimited supply of water-power. This water-power was just being harnessed when\*the Great War broke out. The next twenty years will see a tremendous development of this cheap form of electricity. The lack of raw materials will always remain a difficult problem. But with the proverbial industry of the average Italian citizen, his very sober mode of living, and his moderate needs, Italy will be a dangerous rival for other countries which are rich in raw material but poor in manpower.

On the western side, the great plain of the Po is cut off from the Mediterranean by the Ligurian Alps, the connecting link between the Alps proper and the Apennines. The southern slopes of the Ligurian Alps, completely protected against the cold breezes from the north, form part of the famous Riviera, the winter playground of all Europe, or rather of that part of Europe which can afford a lengthy railway trip and fairly expensive hotels. Its chief city is Genoa, the chief port of the modern kingdom and a city of imposing marble palaces, relics of the day when Genoa was the most dangerous rival of Venice for the colonial spoils of the Near East.

Towards the south of Genoa lies another small plain, that of the river Arno. The Arno takes its origin among the mountains about twenty-five miles north-east of Florence. It flows through the heart of that city which during the Middle Ages lay on the highroad that connected Rome, the centre of Christianity, with the rest of Europe, and which was able to use this favoured commercial position so cleverly that ere long it became the most important banking centre of the world. One family especially, that of the Medici, showed such brilliant gifts for that sort of work that diey finally became hereditary rulers of the whole of Tuscany and were able to make their home town the most marvellous artistic centre of the fifteenth and sixteenth centuries.

ITALY 119

From 1865 to 1871 Florence was the capital of the new Italian kingdom. Then it dropped slighdy back in importance, but it still is one of those places that one ought to see to appreciate how beautiful life can be if money and good taste happen to be present in a well-balanced ratio.

Near the mouth of the Arno, which flows through one of the loveliest garden spots to be found anywhere outside the island of Java, are two cities which must be mentioned. One of these is Pisa, which was first a Greek colony, then an important Etruscan city, then a great naval republic, holding sway over Corsica, Sardinia, and the Balearic Isles, then the chief trade rival successively of Genoa and Florence. Its university was one of the most celebrated in medieval Europe. Pisa has a leaning tower which leans because the architects were not very careful in laying their foundations, but which proved very handy when Galileo wanted to study the habits of falling objects. The other city is Livorno, which for some curious reason we call Leghorn, and which is chiefly remembered as the town near which Shelley was drowned in the year 1822.

From Livorno southward the old stage-coach road as well as the modern railway keep close to the seashore. They give the traveller a quick but hazy glimpse of the island of Elba (Napoleon's place of exile until he unexpectedly reappeared in France to rush towards the final doom .of Waterloo), and then enter the plain of the Tiber. This famous river, called the Tevcre in Italian, is a sluggish and tawny current, vaguely reminiscent of the Chicago River but not quite so wide, and of the Spree in Berlin, but infinitely less clear. It takes its origin among those Sabine mountains where the earliest Romans went to steal their wives. In prehistoric times its mouth was only twelve miles west of Rome. Since then it has added two miles to its length, for like the Po, the Tiber is a first-rate mud-carrier. The plain of the Tiber is different from that of the Arno. It is much wider and while the Arno region is healthy and highly fertile, that of the Tiber is barren and a breeder of disease. The very word <sup>c</sup> malaria' was coined here by those medieval pilgrims who were firmly convinced that the mal aria—the 'bad air'—was responsible for those

dreadful attacks of fever which burned up the body while one was still alive. In consequence of this fear, all the houses in this neighbourhood were hermetically sealed as soon as the sun had set. This system of preventative hygiene had one great disadvantage. It kept all the little mosquitoes carefully indoors, but as we only learned about the relationship between malaria and mosquitoes some thirty years ago, we can hardly blame our ancestors for that particular bit of ignorance.

In Roman times this flat territory, the famous Campagna, was decendy drained and fairly well populated. But because it lay open and unprotected along the shores of die Tyrrhenian Sea it was an ideal spot for the pirates who infested the whole of the Mediterranean as soon as the Roman policeman had disappeared. The towns were destroyed, *the* farms deserted, the drainage ditches neglected. Stagnant pools bred malaria mosquitoes and throughout the Middle Ages and even as late as thirty years ago, this entire region from the mouth of the Tiber to the Pontine marshes near Monte Circeo was either avoided or passed through as fast as the unfortunate horse could drag the ratding coach.

Arises the question, Why should the most important city of the ancient world have been founded near a plague-spot? Why indeed? Rome was built where it was built, regardless of an unhealthy climate, scorching summers, chilly winters, and an absence of all decent communications. And yet it grew to be the centre of a world-wide empire, the holy shrine of a world-wide religion. Under such circumstances, don't look for a single explanation. Look for a thousand different and inter-locking explanations. But don't look for them here, for it would take as many as three volumes like the present one to get to the bottom of the secret.

Nor shall I go into details about die city itself. For I am the last person in the world to do justice to the Eternal City of the eastern hemisphere. It may have been due to tiiose rebellious ancestors of mine who from the year 50 before the birth of Christ until 1650 of our own era felt themselves in the most cordial discord with everything that emanated from Rome. I ought to have wept, standing on the Forum, and I could only see the gangsters

I T A L Y 121

and racketeers who, under the name of the generals and party leaders, despoiled all of Europe and a greater part of Africa and Asia in exchange for those roads which seem to have been their eternal excuse for much that was unspeakably cruel. to have felt a sense of trembling awe before the church devoted to St Peter's memory and martyrdom, and I could only deplore the waste of so much money upon a building that had not a single claim to either beauty or charm except that it was bigger than any other edifice constructed for a similar purpose. And I longed for the harmony of Florence and Venice—for the well-balanced proportions of Genoa. I know of course that I am particularly alone in these feelings. Petrarch, Goethe, everybody that ever amounted to something, has wept tears upon catching his or her first glimpse of Bramante's dome. We will let it go at that, but rather than spoil your taste for a city you will some time see yourself, I duly note that Rome since the year 1871 is the capital of the kingdom of Italy and that it harbours a city within a city—the so-called Vatican City—which wis surrendered to the Pope in the year 1930 and now gives the Pontiff that freedom of action which he had not enjoyed since that fateful day in September of 1870 when the troops of the Italian Kingdom entered the city and proclaimed a constitution instead of that absolute sovereignty which had been the form of Roman government until then.

The modern city of Rome has few industries. It has some terrible-looking monuments, a main street which reminds one of Philadelphia, and many people in uniforms. The uniforms are good.

And that brings us to another city, until recently the most populous of the entire peninsula, which is a strange mixture of geography and history and which confronts us once more with that irritating puzzle: "Why didn't this city, enjoying every possible natural advantage, take the predominant place occupied by Rome situated in a dead alley on a mean little river?"

For Naples was right on the sea front at the head of a magnificent bay. It was older than Rome, and the territory around it was originally among the most fertile spots along the western Italian coast. Originally the Greeks, who founded Naples, had done their trading with the dangerous Apennine tribes from the safe distance of the island of Ischia. But Ischia proved too uncertain a proposition. It was for ever trembling with volcanic emotions, and the Greeks had moved to the mainland. The usual and apparently unavoidable quarrels between the colonists (bored because far away from home and badly administered by grasping governors) had caused civil strife, and three or four little settlements had been destroyed when a fresh batch of immigrants had decided to begin from the very beginning and had built themselves a town which they called 'New City' or 'Neapolis,' which eventually became Napoli, or in plain English, Naples.

It was already a prosperous commercial centre when Rome was still a village inhabited by shepherds, and yet those shepherds must have had a veritable genius for administration, for already in the fourth century before our era Naples was an 'ally' of Rome, an agreeable-sounding term, much less harsh than the word' subject' but describing the same sort of relationship. And from that time Naples played an inferior part, was afterwards overrun by whole hordes of barbarians and finally fell into the hands of one of the Spanish branches of the Bourbon family, whose rule became a byword for scandalous mis-management and suppression of every form of independent thought and action.

Nevertheless, such were the town's natural advantages that it became the most overcrowded city of the European continent. How all those people lived nobody knew and nobody cared, until the cholera epidemic of 1884 forced the modern kingdom to clean its house, which it has done with admirable intelligence and severity.

The foreground of this marvellous spot is most appropriately occupied by the ornamental Vesuvius. Vesuvius is the neatest and most systematic of all the known volcanoes in the way it spreads its ashes. It rises up to a height of about 4000 feet and is entirely surrounded by lovely little villages which grow a particularly fiery wine, the famous Lacrima Christi. The ancestors of those villages already existed in Roman days. And why not? Vesuvius was extinct. Since the memory of man, almost a thousand years,

ITALY **123** 

there had not been an eruption. There had been vague rumblings in the bowels of the eardi in the year 63, but that meant nothing in a country like Italy.

The great surprise was sprung sixteen years later. In less than two days Herculaneum and Pompeii and a third smaller city were so deeply buried beneath deep layers of lava and ashes that they completely disappeared from the face of the earth. Thereafter, at least once every hundred years, Vesuvius gave signs of being far from extinct. The new crater, rising 1500 feet above the ruins of the original one, is for ever belching heavy clouds of smoke. And the statistics for die last 300 years—1631, 1712, 1737, 1754, 1779, 1794, 1806, 1831, 1855, 1872, 1906, etc.—show that Naples is by no means sure of not being turned into another Pompeii.

South of Naples we enter the province called Calabria. It suffers from the fact that it is so far away from the centre of the country. It has railway connexions with the north, but die coastal regions suffer from malaria, the central part is composed of granite, and agriculture is practised as it was in the days of the first Roman Republic.

A narrow strait, the strait of Messina, separates Calabria from the island of Sicily. The strait, which is only a little over a mile wide, was famous in antiquity for the presence of two sea-monsters, called Scylla and Charybdis, that caused whirlpools which swallowed up whole ships if they ventured so much as half a yard out of their course. The fear diose whirlpools aroused gives us an adequate idea of the helplessness of such ancient vessels, for a modern motor-boat *putt-putts* quietly right through the heart of these eddies without noticing that there is any commotion in the water.

As for Sicily, its geographic position had made it the natural centre of the ancient world. Furthermore it enjoyed a delightful climate, was densely populated and highly fertile. But like Naples, life here was perhaps a little too good, a litde too easy, a little too comfortable, for the Sicilians during more than two thousand long years submitted peacefully to every form of misgovernment that foreign potentates wished to bestow upon them.

When they were not being plundered or tortured by Phoenicians or Greeks or Carthaginians (they were only about a hundred miles away from the northern coast of Africa) or Vandals or Goths or Arabs or Normans or French or by any of the 120 princes, 82 dukes, 129 marquises, 28 counts and 356 barons who derived their titles from this happy island, they were repairing their houses from the damage done by the local volcano, Mt Etna. The eruption of the year 1908, which completely destroyed the most important city, Messina, is still in everybody's memory. It killed more than 75,000 people.

The island of Malta is really a sort of suburb of Sicily and therefore ought to be mentioned here, although politically speaking it does not form part of Italy. It is a very fertile island and lies midway between Sicily and the coast of Africa. It dominates the trade-route from Europe to Asia by way of the Suez Canal. After the failure of the Crusades, it was presented to the knights of St John who thereupon called themselves the Maltese Order, Knights of Malta. In 1798 Napoleon took the island on his way to drive the English out of India via Egypt and Arabia (a most ingenious plan which however failed). This was an excuse for the English to occupy it two years later and they have been there ever since, much to the chagrin of the Italians but not of the Maltese, who on the whole are better off than they would be under a Government of their own people.

I have paid little attention to the east coast of Italy, but it is not very important. In the first place the Apennines used to reach almost as far as the shore, making large settlements very difficult. As die other side of the Adriatic was practically uninhabitable on account of the steepness of its hills, the development of trade was not encouraged. From Rimini in the north to Brindisi in the south (from where the mail leaves for Africa and India) there are no harbours of any importance.

The heel of the boot is called Apulia. Like Calabria it suffers from the fact that it is so far removed from civilization, and like Calabria its agricultural methods are those practised in the days when Hannibal honoured this region with his presence, waiting ITALY 125

twelve long years for the help from Carthage that was never to come.

There is a city in Apulia which enjoys one of the finest natural harbours in the world but which, alas, has no customers. It is called Taranto, and it gave its name to a particularly venomous sort of spider and to a dance by which the people who had been bitten by that spider were prevented from falling asleep and entering into a deadly coma.

The Great War has made geography very complicated, for no account of modern Italy is complete without mention of the Istrian peninsula, which was given to the Italians in recognition of the fact that they had turned against dieir own allies and joined The city of Trieste was the principal export with the enemy. harbour of the old Austro-Hungarian Empire. Having lost its natural hinterland, it is not doing so well. And finally, tucked away at the further end of the bay of Quarnero, is Fiume, another former possession of the Habsburgs. It was the natural oudet for die German people who had no other good port along the whole of the Adriatic coast. But fear that it might eventually be a rival of Trieste made die Italians clamour for Fiume. When die statesmen who concluded the Treaty of Versailles refused to give it to them, they simply took it, or rather, their poet d'Annunzio took it for them. Then the Allies turned it into a' free state,' but finally, after prolonged negotiations between Italy and Yugoslavia, it was ceded to Italy.

That ends the present chapter, except for the island of Sardinia. This is really a very big island, but it is so far away and so few people visit it that we sometimes forget that it exists. But it does exist, the sixth biggest island of Europe, covering an area of almost 10,000 square miles. Being the other extreme of that mountainrange of which the Apennines were part, it turns its back upon the mother country. The western coast has excellent harbours. The east coast is steep and dangerous and has not a single convenient landing place. During the last two centuries it has played a curious part in the history of Italy. Until the year 1708 it belonged to Spain. Then it fell into Austrian hands. In 1720 the Austrians swapped Sardinia against Sicily, which then belonged

to the Dukes of Savoy, whose capital was the city of Turin, situated on the Po. Thereafter the Dukes of Savoy proudly called themselves Kings of Sardinia (from duke to king is a decided step upward), and that is how the modern kingdom of Italy happened to grow out of a kingdom called after an island which not one Italian in a hundred thousand has seen.

## *Qhapter X*

## SPAIN, WHERE AFRICA AND EUROPE CLASHED

1 HE people of the Iberian peninsula are famous for their very pronounced 'racial' characteristics. The Spaniard is supposed to be so 'racially' different from any other group of people that one will recognize him anywhere and under all circumstances by his racial haughtiness, his formal courtesy, his pride, his sobriety, and his ability to play the guitar and die castanets. For even music has been dragged in to bolster up the 'racial theory.'

Perhaps 50. Perhaps it is as easy to recognize the Spaniard by his haughtiness and pride as by his ability to play the guitar and die castanets. But I have very serious doubts upon the subject. The Spaniards merely took to playing the guitar and the castanets because in their dry and warm climate they were able to use outof-door instruments. When it comes, however, to playing them really well, both Americans and Germans are gready superior to the native talent. If they play them less frequency than the Spaniards do, that is the result of the climate under which they live. You can't very well play the castanets in the pouring rain of a cold Berlin evening nor the guitar when your fingers tremble with frostbite. And as for those qualities of pride and haughtiness and formal courtesy, weren't they all of them the result of centuries of hard military training, and wasn't this military life the direct outcome of the fact that Spain was, geologically speaking, quite as much a part of Africa as of Europe? Therefore wasn't it bound to be a batdefield for Europeans and Africans until either one side or the other should have won? In the end, the Spaniard was victorious, but the land for which he had been obliged to fight for such a long time had left its imprint upon him. What would he have developed into if his cradle had stood in Copenhagen or Berne? Into a perfectly ordinary little Dane or Swiss.

Instead of playing the castanets, he would have yodelled, because the steep walls of a mountain valley with their marvellous echoes invite one to yodel. And instead of living on a little dry bread and sour wine, raised with infinite care and patience on his own neglected soil (neglected again on account of that clash between Africa and Europe), he would have eaten a lot of butter, necessary to protect his body against the eternal dampness of the climate, ana he would have drunk aquavite, because the abundant presence of cheap grain would have made alcoholic liquors the almost inevitable national beverage.


And now look at the map. You remember die mountainranges of Greece and Italy. In Greece they ran diagonally across the country. In Italy they ran in an almost straight line from north to south, dividing the country into halves but allowing enough space on both sides for the construction of roads that coasted the country from one end to the other, while the salient of the Po plain made die Apennine peninsula an integral part of the European continent.

In Spain the mountains make horizontal ridges which one might almost describe as visible degrees of latitude. After a single glance at the map you will understand how these mountain-ranges must have acted as barriers to any sort of orderly progress. They begin with the Pyrenees.

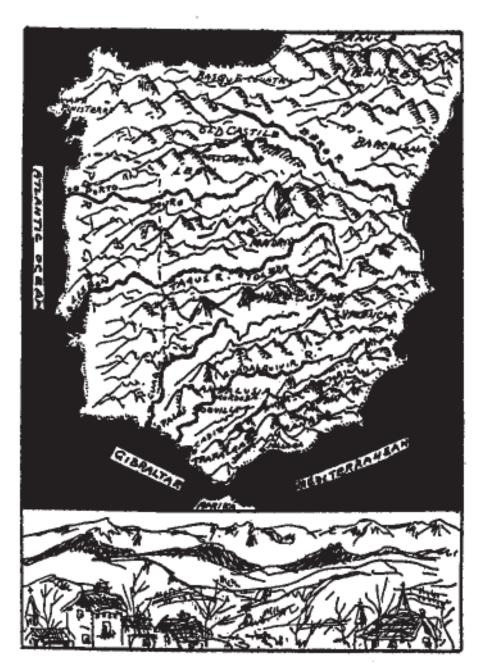
The Pyrenees, 240 miles long, run in a straight and uninterrupted line from the Adantic to the Mediterranean. They are not as high as die Alps and therefore it ought to be easier to cross them by means of mountain passes. But that is not so. The Alps, although very high, are also very wide, and the roads that run across them, although quite long, rise only very slowly and offer no special difficulties to either man or pack-horse. The Pyrenees, on the other hand, are only 60 miles wide, and as a result their mountain passes were much too steep for anybody except a goat or a mule. According to well-seasoned travellers, even the mules experienced difficulties. Trained mountaineers (mostly professional smugglers) were able to get through, but only during a few months of summer. The engineers who built the railways



WE CAN ONLY LIVE ON THE LAND BETWEEN THE **HIGH** MOUNTAINS AM) THE, SUBMFRGFD VALLEYS CALLED OCEANS **AND** SEAS

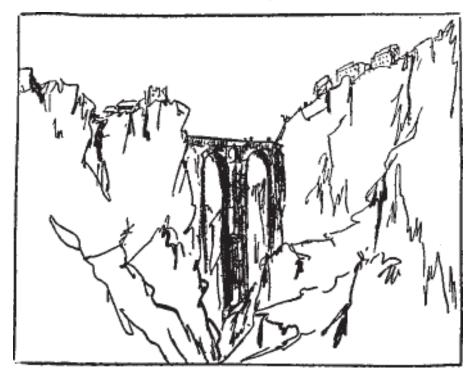


THE NEW CONCEPTION OF THE WORLD IN SPACE



THE IBERIAN PENINSULA

connecting Spain with the rest of the world realized this, for they built the two trunk lines from Paris to Madrid and from Paris to Barcelona along the shores of the Atlantic and the Mediterranean. Whereas the Alps have half a dozen railway lines passing over them or under them, the Pyrenees, between Irun in the west and Figueras in the east, were not pierced by a single tunnel



A SPANISH CANYON

until 1928, when the first of two tunnels was completed. After all, one can't very easily dig a tunnel sixty miles long. Neither can one send trains across a track with an inclination of forty degrees.

There is one fairly easy pass in the west, the famous pass of Roncesvalles, where Roland, Charlemagne's famous Paladin, died loyally serving his master's interests until the moment he succumbed under the last of the Saracens' attacks. Seven hundred years later, another army composed of Frenchmen used this pass as an entrance gate into Spain. They got across the pass itself but were stopped before Pamplona, the city that dominates the road on the southern side. During the siege, one of the Spanish soldiers,

SPAIN 131

a certain Ignatius de Loyola, was desperately wounded through a shot in the leg. While recovering, he had those visions which inspired him to found the Society of Jesus, the famous Order of the Jesuits.

The Jesuits afterwards did more to influence the geographic development of a vast number of countries than any other religious organization, more even than those indefatigable travellers, the Franciscans. It was here that the Order began.

It was undoubtedly this inaccessibility of the Pyrenees which gave the famous Basque people their chance to maintain themselves from prehistoric times until to-day and which accounts for the independent Republic of Andorra, very high up in the eastern part of the mountains. The Basques, about 700,000 in number, inhabit a triangle that is bounded by the Gulf of Biscay in the north, by the Spanish province of Navarre in the cast, while the western frontier follows a line from the city of Santander to the city of Logrono on the Ebro River. The name 'Basque' means the same as our word 'Gascon,' but it has nothing to do with the compatriots of the famous Captain d'Artagnan. The Roman conquerors called them Iberians and called the whole of Spain the Iberian peninsula. As for the Basques themselves, they proudly say that they are Eskualdunak, which sounds very un-European and quite like Eskimo.

Just for good measure, and because your guess is apt to be as sound as mine, here are a few of the current theories about the origin of the Basques. Some of the professors who distil racial theories out of skulls and gutturals, believe them to be connected with those Berbers whom I mentioned several chapters ago as the possible descendants of one of the earliest tribes of prehistoric Europeans, the so-called Cromagnon race. Others claim that they are the survivors who saved themselves on the European continent when the romantic island of Adantis disappeared beneath the waves of the oceaji. Still others hold that they have always been where they are now and don't bother to ask where they came from. Whatever the truth, the Basques have shown remarkable ability in keeping themselves aloof from the rest of the world. They are vary industrious. More than a hundred thousand of

them have migrated to South America. They are excellent fishermen and sailors and iron workers, and they mind their own business and keep off the front page of the newspapers.

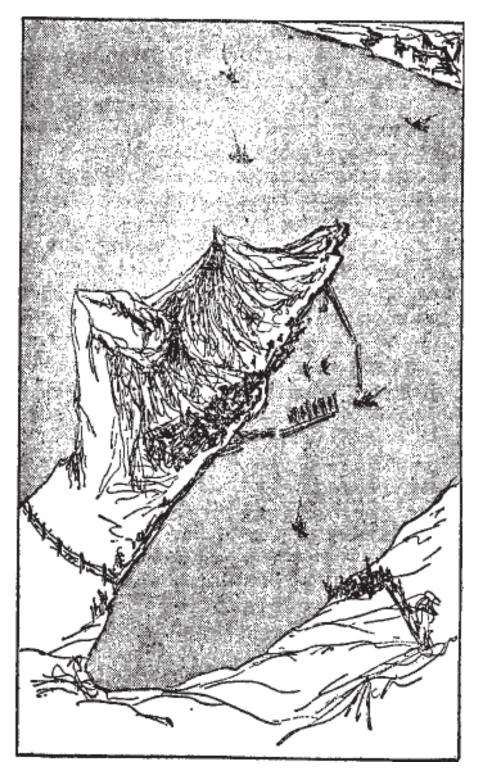
The most important city of their country is Vitoria, founded in the sixth century by a Gothic king, and scene of that famous battle in which an Irishman called Arthur Wellesley, but better known by his English tide of the Duke of Wellington, defeated the armies of a Corsican by the name of Buonaparte, but better known by his French tide of the Emperor Napoleon, and forced the French to leave Spain for good and all.

As for Andorra, this strange commonwealth numbering fully 5000 inhabitants, connected with the outside world by a bridle-path, is the only surviving specimen of those queer little medieval principalities which retained their independence because, as frontier posts, they might render valuable service to some distant monarch and because afterwards they were too far removed from the busy outside world to attract anybody's attention.

The capital has 600 inhabitants, but the Andorrans, like the Icelanders and the people of San Marino in Italy, were ruling themselves according to their own desire at least eight hundred years before the United States started their experiment in applied democracy.

In one other respect, the Pyrenees are quite different from the Alps. They have practically no glaciers. Once upon a time they may have been covered more thickly with snow and ice than the Swiss mountains, but a few square miles of glacier are all that remain. The same holds true of practically all Spanish ridges. They are steep and difficult to cross. But even the Sierra Nevada, the range of southern Andalusia, only shows a few snow caps from October till March, if so long as that.

The direction of the mountains was of course of immediate influence upon the Spanish rivers. They all of them start on or near the barren high plateau in the centre—the remnant of a terrific mountain-range which has worn away in the course of millions of years, and they hasten to the sea, but at such speed and with so many waterfalls that none of them possesses the slightest value as a trade-route. Furthermore, the long dry summers deprive



GIBRALTAR

them of most of their water, as you may see in Madrid, where the sandy bottom of the Manzanares provides the children of the capital with a nice imitation sea-shore for at least five months of the year.

That is why I won't even bother to tell you the names of most of them. The Tagus on which Lisbon, the Portuguese capital, is situated is an exception. It is navigable almost as far as the Spanish-Portuguese frontier. The Ebro too in northern Spain, which runs through Navarre and Catalonia, can be used by smaller vessels. but larger ones have to pass most of the way through a canal which runs parallel with the river itself. The Guadalquivir (Wadi-el-Kebir, or Big River of the Moors) which connects Seville with the Atlantic Ocean can only be used by vessels that draw less than fifteen feet. Between Seville and Cordova, the famous Moorish capital that used to boast of no less than nine hundred public baths before the Christians captured it and reduced the population from 200,000 to 50,000 and the public baths from 900 to 0, the Guadalquivir is only available for small vessels. After that it becomes what most Spanish rivers are, canyon rivers which are a great hindrance to overland trade while contributing practically nothing to commerce along the water routes.

Generally speaking, therefore, Nature was not particularly kind to the Spaniard. The great central part of the country consisted of a high plateau, divided into halves by a low mountain ridge. Old Castile is the name of the northern half and New Castile that of the other. The dividing ridge is called the Sierra de Guadarrama.

The name 'Castile,' which merely means 'castle/ is a very pretty name. But it resembles those boxes of Spanish cigars of which the label is so much more imposing than the quality of the contents. For Castile is as harsh and ill-favoured a land as may be found anywhere. When General Sherman, after his march through Georgia, remarked that henceforth a crow wishing to cross the Shenandoah Valley would have to pack his own rations, he was consciously or unconsciously quoting a remark which the Romans made 2000 years before when they said that a nightingale trying to cross Castile would have to take its food and drink with

SPAIN 135

it or it would die of hunger and thirst. For the mountains which surround this plateau are sufficiently high to prevent the clouds that arise from the Adantic and the Mediterranean from reaching this unfortunate tableland.

As a result, Castile suffers from nine months of inferno and during the other three months of the year it is exposed to the cold and dry winds which sweep across this treeless tract with such a merciless fury that sheep are the only animals that can live here with any degree of comfort, while the only plant that prospers is a variety of grass, the esparto or halfa grass, which is very tough and can therefore be used for basket-work.

But most of this tableland, called the *meseta* by the Spaniards (a word which you meet again in 'mesas,' familiar to those who know New Mexico), is something that closely resembles a plain, ordinary desert, and that makes you understand why Spain and Portugal, although much larger than England, have only half the population of the British Isles.

For further particulars about the shabby poverty of these regions, I refer you to the works of a certain Don Miguel de Cervantes Saavedra. You may remember that the "ingenious hidalgo," who was his hero, bore the proud name of Don Quixote de la Mancha. Well, Mancha was one of those inland deserts with which the plateau of Castile was dotted then as it is now, a bleak, inhospitable stretch of waste land near Toledo, the ancient Spanish capital. The name itself was ominous to Spanish ears, for in the original Arabic, *al mansha*, it meant 'wilderness,' and the poor Don was really the 'Lord of the Wilderness.'

In a country like that, where Nature is both stingy and obstinate, Man must either setde down to hard labour and force her to yield him the necessities of life, or he can choose to live as the average Spaniard lives, who as a rule can load all the family possessions on the back of one very small donkey. And that brings us to one of the greatest tragedies that ever occurred as a result of a country's unfortunate geographic position.

Eight hundred years ago, the country belonged to the Moors. It was not the first time the Iberian peninsula had **been** invaded. For the country possessed valuable mineral deposits. Two

thousand years ago copper, zinc, and silver were what petroleum is to-day. Wherever copper, zinc, and silver were to be found, rival armies would fight for their possession. When the Mediterranean was divided into two great armed camps, and when the Semites (of Carthage, a colony of the Phoenicians and ruthless in its exploitation of subject nations) and the Romans (not of Semitic origin but quite as ruthless in their exploitation of subject nations) were throwing loaded dice (one of the chief early uses made of lead was for the purpose of loading dice) for the treasures of the world, Spain could not long escape her fate. Like many a modern land, unfortunately blessed with natural riches, Spain was turned into a battle-ground for the mercenaries of two large groups of organized brigands.

As soon as they were gone, the country was used as a convenient land bridge for wild tribes from northern Europe trying to break into Africa.

And then, early during the seventh century, a camel driver in Arabia had a vision and started a number of desert tribes, of whom no one had heard, on the war-path, bound for world-domination. A century later they had conquered all northern Africa and were ready to tackle Europe. In the year 711 a certain Tarik sailed for the famous Monkey Rock (the only spot in Europe where monkeys continued to live in a wild state) and without meeting any opposition landed his troops near Gibraltar, the famous rock which during the last two hundred years has belonged to England.

Thereafter the old Pillars of Hercules, the straits which Hercules had dug by the simple process of pushing the mountains of Europe and Africa aside, belonged to the Mohammedans.

Could the Spaniards have defended themselves successfully against this invasion? They tried to. But the geography of their country prevented any concerted action, for the mountain-ranges which ran a parallel course and the rivers with their deep canyons divided the country into a number of independent little squares. Remember that even to-day some 5000 Spanish villages have no direct communication with each other or any other part of the

SPAIN 137

world except by a narrow track which pedestrians who do not suffer from dizziness may use during certain parts of the year.

And then remember one of the few definite facts which history and geography teach us, that such countries are breeding places for clannishness. Now clannishness has undoubtedly certain good qualities. It makes the members of the same clan loyal to each other and loyal to the common or clan interests. But Scotland and the Scandinavian peninsula are there to show us that clannishness is the deadly enemy of all forms of economic co-operation and national organization. Island dwellers are supposed to be 'insular' and to care for nothing except the affairs of their own little islet. But they at least can sit themselves down in a boat once in a while and spend an afternoon with their neighbours, or rescue the crew of a ship-wrecked vessel and hear what the big world is doing. The man of the valley, shut off from the rest of humanity by an almost impassable mountain ridge, has no one but himself and his neighbours, and they in turn have no one but themselves and their neighbours.

The conquest of Spain by the Mohammedans was possible because the Moors, although a desert people and therefore great worshippers of the restricted 'tribal' idea, were for once united under strong leaders who had given them a common national purpose which made them forget their own petty ambitions. While the Spanish clans fought each one for itself and hated their rival clans as cordially as they hated the common enemy who was driving them out of house and home (and often more so), the Mohammedans obeyed a single head.

The seven centuries during which the great Spanish war of liberation lasted are an endless recital of treachery and rivalry between the little Christian states of the north that survived because the Pyrenees formed a barrier across which they could not hope to retreat without getting into trouble with the French, who, after a few vague gestures on the part of Charlemagne, had left them completely to their own fate.

Meanwhile the Moors had turned southern Spain into a veritable garden. These desert people appreciated the value of water, and they loved the flowers and trees which were so sadly

lacking in their own part of the world. They constructed vast irrigation works and imported the orange, the date, the almond tree, sugar-cane, and cotton. They set the Guadalquivir to work to turn the valley between Cordova and Seville into one vast huerta or garden where the farmer was able to reap as many as four harvests every year. They tapped the Jucar River, which flows into the Mediterranean near Valencia, and added another 1200 square miles of fertile land to their possessions. imported engineers, built universities where agriculture was scientifically studied, and constructed about the only roads the country possesses to this very day. What they did for the progress of astronomy and mathematics we have already seen in the first part of this book. And they were the only people in the Europe of that day who paid the slightest attention to medicine and hygiene, carrying their tolerance in such matters so far that they reintroduced the works of the ancient Greeks into the west by •means of their own Arabic translations. And they set another force to work which was to be of tremendous value to them. Instead of shutting the Jews up in ghettos or worse, they gave them free rein to develop their great commercial and organizing power for the benefit of the country at large.

And then the inevitable happened. Almost the whole of the country had been conquered, and there was little danger from the side of the Christians. Other Arab and Berber tribes, thirsting in their miserable deserts, heard news of this terrestrial Paradise. And since Mohammedan rule was autocratic, the success or failure of that rule depended upon the ability of a single person. Amid these luxurious surroundings, dynasties founded by strong-armed ploughboys degenerated and became weak. Other strong-armed ploughboys, still sweating behind their oxen, cast envious eyes upon the joys of the Alhambra of Granada and the Alcazar of Seville. There were civil wars. There was murder. Whole families were wiped out. Others pushed to the front. Meanwhile, in the north the strong man had made his appearance. Clans were being combined into tiny principalities. Tiny principalities were being combined into small states. The Catholic banner was unfurled. Men began to hear the names of Castile

SPAIN 139

and Leon and Aragon and Navarre. Finally they forgot their ancient rivalries long enough to marry Ferdinand of Aragon with Isabel of Castile, the land of the castles.

During this great war of liberation—Catholic against Moorover three thousand pitched battles were fought. The Church turned the racial struggle into a conflict of religious aspirations. The Spaniard became the soldier of the Cross—a most noble ambition which was to bring ruin to the country for which he so valiandy fought. For in the same year that the last of the Moorish strongholds, Granada, was taken from the Moors, Columbus discovered the road to America. Six years later Vasco da Gama sailed round the Cape and found the direct route to the Indies. Therefore, just at the moment when the Spaniard should have taken possession of his own home and should have continued to develop those latent natural forces of his country which had been set into motion by the Moors, he came into easy money. His religious feeling of exaltation made it easy for him to imagine himself a holy missionary when in reality he was nothing but an uncommon (because uncommonly brutal and greedy) brigand. In 1519 he conquered Mexico. In 1532 he conquered Peru. After that he was lost. All further ambitions were drowned in the steady flow of gold which the cumbersome galleons dumped into the storehouses of Seville and Cadiz. No man would disgrace himself working with his hands when he could belong to the 'gold collar class' by demanding his share of the Aztec and Inca plunder.

All the painful work of the Moors became undone. The Moors themselves were forced to leave the country. Next the Jews went, thrown wholesale into filthy vessels to carry them, naked and deprived of all their possessions, wherever it pleased the captain of the ship to put them on land. Their hearts filled with revenge but their minds sharpened by their sufferings, they struck back at their tormenters, had a hand in every heretical enterprise that was directed against the hated name of Spain. But even Providence must take a hand and give these unfortunate sufferers of the Golden Illusion a monarch whose view of life did not extend beyond the cloistered cell he erected for himself in the palace of

the Escurial, situated on the outskirts of the bleak Castilian plain, to which he had transferred his new capital city of Madrid.

Henceforth the riches of three continents and the man-power of an entire nation were to be used to curb the aggressions of the unbelievers, the Protestants of the north, the Mohammedans of the south. The Spanish people, changed by seven centuries of religious warfare into a race in whose eyes the supernatural had become the natural, willingly obeyed their royal master. And they bled to death in the attempt just as they impoverished themselves by growing too rich.

The Iberian peninsula made the Spanish people what they are to-day. Can the Spanish people now turn round and after centuries of neglect change the Iberian peninsula into what they want it to be, regardless of the past and with only an eye to the future?

They are trying, and in some cities they are trying very hard. But what a job! What a job!

### Chapter XI

## FRANCE, THE COUNTRY THAT HAS EVERYTHING SHE WANTS

WE often hear it said that France does not consider herself a part of the rest of the world, that the French people, who live on a continent, are infinitely more 'insular' than their English neighbours who dwell in rainy solitude on an island; in short, that the French, by their persistent and systematic refusal to take any interest, however slight, in the affairs of this planet, are the most selfish and self-centred of all nations and are at the bottom of most of our present troubles.

Well, in order to understand things thoroughly, we must go down to their roots. The roots of any given people are situated deep down in the soil and in the soul. The soil has influenced the soul and the soul has influenced the soil. We cannot understand the one without understanding the other. But when we have grasped the true inner meaning of both, we have a key to the character of almost any nation.

Most of the accusations we hear so often uttered against the French are based upon the truth. But so was that unbounded and unquestioning praise heaped upon them during the days of the Great War, for both their virtues and their defects grew dijrectly out of the geographic position of their country. It had made them self-centred and self-contented, because the land they occupied between the Adantic Ocean and the Mediterranean was absolutely self-sufficient for their needs. Why go abroad for changes of climate or changes in scenery when you can find all of those in your own backyard? Why travel all over the globe to study differences of language and habits and customs when a few hours in a train will carry you from the twentieth to the twelfth century or from a smiling, verdant country of castles to

the magnificent mysteries of a land of sand dunes and solemn pine trees? Why bother about passports or letters of credit and bad food and sour wine and the dull, stodgy faces of frozen northern peasants when your own food and drink and beds and conversation are about as good as any this vale of tears can provide, when you live in a land where (believe it or not!) they can make spinach a dish fit for human consumption?

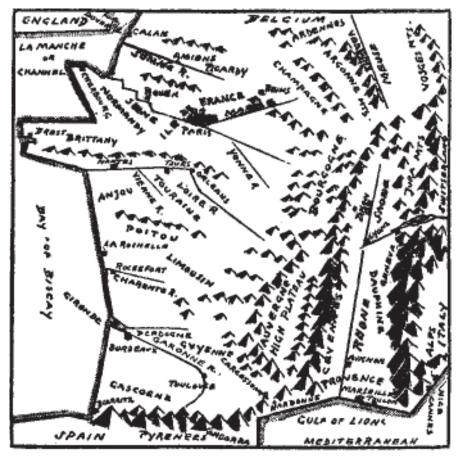
Of course a poor Swiss, who has never seen anything except a mountain, or a poor Dutchman, who has never seen anything except a flat piece of green meadow with a few black and white cows, must go abroad once in a while or he would die of boredom. A German will sooner or later tire of his exclusive diet of excellent music interspersed with indifferent sausage-sandwiches. An Italian cannot live on spaghetti all his life long. And a Russian must crave an occasional meal without standing six hours in line for half a pound of oleomargarine.

But the Frenchman, lucky devil, lives in an earthly paradise where all things are to be had by all men without a change of cars, and therefore he will ask you, "Why should I stir from my own country?"

You may answer that this is a hopelessly one-sided point of view and that my Frenchman is all wrong. I wish I could agree with you, but I am forced to aver that France in many respects is a country singularly blessed by Nature and its general geographical background.

In the first place, France has every sort of climate. It has a temperate climate. It has a hot climate. It has a medium climate. France is the proud possessor of the highest mountain in Europe. At the same time, the French have been able to connect all the industrial centres of their land with canals that run through absolutely flat country. If a Frenchman likes to spend his winter sliding down the slopes of a hill, he moves to a village in the Savoy in the western branch of the Alps. Does he prefer swimming to ski-ing, all he need do is to take a ticket for Biarritz on the Atlantic or to Cannes on the Mediterranean. And should he be of a particular curiosity about men and women, should he interest himself in the outward aspect of monarchs in exile and

exiles about to turn monarchs, of actors with a future before them and actresses with a future behind them, of fiddle virtuosos or paragons of the piano, of dancers who have lightly upset a couple of thrones, and all the other great little people who are in the limelight, he need merely take a chair in the Cafe de la



FRANCE

Paix, and order himself a glass of coffee and cream, and wait. Sooner or later every man, woman, or child who has filled the front page of the world's newspapers will pass that corner. And what is more, they will pass that corner without attracting any particular attention.

Here we come upon one of the unanswerable mysteries of political geography. Two thousand years ago most of the territory

that flies the Republican tricolour (and flies it day and night, for the French, once they have hoisted a flag, never pull it down until time and the weather have reduced it to unrecognizable shreds) was part of the great western European plain and there was no earthly (that is to say, geographic) reason why some day this land between the Atlantic and the Mediterranean should become the home of one of the most highly centralized nations of the world.

There is a school of geography which holds that climate and geographical background play the decisive part in shaping human destinies. Undoubtedly they do—sometimes. Quite as often they do not. The Moors and the Spaniards lived on the same soil and the sun shone with the same violence upon the valley of the Guadalquivir in the year 1200 as it did in the year 1600. But in the year 1200 it bestowed its blessings upon a paradise of fruit and flowers and in the year 1600 it forced its accursed rays upon a parched wilderness of neglected irrigation ditches and weeds.

And so it goes on. Human nature, regardless of the advance of the machine and of science and of standardization of every sort, will always remain an extremely unstable and undependable factor in the general scheme of things. It has been responsible for the many strange and unexpected developments of which the map of the world is the living evidence; and France is merely one of the object lessons which bear me out on this point.

Politically speaking, France seems to be one country. But if you will kindly look at the map you will notice that France is really composed of two separate parts which actually turn their backs upon each other—the valley of the Rhone in the southeast which looks out upon the Mediterranean, and the great inclined plain of the north and the west which faces towards the Adantic.

Let us begin with the oldest of these two halves. The Rhone takes its origin in Switzerland but it really does not become a river of any importance until it has left the Lake of Geneva and has reached the city of Lyons, the centre of the French silk industry, where it combines with the Saone, a river which comes down from the north and which has its source only a few miles

from that of the Meuse, a river which is as intimately connected with the history of northern Europe as the Saone (combined with the Rhone) is with that of the south. The Rhone is not a very navigable river. Before it reaches the Gulf of Lions (no, the name 'Gulf of Lyons' which appears on many maps is an error) it has come down some 6000 feet, which accounts for its rapid currents, which have not yet bden entirely overcome by the modern steamer.

Nevertheless it offered the ancient Phoenicians and Greeks a convenient entrance way into the heart of Europe, for man-power —slave-power—was cheap. The ships could be dragged upstream (with infinite labour) and downstream was a matter of a few days. And so it happened that the old civilization of the Mediterranean made its first attack upon the European hinterland by way of the Rhone valley. Strangely enough Marseilles, the earliest commercial settlement in that region (and still the most important French port on the Mediterranean), was not situated directly at the mouth of the river but several miles towards the east. (It is now connected with the Rhone by means of a canal.) Nevertheless it proved a very good choice, for Marseilles became such an important centre of trade that as early as the third century before Christ Marseillian coins had found their way as far as the Austrian Tyrol and the region round Paris. And soon the whole region immediately to the north of it recognized Marseilles as its capital.

Then, during an ill-fated moment in its history, the citizens of the town, hard pressed by wild tribes from the Alps, asked the Romans to come and help them. The Romans came, and, as was their habit, stayed. All the land along the mouth of the Rhone became a Roman *provincia* and the name ' Provence,' which has played such a great part in history, bears silent testimony to the fact that it was the Romans, rather than the Phoenicians and Greeks, who recognized the importance of this fertile triangle.

But here we find ourselves face to face with one of the most perplexing problems both of geography and history. The Provence with its mixture of Greek and Roman civilization, its ideal climate, its great fertility, its front door opening upon the Mediterranean and its back door leading conveniendy to the plain of central and northern Europe, seemed predestined to become the logical successor to Rome. It was given every possible natural advantage and then, with all the trump cards in its hands, it failed to play them. During the quarrels between Caesar and Pompey, the Provence took the side of Pompey, and the rival gang destroyed the city of Marseilles. But that was a minor incident, for soon afterwards its citizens were doing business once more at the same old stand, while literature and courtly manners and the arts and sciences, no longer safe in Rome, fled across the Ligurian Sea and turned the Provence into an island of civilization entirely surrounded by barbarians.

When the Popes with all their wealth and power were no longer able to maintain themselves in the city of the Tiber they too moved their court to Avignon, the town famous for the first attempt at bridge-building on a large scale (part of the bridge now lies on the bottom of the river, but in the twelfth century it was one of the world's wonders) and where they owned a castle that could withstand a hundred sieges. Thereupon for nearly seventy years the Provence was the home of the head of Christendom, its knights took a very prominent part in the Crusades, and one noble Provencal family became the hereditary ruler of Constantinople.

But somehow or other the Provence was never able to play the part for which Nature seemed to have predestined her when she created these delightful and fertile and romantic valleys. The Provence gave us the Troubadours, but even they, although recognized as the founders of a form of literature which has maintained itself ever since in our novels and our plays and our poetry, were never able to make their soft Provencal dialect, the langue d'oc, the general tongue of all France. It was the north with its langue d'oil {oil and oc were merely different forms for out or yes}—it was the north, which enjoyed none of the natural advantages of the south, which was to found the French State, create the French nation, and bestow upon the world in general the manifold blessings of French culture. But sixteen centuries

#### **FRANCE**

ago no one could have foreseen this development. For then the entire plain which reaches from the Pyrenees in the south to the Baltic in the north seemed predestined to become part of a vast Teutonic empire. That would have been the natural development. But man not being very much interested in natural developments, everything came differently.

To the Romans of Caesar's time all this part of Europe had been the Far West. They had called it Gallia because it was inhabited by Gauls, by people belonging to the mysterious race of fair-haired men and women to whom the Greeks had given the general name of Keltoi or Celts. And in those days there were two kinds of Gaul. One was the region of the Po river, between the Alps and the Apennines, where the fair-haired savages had made their appearance at a very early date and which was known as Gallia Cisalpina or Gaul-this-side-of-the-mountains. That was the Gaul which Caesar left when he threw his famous die and boldly crossed the Rubicon. Then there was the Gallia Transalpina, the Gaul-across-the-mountains, and that accounted vaguely for all the rest of Europe. But after Caesar's famous expedition of the years 58-51 B.C. it came to be associated more particularly with the France of to-day. It was a fertile land which could be made to pay taxes without too much objection on the part of the natives, hence an ideal domain for intensive Roman colonization.

The mountains, well provided with passes, as they are, offered no great difficulties to the progress of an army consisting mostly of infantry. Soon the great plain of France was dotted with Roman fortresses and Roman villages, markets, temples, prisons, theatres and factories. A small island in the river Seine, where the Celts still lived on houses built on piles, and called Lutetia (or Lutetia Parisiorum after the Parisii who had first taken possession of this natural fortress), became an ideal spot on which to build a temple dedicated to Jupiter. That temple stood where Notre-Dame rises to-day.

As the island had direct water communication with Great Britain (a profitable Roman colony during the first 400 years of our era) and was an excellent strategic centre from which to watch

the turbulent regions between the Rhine and the Meuse, it quite naturally developed into the chief centre of the vast Roman organization that administered the Far West,

As I told you in the chapter on maps, we sometimes wonder how the Romans were able to find their way across the whole island and mainland world of that day, but there can be no question about it—they had an unerring instinct for the right spot, whether they were building a harbour, a fortress, or a trading-post A casual observer, after passing six dreary weeks amid the rains



THE GEOLOGY OF THE ILE DE FRANCE

and fogs of the Parisian valley, may ask himself, "Why in the name of Mars did the Romans ever select this forlorn spot to be their administrative headquarters for all their western and northern possessions?" But a geologist with a map of northern France before him could show us.

In the course of millions of years the sea alternately invaded this land basin and slowly withdrew from it. Each time large deposits collected in the bed of the sea, first hard limestone, then later on chalk, sands and clays, more limestone and more sands in succession. The edges of these layers of rock have worn away, so that they now are exposed lying on each other something like the saucers of one of those Chinese tea-sets which used to delight the hearts of our grandmothers. The lowest and biggest of these saucers stretches from the Vosges Mountains to Brittany, where its western brim lies buried beneath the waters of the English Channel. The second one reaches from Lorraine to the

coast of Normandy. The third one, the famous Champagne region, encircles the fourth one, appropriately called the lie de France, or the Island of France. This 'island' is a vague circle and Paris is situated right in the heart of it. That meant safety—almost complete safety—because it offered the greatest amount of protection from foreign invasion. For the enemy was obliged to storm the steep outer edges of those saucers, while the home troops were not only in an excellent position for defence but in case of defeat could leisurely withdraw to the protection of the next



THE !LE DE FRANCE EXPRESSED IN THE FORM OF SAUCERS

saucer-rim, and could repeat that performance four times ere they had reached their little island in the Seine, which, by the burning of the few connecting bridges, could be turned into an impregnable fortress.

It was of course possible for a very determined and well-equipped hostile force to take Paris. But it was exceedingly difficult, as the Great War has shown us only recently. It was not only the valour of the French and British that kept the Germans out of the French capital. It also was that geographical accident of millions of years ago which had put every possible natural barrier in the way of the invaders from the east.

France has been obliged to fight almost ten centuries for her national independence. But whereas most countries have been under the necessity of guarding separate frontiers, France was able to devote all her energies to the protection of her eastern boundaries; and this probably accounted for the fact that France

could develop into a highly centralized modern State long before any of the other nations of Europe,

The whole of the western part of France, situated between the Cevennes and the Vosges and the Atlantic, falls quite naturally into a number of peninsulas and valleys which are separated from each other by low ridges. The valley of the Seine and Oise is connected with the plains of Belgium through a natural gateway defended since time immemorial by the city of St Quentin. In modern times it has become a very important railway centre, and as such it was one of the main German objectives during the march on Paris in 1914.

The valley of the Seine and that of the Loire are in easy communication with each other by way of the gap of Orleans. As a result thereof that region was bound to play a very important part in the history of France. In the Middle Ages, knights in armour fought for such key positions. To-day railway companies fight for such key positions. The world changes. But often enough, the more it seems to change, the more it really remains the same.

As for the connexion between the Loire valley and the valley of the Garonne, it followed the present railway line *via* Poitiers, and it was near Poitiers that Charles Martel in the year 732 prevented the Moors from pushing any further into Europe, and it was near Poitiers that the Black Prince in the year 1356 so completely annihilated the French forces that France remained under English domination for almost another hundred years.

As for that wide valley of the Garonne, the southern part of which is that famous land of Gascoriy whence came the dashing d'Artagnan and the gallant King Henry IV, that part of France is-in direct communication with the Provence and the Rhone valley by way of a valley that runs from Toulouse on the Garonne River to Narbonne, which used to be on the Mediterranean and which incidentally was the oldest of all Roman settlements in Gaul.

Like all such prehistoric highways (for that route was used thousands of years before the beginning of written history) it has always been a source of revenue to some one. Racketeering



THE RHINE, THE MEUSE, AND THETR DELTA

and profiteering are as old as the human race. If you doubt this statement, go to any mountain pass in any part of the world and remain in that neighbourhood until you have definitely located the spot where the road was at its narrowest a thousand years ago. On that exact spot you will find the ruins of from half a dozen to two dozen castles, and if you know anything about ancient civilizations, the different layers of stone will tell you: "Here in the year 50 B.C. and in the year 600 and 800 and in 1100 and in 1250 and in 1350 and in 1500 some robber baron built himself a fortress which allowed him to demand tribute from all passing caravans."


Sometimes you will be surprised to find a flourishing city instead of a mere ruin. But the towers and ravelins and counterscarps and bastions of Carcassonne will tell you how terribly strong such a mountain pass fortress had to be to survive the attacks of all its hungry enemies.

So much for the general landscape of France. Now let me add a few very general characteristics about the people who live in this land between the Mediterranean and the Adantic. There is one thing they seem to have in common, a certain sense of balance and proportion. I should almost feel inclined to say that the French tried hard to be 'logical,' if that unfortunate word were not so closely connected with the idea of something dry and dull and pedantic.

It is true that France is the home of the highest mountain in Europe. The top of Mount Blanc is now French territory, but that is merely an accident. The average Frenchman is as litde, concerned about that waste of snow and ice as the average American is about the Painted Desert. What he likes best is the harmonious roll of the hills of the Meuse region and Guyenne and Normandy and Picardy, the pleasant litde rivers with their high poplars, and their leisurely barges, the haze that hangs over the valleys at night and then turns them into paintings by Corot. What he knows best are those little villages where nothing ever changes (the greatest strength of any country), those small towns in which the people live or at least try to live as their ancestors

did fifty or five hundred years ago, and Paris, where the best living and the best thinking have gone hand in hand for more than ten centuries.

For the Frenchman is not a sentimental dreamer, but a most intelligent and eager realist. He stands with both feet flatly on this earth. He realizes that he will live but once and that three-score and ten is all he can expect. And so he endeavours to make



PARIS

himself as comfortable as possible while on this planet and wastes no time imagining the world better than it is. *Cest la vie*—such is life—and suppose we make the best of it! Since food is agreeable to civilized man, let us provide even the poorest with the knowledge of good cooking. Since wine, ever since the days of our Saviour, has been regarded as a fit drink for true Christians, let us cultivate the best of wines. Since the Lord in His wisdom has seen fit to fill this earth with many things agreeable to the eye and the ear and the nose, let us not indulge in a haughty denial of these divine bounties, but partake of them as an all-wise Providence

has evidendy meant us to do. And since Man is stronger when fighting in a group than when acting alone, let us stick closely to the family as the elementary social unit which is responsible for the weal and woe of all its members, just as all the individual members are responsible for the weal and woe of the family.

This is the ideal side of French life. There is another side, much less agreeable, which however grows directly out of the very qualities which I have just enumerated. The family quite frequently ceases to be a pleasant dream and becomes a nightmare. The endless grandmothers and grandfathers who rule the clan act as a brake which prevents all progress. The excellent habit of saving for sons and grandsons and great-grandsons degenerates into a hideous habit of scraping and filching and rooking and pinching and economizing on every necessity of life, including that charity towards one's neighbour without which civilized existence becomes a very drab experience indeed.

But by and large the average Frenchman, of however humble rank or station, seems to carry with him a certain practical philosophy of life which provides him with a maximum of content at a minimum of expenditure. For one thing, he is not ambitious in our sense of the word. He knows that all men are born unequal. They tell him that in America every boy may some day hope to become a president of the bank for which he works as a clerk. What of it? He does not want to assume all that responsibility! What would become of his three hours for luncheon? It would of course be nice to have all the money that goes with the job, but the sacrifice of comfort and happiness would be too great. And so the Frenchman works and works industriously and his wife works and his daughters and his sons work too, yes, and the whole country works and saves and lives the sort of lives it likes to live and does not try to lead the sort of lives other people think it ought to like to live; and that is a bit of wisdom which does not make for great riches, but which is a better guarantee for ultimate happiness than the doctrine of success preached all over the rest of the world.

Whenever we come to the sea in this geography of ours I shall

not tell you that the people of the coast indulge in fishing. Of course they do. What else would you expect hem to do?

But when we reach the subject connected with agriculture, we shall make a very curious discovery. Whereas in most countries the population during the last hundred years has been attracted to the cities, fully sixty per cent, of all Frenchmen continue to live in the country. The traditional methods of working the fields are gradually making way before the improved methods of modern science, and when the French peasant shall have ceased to till his soil as his great-great-grandfather did in the days of Charlemagne and Clovis, France will be entirely self-supporting.

What helps to keep the peasant on the land is the fact that as a rule he is his own proprietor. His farm may not be much of a farm but it is his own. In England and in east Prussia, two parts of the Old World where there is a great deal of agriculture, the farms often belong to some vague and distant landlord. But the French Revolution did away with the landlord, whether noble or cleric, and divided his property among the small peasantry. That was often very hard on the former proprietors. But their ancestors had acquired those possessions by right of eminent plunder, so what was the difference? And it has proved of tremendous advantage to the country at large. For it gives more than half of the people a direct interest in the welfare of the whole nation. Like everything else, that state of affairs probably has its disadvantages. It may account for the exaggerated feeling of nationalism among the French. It may explain the provincialism which makes every Frenchman stick to the people of his own village even when he moves to Paris, so that Paris is full of little hotels catering for certain groups of regional travellers. It also explains his utter unwillingness to migrate to other parts of the world, but then again, why should anyone move to another country when he is perfectly happy at home?

Next to agriculture, the cultivation of the wine-grape keeps vast numbers of Frenchmen attached to the soil. The entire valley of the Garonne is devoted to the culture of the vine. The city of Bordeaux near the mouth of the Garonne and just north of those

vast silty plains called jthe Lances, where the shepherds walk on stilts and the sheepcan remain out of doors all the year long, is the centre for the effort orport wine, as Cette, on the Mediterranean, is the harbour for the famous wines of the piping hot valley of the Rhne The wines from Burgundy—the so-called Cote d'Or—are gathered together in Dijon, while those of the Champagne are assembled (and multiplied and divided) in the ancient French coronation city of Rheims.

When grain and wine fail to support the population, industry helps out. The French monarchs were something more than haughty imbeciles who oppressed their subjects and wasted useless millions on the pretty ladies of Versailles. They made their Courts the centre of fashion and civilized living towards which all the world flocked to learn agreeable manners and to be taught the difference between eating and dining. As a result, even to-day, a century and a half after the last of the ancient rulers was thrown into the quick-lime of a Paris potter's-field, with his head between his feet, Paris dictates to the feminine part of the world what to wear and how to wear it. The industries which provide Europe and America with those indispensable luxuries which most people prefer to the sheer necessities, are centred in and around the lie de France and they give employment to millions of women and girls. The endless flower fields of the Riviera are the original source whence flows most of our expensive perfumery.

Then came the discovery of coal and iron in the soil of France, and Picardy and Artois grew drab and ugly with those vast dumpheaps of cinders and slag which played such a great part during the battle of Mons, where the English tried to stop the Germans in their march upon Paris. Lorraine became the centre of the iron industry. The central plateau made steel. When the war was over the French hastened to annex Alsace, which provided them with more steel and which, during the last fifty years of German domination, had gone in heavily for textiles. As a result of this recent development, one-quarter of the French people are to-day engaged in industries, and they can proudly boast that their industrial cities are fully as hideous, as unattractive and as inhuman in their outer aspect as those of England or America.

## Chapter XII

# BELGIUM, A COUNTRY CREATED BY SCRAPS OF PAPER

THE modern kingdom of the Belgians consists of three parts: the plain of Flanders along the shores of the North Sea, the low plateau between Flanders and the uplands of the east, rich in iron and coal, and the Ardennes upland of the east, through which the Meuse flows in pleasant curves, bound for the marshes of the Low Countries a short distance further towards the north.

The iron and coal deposits centring around the cities of Liege, Charleroi, and Mons (the Great War had a strange habit of bringing the names of coal and iron cities to the front pages of our newspapers) are so plentiful that probably Belgium will be able to provide the world with those two necessities of modern life for long to come although the mines become increasingly difficult to work.

But this country, blessed with what the Germans so often call the 'heavy industry,' has curiously enough no good modern harbours of its own. The coast along the Channel, shallow and protected by a most complicated arrangement of sandbanks and shallow places, has no ports worthy of the name. The Belgians have dug artificial harbours in Ostend and Zeebrugge and Nieuwport, but Antwerp, her most important harbour, lies forty miles distant from the North Sea, and the river Scheldt for the last thirty miles of its course runs through Dutch territory, a slightly absurd arrangement and one which might be called 'unnatural' from a geographic point of view but unavoidable in a world ruled by scraps of paper signed by delegates to solemn international conferences. As however Belgium is a country that was the direct outcome of a number of such conferences, we ought to know something about the historical antecedents that faced their

Excellencies whenever they settled comfortably round their green tables to decide the fete of the world.

The Gallia Belgica of the Romans was inhabited by Celtic and Germanic tribes, warlike people who retained many of their ancient customs while adopting some of the outer trappings of Roman civilization. Rome kept on thrusting northward from the wooded hills of the Ardennes across the table-lands of what is now called Belgium till she reached the almost impassable marshes that were to form the kingdom of the Netherlands. After the break up of the Roman Empire these provinces were for a time included in the dominions of Charlemagne, the great, golden-bearded Emperor of the Franks. His grandson, Charles the Bald, the same who allowed the Norse seafarers to peg out a claim in Normandy, entered into an agreement with his brothers Lothair and Ludwig, at Verdun in 843, by which the former Gallia Belgica became a part of Lothair's inheritance. After remaining more or less under German suzerainty for three centuries it began to split up into little duchies and principalities and bishoprics, each more or less independent, all jealous of their neighbours, all rather frightened of France. The soil was rich, though the coalfields of the western marshes hadn't yet been opened up; the people were industrious; the various rulers had the good sense—not too common in those days—to encourage merchants and foster trade.


Out of those lands John the Good of France carved the dukedom of Burgundy, with which he invested his favourite son, Philip, in 1363, a year before his own death as a prisoner of war in London. Philip, who had won his nickname of 'the Bold \* at the battle of Poitiers, married Margaret of Flanders, who, as her dowry, brought him a great slice of Flemish territory, well garnished with flourishing cities. So bit by bit the duchy of Burgundy grew, until it covered practically all the ground included in Holland and Belgium to-day—and a bit over. Those were golden days for the weavers of Ghent and Bruges, Malines and Mons. You can still see—where the Great War has spared 4 what five centuries hadn't wiped out—the noble halls built by the trade-guilds, and the beautiful belfries raised by wealthy burghers to the glory of God. You can see in many picture galleries old

Flemish paintings showing those men in tfafcir habit as they lived, shrewd, sturdy, broad-built, with their angular white-coifed wives; you can see the Dukes who ruled ove'; them, long-nosed, loose-lipped Philip, grandson of the Bold, who may or may not have deserved to be called 'the Good,' and his red-haired, squareshouldered son and successor, Duke Charles, who certainly did deserve to go down to history as 'the Bold.' But poor Charles pitted his bluff wits against one of the cleverest and most cunning monarchs that ever sat on the throne of France, Louis XI, and their long-drawn-out quarrel, waged chiefly over certain towns on the river Somme which had been pledged to one party by the other, ended with Charles's death at the battle of Nancy in 1477. Louis XI was not unnaturally anxious to dispose of the hand of the dead Duke's daughter Mary, but instead of the French prince, for whom he designed her, she elected to wed a Habsburg, Maximilian of Austria. From him their descendants inherited the famous jutting Habsburg underlip; from her, a considerable part of what is now Belgium and Holland. Those portions of the dukedom of Burgundy which lay nearest to the French frontier and had formed the original French gift reverted before long to the French Crown, but Flanders and the Netherlands passed to Mary's grandson, the Emperor Charles V.

In the fourteenth and fifteenth centuries the Low Countries—by which we mean Flanders and the Netherlands—flourished exceedingly. Medieval ships had a comparatively small draught, and many towns now far from the reach of mercantile vessels were centres of sea-borne commerce. Then the currents gradually shifted in the North Sea, and the harbours of Bruges and Ghent got silted up, and the face of the land slowly changed until it became that picturesque and placid holiday haunt we see to=day, a land of white-washed farms and grey cathedrals and quiet streets where artists plant their easels and grass grows between the cobblestones, and human nature aided the shifting sea-currents in bringing this about: for the trade-guilds were unwise. They challenged the power of the last Burgundian Dukes, who avenged themselves all too well upon their rebellious subjects.

The Reformation did the rest. For Flanders after a short and

very sharp upheaval in favour of the Lutheran doctrines remained faithful to the Mother Church. And when their northern neighbours gained their independence, Holland hastened to close the last remaining port of their old rival, and with Antwerp cut off from the rest of Europe, the whoie of Belgium went into a pro-



FROM MAN TO MOLE

longed period of hibernation, out of which she did not arise until the needs of James Watt's hungry machines drew the world's attention to her immense riches in natural materials.

Then foreign capital hastened to the valley of the Meuse, where there are rich deposits of coal, and in less than twenty years Belgium had become one of the leading industrial nations of Europe. It was then that the Walloon or French-speaking part of



EUROPE: THE CONTINENT OF COASTS, ISLANDS, AND RIVERS



THE GREAT ASIATIC-EUROPEAN PLAIN

161



COAL IN THE MAKING

the country (everything west of Brussels) came fully into its own, for although it contained only 42% of the total population it soon became by far the richest part of the whole country.

To make matters still a little more complicated the Congress of Vienna of 1815, which was supposed to settle the peace of the world for all time (a sort of Versailles of a century ago), had seen fit to make Belgium and Holland into a single kingdom, so as to have a powerful northern balance against the French.

The end of this strange political marriage came in 1830 when the Belgians rose against the Dutch, and the French (as was to be expected) rushed to their assistance. The Great Nations (a little late as usual) interfered. A prince of the house of Coburg, uncle of Queen Victoria (Uncle Leopold was a very serious gentleman who exercised a very *profound influence* upon his dear little niece), was made King of the Belgians. He had just refused a similar offer from the Greeks and never had any reason to regret his choice. For the new kingdom proved to be a success. The mouth of the Scheldt remained in Dutch hands, but Antwerp became once more one of the most important harbours of western Europe.

The Great European Powers had officially proclaimed Belgium a 'neutral power.' But King Leopold (the son of the founder of the dynasty) was much too shrewd to have any confidence in such paper keep-off-the-grass signs. He worked hard to make his country something more than a third-rate little nation, existing merely by the grace of its richer neighbours. When a certain gendeman by the name of Henry Stanley returned from the heart of Africa, Leopold prevailed upon him to come to Brussels and out of this interview grew the International Association of die Congo, which in course of time was to make Belgium one of the largest colonial Powers of the modern world.

To-day the main problem before Belgium, with its magnificent geographic situation right in the heart of the most prosperous part of northern Europe, is no longer an economic one. It is a racial one. The Flemish majority is rapidly catching up with the French minority in the matter of general education and scientific and cultural development. It is clamouring for a share in the administration of the country from which it has been kept separated ever

since the founding of the independent kingdom. It insists upon absolute equality for both languages.

But I had better leave this subject. It puzzles me, and I fail to see why it should. The Flemings and the Walloons have a common racial origin and share almost twenty centuries of common history. Yet they live like cats and dogs. In the next chapter we shall meet the Swiss, who in various parts of their country speak four different languages, German, French, Italian, and Romansh (a strange Roman tongue surviving among the mountains of the Engadine), and they get along with each other without any real basic friction. There must be a reason for this difference, but I for one am willing to confess that it surpasses my understanding.

### Chapter XIII

### LUXEMBURG, THE HISTORICAL CURIOSITY

But ere I talk of Switzerland I ought to mention a curious little independent principality, the name of which would hardly be known if it had not played quite an important *role* during the first days of the World War, Luxemburg (the *lutzel* or 'little' burg) counts over one quarter of a million inhabitants, whose ancestors lived in this neighbourhood when it was still part of the Roman province of Gallia Belgica. It was however of considerable importance during the Middle Ages on account of the strength of the capital, which was supposed to be one of the impregnable fortresses of the world.

That fact and the jealousy between France and Prussia as to who should own it made the Congress of Vienna of 1815 give the tiny country status as a Grand Duchy of which the kings of the Netherlands should be the personal rulers to compensate them for the loss of their ancestral territories in Germany, and include it in the Germanic Confederation.

Twice during the nineteenth century the small duchy almost caused a war between Germany and France. In order to prevent further difficulties of that sort, the fortifications were finally dismantled, and Luxemburg was officially declared to be neutral territory—like Belgium.

When the war broke out, the Germans violated this neutrality, basing their decision to do so upon the geographical necessity of invading France by way of the flat plains of the north-east without trying the hopeless expedient of forcing the steep tea-cup barriers of the east. (See France.) Luxemburg remained in German hands until 1918. Even now the small duchy is not actually out of danger, for the soil contains a considerable amount of iron ore. But for the present the trade of the duchy is protected by an agreement with Belgium.

### Chapter XIV

SWITZERLAND, THE COUNTRY OF HIGH MOUNTAINS, EXCELLENT SCHOOLS, AND A UNIFIED PEOPLE WHO SPEAK FOUR DIFFERENT LANGUAGES

1 HE Swiss are apt to call their country the Helvetian Confederation, and a rather dowdy lady, called Helvetia, is apt to appear upon the coins and stamps of the twenty-two independent little republics whose representatives gather together at the capital city of Bern to discuss the affairs of the common fatherland.

Since the World War, when the greater part of the country (70% of the people speak German, 20% speak French, 6% speak Italian, and 1% speak Romansh) was more or less on the side of the Germans (although maintaining a most scrupulous neutrality), the image of a slightly idealized young hero by the name of William Tell has somewhat tended to replace Helvetia who, I am sorry to say, was beginning to look more and more like Britannia as she was depicted by the painters and sculptors of Regency England. This conflict of coin and stamp images (they are not restricted to Switzerland; almost any country has one of these queer problems) clearly shows the dual nature of the Swiss Republic. To the outside world, all this is of very little importance. Switzerland, to those of us who are not of Swiss origin, is merely the country of picturesque mountain-ranges, and it is of these that I shall speak in the present chapter.

The Alps, which stretch from the Mediterranean to the Adriatic, are little longer than Great Britain and contain about the same amount of territory. Sixteen thousand square miles of this land belong to Switzerland (Denmark is just about as large), and of these 16,000 square miles 12,000 are productive in some way because they are covered with forests or vineyards or small bits of pasture. Four thousand square miles are either covered by the

THE

water of the big lakes or form part of some picturesque precipice; and 700 square miles are covered by glaciers. As a result, Switzerland has only 250 inhabitants per square mile, while Belgium has 655, and Germany 347. But Norway has only 22 per square mile, and Sweden has 35, and the idea therefore that Switzerland is merely a sort of gigantic mountain resort, inhabited exclusively by hotel-keepers and their guests, is slightly erroneous. For Switzerland, aside from its dairy products, has turned the wide northern plateau between the Alps and the Jura into one of the most prosperous industrial countries of Europe, and it has been able to do so with the help of only a few raw materials. It has of course a superabundance of water-power, and furthermore it enjoys a very favourable position right in the heart of Europe, which makes it possible for the finished products of the Helvetian Confederation to slide quietly but continuously into at least a dozen surrounding countries.

In a previous chapter I tried to give you an idea of the origin of all such complicated masses of mountain-ridges as are represented by the Alps and the Pyrenees. I told you to take half a dozen clean handkerchiefs, unfold them and put them on top of each other and push them together and then watch the wrinkles and the creases and double-jointed circles and crumples that are the result of such a forcible concentration. The table on which you performed this geological experiment was the original base or core of granite (countless millions of years old) across which the younger layers folded themselves during subsequent millions of years, to become those queerly-shaped pinnacles which were given their present form and aspect by still other millions of years of wind and rain and snow and ice.

These enormous folds, from ten to twelve thousand feet above the plains, have gradually crumpled into a series of parallel ranges. But in the centre of the country (the village of Andermatt on the Gotthard Pass is the geographical centre of the country) they meet in the huge mountains (the so-called St Gotthard range) which send the Rhine on its course towards the North Sea, the Rhone on its way to the Mediterranean, and which also give birth to those mountain-rivers which feed the lakes of Thun, of

Lucerne, and Zurich in the north, and the famous Italian lakes in the south. And it is precisely in this neighbourhood of glaciers, and precipices, and valleys, so deep that they hardly ever see the rays of the sun, in this region of avalanches and impassable mountain streams, green with the chilly waters of a dozen melting glaciers, that the Swiss Republic took its origin.

It was, as not infrequently happens, a combination of practical




SWITZERLAND

politics with certain geographical peculiarities of the land which gave the Swiss a chance to make a bid for independence. For almost a thousand years the half-savage peasants of these inaccessible valleys had been left alone by all their more powerful neighbours. What was the use of hoisting the proud standard of empire when there was no plunder? At best one could deprive these wild men of a couple of cow-hides. But they were dangerous barbarians, with their aptitude for guerrilla warfare and their command of those uncomfortable boulders that came crashing down from the hillsides and would squash a suit of armour as if it

were a piece of parchment; and so the Swiss were treated as the Indians that lived behind the Alleghenies were treated by the original settlers of the Adantic coast—they were ignored.

But with the rising importance of the Papacy and the tremendous upward sweep of Italian commerce during and immediately after the Crusades, northern Europe felt a very real need of a more direct and convenient route from Germany to Italy than those



THE MOUNTAIN PASS

provided by the St Bernard Pass (which necessitated a long detour by way of Lyons and the entire Rhone valley, *via* the lake of Geneva) or the Brenner Pass, which meant that one had to cross the Habsburg domains with their almost unbearable tariff rates.

It was then that the peasants of the Cantons (the name for the independent little Swiss republics or districts) of Unterwalden, Uri, and Schwyz decided to combine and each spend a little money (Heaven knows, they did not have much) upon the road that led from the valley of the Rhine to the valley of the Ticino River.

They cut down certain parts of the rock. Whenever the rocks were too hard to be removed by means of pick-axes (try to make a mountain road without dynamite!) they made narrow wooden contraptions which they hung from the side of the mountain walls to negotiate difficult corners; and they built some primitive stone bridges across the Rhine, hitherto impassable except by pedestrians during the height of the summer. Part of the way they followed the road that had been traced by the engineers of Charlemagne, four centuries before, but had never been completed; and by the end of the thirteenth century a merchant with a caravan of packmules could travel from Basle to Milan by way of the St Gotthard Pass with a fair assurance that he would not lose more than two or three of his animals on account of broken legs and falling stones.

As early as the year 1331 we hear of the existence of a hospice on top of the Pass, and although it was not opened to carriages until 1820 it was soon one of the most popular routes for commerce between the south and the north.

Of course the good people of Unterwalden, Uri, and Schwyz allowed themselves to be paid a slight remuneration for all the trouble they had taken. This steady revenue, together with the impetus this international traffic gave to such cities as Lucerne and Zurich, gave these small peasant communities a new feeling of independence which no doubt had a great deal to do with their open defiance of the Habsburg family. The latter, curiously enough, were also originally of Swiss peasant stock, although they did not mention this in any of the genealogies which were preserved in their home castle of Habichtsburg (or Hawk's Nest) that stood near the spot where the river Aar flows into the Rhine.


I am sorry to be so prosaic, but it was the tangible revenue derived from a busily patronized Alpine trade-route rather than the bravery of a mythical William Tell which was responsible for the foundation of what afterwards developed into the modern Swiss Republic. That modern Swiss Republic is a highly interesting political experiment built firmly upon one of the most efficient elementary education systems of the world. The governmental machine runs so smoothly and so effectively that even Swiss

citizens have to think for a moment when you ask them suddenly who happens to be their President. For their country is run by a Bundesrat—a sort of Board of Managers—composed of seven members, and every year they appoint a new President (usually the Vice-President of the previous year) and custom, though not law, provides that one year he shall belong to the German-speaking part of the country, the next year to the French-speaking part, and the third year to the Italian-speaking sub-division.

This President, however, bears no resemblance whatsoever to the President of the United States of America. He is merely the temporary chairman of a Federal Executive which expresses its will through the mouths of seven individual members. The President, apart from presiding over the meetings of the federal council, is Minister of Foreign Affairs, but his position is so inconspicuous that he has no official residence. When distinguished strangers have to be entertained, the party is given in the rooms of the Foreign Office, and even those parties bear more resemblance to a simple *Bierfest* in a little mountain village than to the semi-royal receptions of the French or American presidents.

The main details of the administration are too complicated to be mentioned here, but the visitor to Switzerland is constantly being reminded that somewhere or other an intelligent and honest person is constandy on the watch to see that things are being done and are being done both honestly and intelligently.

Take the matter of railway transport, to which, of course, are attached innumerable difficulties. The two main arteries that connect Italy with northern Europe run straight through the heart of the Swiss Alps. The Mont Cenis tunnel connects Paris with Turin (the ancient capital of the kingdom of Savoy) by way of Dijon and Lyons. And the Brenner line provides a direct communication between southern Germany and Vienna, but although it crosses the Alps it does not pass through any long tunnel. The Simplon line and the St Gotthard lines, however, are not only tunnel-borers but veritable mountain-climbers. The St Gotthard is the older of the two. It was begun in 1872 and finished ten years later. It took eight years to dig the tunnel, which is nine and a



THE CONQUEST OF THE BARRIERS

half miles long and reaches a height of almost 4000 feet. Even more interesting than the tunnel itself are the spiral tunnels between Wassen and Goeschenen. Since the valleys were so narrow that they offered no room for even a single track, the railway had to do its climbing through the heart of the mountains themselves. Besides these special tunnels there are fifty-nine other tunnels (several of them almost a mile long), nine large viaducts, and forty-eight bridges.

The second most important transalpine railway, that of the Simplon, offers us a direct route between Paris and Milan by way of Dijon, Lausanne, and the valley of the Rhone as far as Brieg. It was opened for traffic in 1906, exactly a century after Napoleon had finished his famous Simplon Pass road with its 250 big and 350 small bridges and its ten long tunnels, the greatest piece of road-building the world had ever seen. The Simplon railway, which was much easier to construct than that of the St Gotthard, follows the slowly ascending valley of the Rhone until it reaches a spot about 2000 feet high where the tunnel begins. This tunnel is twelve and a half miles long and provided with double tracks. So is the Lotschberg tunnel (nine miles long) which connects northern Switzerland with the Simplon railway and western Italy.

Although one of the narrowest of mountain-ranges, the so-called Pennine Alps, through which the Simplon railway runs, have a climate all their own. There are no fewer than twenty-one peaks of 12,000 feet or more within this small quadrangle, and 140 glaciers feed the turbulent streams, which have a most annoying habit of washing away railway bridges just a few minutes before the arrival of one of the big international express trains. That there never have been any wrecks on account of these aquatic surprise parties speaks highly for the efficiency of the Swiss railway men. But as I have said before, in this somewhat stiff and rather bureaucratic republic, nothing much is left to chance. Life is too difficult and too dangerous to encourage the amiable philosophy of 'muddling through/ Somewhere, somehow, some one is for ever watching, observing, paying attention.

That such a general tendency towards a "rather schoolmasterish

punctuality and efficiency does not make for artistic success is a well-known fact. In literature and the arts—painting, sculpture, or music—the Swiss have never produced anything that has travelled far beyond their own narrow confines. But then, the world is full of 'artistic 'nations, while only a few can boast of centuries of uninterrupted political and economic growth and development. And the system suits the average Swiss and his wife. What more should we ask?

### Chapter XV

### GERMANY, THE NATION THAT WAS FOUNDED TOO LATE

M ERELY for the sake of convenience I have divided the different countries of Europe into racial or cultural groups, and I have started my general discussion with those nations which still showed unmistakable evidences of having been Roman colonies ere they began an independent political existence.

It is true that Rome had also conquered the Balkans and that in one country at least (Rumania) the Latin language has survived as the national tongue. But the great Mongolian, Slavic, and Turkish invasions of the Middle Ages have so completely destroyed all evidence of Roman civilization in that part of the world that it would be decidedly erroneous to include the Balkan monarchies in the present discussion, wherefore I shall now bid farewell to the Mediterranean range-of-influence and proceed to that other form of civilization which was of Germanic origin and which came to be centred around the North Sea and the Atlantic Ocean.

There is (I have already told you that when I spoke of France) a vast semicircular plain which stretches all the way from the eastern Russian hills, where the Dnieper and the Dvina and the Neva and the Volga take their origin, to the Pyrenees. The southern part of that semicircle was brought under Roman control a very short time after the Germanic tribes began their mysterious migrations towards the west. The eastern part, even then, seems to have been occupied by those nomadic Slavic masses which replenished themselves just as rapidly as they were killed off, and which therefore, like the rabbits of Australia, were invincible. Thus the only part that was still available when the hungry Teutonic invaders appeared upon the scene was that big square which stretched from the Vistula on the east to the Rhine delta on

the west. The Baltic was its northern limit and in the south a long line of Roman block-houses reminded all newcomers that they were entering upon a forbidden territory.

The western part of this southern region was mountainous. First there were the Ardennes, the Rhine Highlands, and the Vosges, on the western bank of the river Rhine. Then, going from west to east, came the Black Forest, the Jura Mountains of Germany, the Erz (or Iron Ore) Mountains (present-day Bohemia), the Riesengebirge, and finally the Carpathians, which stretched almost as far as the Black Sea.

The rivers in this territory were forced to flow northward. In order of their appearance from west to east there was first the Rhine, the subject of innumerable songs and legends, the river over which people have fought and wept more copiously than over any other mountain stream. For the Rhine is really a very modest little river. The Amazon is over five times as long. The Mississippi and Missouri are six times its length, and even the Ohio, which Americans do not consider much of a river as rivers go, is five hundred miles longer. Then comes the Weser River, with the modern city of Bremen near its mouth. Then the Elbe, which has made Hamburg what it is to-day. Then the Oder, which gave rise to the city of Stettin, the export harbour for the products of the town of Berlin and its industrial hinterland. Finally there is the Weichsel or Vistula, with the city of Danzig, which is now a free state ruled by a commissioner appointed by the League of Nations.

Millions of years ago this northern territory was covered with glaciers. When they retreated they left behind them a large, stony waste, which towards the North Sea and the Baltic degenerated into a trackless morass. Gradually these northern marshes developed a fringe of sand dunes, and these dunes reach almost all the way from the Flemish coast to Konigsberg, the old Prussian capital near the Russian frontier. As soon as these dunes had developed, the marshes began to enjoy a certain protection from the tides of the ocean. That meant the beginning of vegetation, and as soon as the soil had been prepared for timber the forests appeared, those same forests which, converted into peat fields,

provided our ancestors with an unlimited supply of fairly good fuel

Both the North Sea and the Baltic, which are the northern and western frontiers of this plain, bear the name 'sea' as a courtesy title. They are really shallow ponds. The average depth of the North Sea is only sixty fathoms (a fathom is six feet) and its greatest depth is not more than 400 fathoms. The depth of the Baltic is seldom more than 100 fathoms. The average depth of the Atlantic, on the other hand, is 2170 fathoms, while that of the Pacific is 2240 fathoms. These figures show you that you had better think of the North Sea and the Baltic as submerged valleys. A slight elevation of the surface of the earth would once more turn them into dry land.

And now let us look at a map of the dry land of Germany. I mean the map as it is to-day and as it must have been more or less when human beings followed the retreating glaciers and settled down permanendy in this part of the old continent.

These early immigrants were savages. They lived by catching wild animals and by growing a little grain. But they were savages with a very decided sense of beauty, and as their own territory was poor in those metals which could be used for ornaments, they had to send abroad for their gold and silver.

The following statement may come as a mild shock to many of my readers, but original trade-routes were luxury routes. Many early contests between the races that inhabited different parts of the world were luxury contests. The Romans learned the main oudine of the geography of northern Europe from traders who had penetrated as far as the mysterious Baltic in search of amber, used for personal adornment by Romans, Celts, and Teutons of both *sexes*. The desire for that small, lustrous concretion, which is sometimes found inside the shell of an oyster, and with which women delight to attract attention to the pretty curves of their ears or the slenderness of their fingers, has been responsible for more voyages of discovery in the Pacific and in the Indian Ocean than any other cause, including the desire of many honest people to carry the Gospel unto the heathen.

The quest for ambergris, a substance found in the intestinal canals of sperm whales, and the result of what in plain English we would call a bilious attack on the part of the unfortunate whale, has driven more ships to the coasts of Brazil and Madagascar and the Moluccas than the search for herring or sardines or other forms of useful food. For ambergris could be used as a base for many perfumes that smelled deliciously of flowers and distant lands, whereas food was merely food and not half as interesting.

A change in fashions which made the women of the seventeenth century wear their corsets underneath their gowns and out of sight (twelve-course dinners were bad for the figure) was directly responsible for much of our knowledge of the Arctic. As soon as Paris had decided that hats should be adorned with aigrets, those hunters who went after the white herons to deprive them of their head plumes (regardless of the fact that this meant the extinction of one of the loveliest and noblest birds of all creation) penetrated further into southern lagoons than when they were merely in quest of their daily bread and butter.

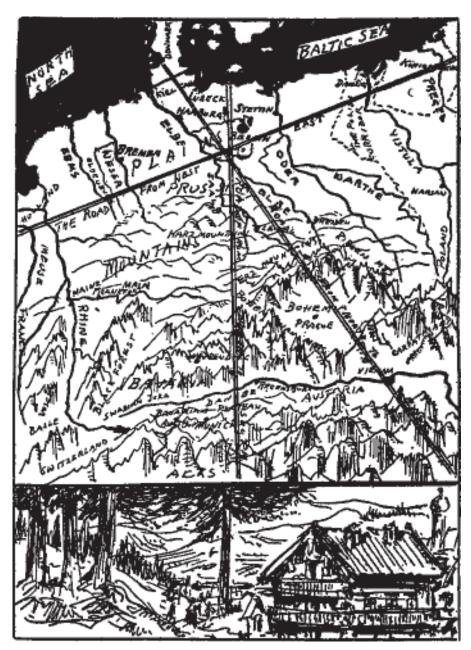
I might continue the list for almost a dozen more pages. Whatever was rare and therefore expensive has always been an object of desire to those who, by a wasteful demonstration of their riches, hoped to impress their less fortunate neighbours. Ever since the beginning of history, luxury rather than necessity has been the real pioneer of progress along the lines of exploration. And when we study the map of prehistoric Germany carefully we can still trace the old luxury routes, for in the main they are the same as those of medieval and modern times.

Take the conditions some three thousand years ago. The mountain-ridges of the south, the Harz, the Erz Mountains, and the Riesengebirge, were situated hundreds of miles away from the sea. The plain that stretched northward towards the North Sea and the Baltic had long since changed from marshland into dry land and was now thickly covered with forests. And Man, following in the wake of the glaciers, which had now retreated in the general direction of Scandinavia and Finland, had claimed this entire wilderness as his own. Among the hills of the south, **the** 

tribes which inhabited the valleys had found that it paid them to cut down their trees and sell them to the Romans who had occupied strategic positions along the Rhine and the Danube. For the rest, few of these early Teuton nomads and tarmers had ever seen a Roman. One Roman expedition had tried to penetrate to the heart of their country, had been ambushed in a dark and waterlogged valley and slaughtered to a man, so that die experiment was not tried again. That did not mean however that northern Germany was completely cut off from all contact with the rest of the world.

The great prehistoric trade-route from west to east, from die Iberian peninsula to the plains of Russia, followed the line from the Pyrenees to Paris, through the gaps of Poitiers and Tours, which I described in the chapter on France. It then skirted the Ardennes, and from there followed the outskirts of the central European highlands until it reached the northern lowlands now occupied by the United Soviet Republics of Russia. On its course eastward this road was of course obliged to cross a great many rivers, and it did this wherever it could find a convenient shallow place. Just as the city of Rome grew out of a ford across the Tiber, so a number of the earliest cities of northern Germany were but the continuation of prehistoric and early historic setdements which were situated on the exact spot where to-day we would find a petrol pump and a general store. Hanover and Berlin and Magdeburg and Breslau had all of them got their start that way. Leipzig, although originally it was a village in the heart of Slavic lands, was also of commercial origin, for it was there that the mineral products from the Saxon mountains, such as silver and lead and copper and iron, were assembled before they were sent down the rivers and sold to the merchants patronizing the great European highways from east to west.

Of course, once this road reached the Rhine, water traffic began to compete seriously with the caravans used for the long overland haul. Water traffic has always been much cheaper and much more convenient than land traffic, and long before Caesar caught his first glimpse of the Rhine there must have been rafts used to carry merchandise from Strassburg (where the Rhine connected with



GERMANY

the hinterland of Franconia, Bavaria, and Wurttemberg) to Cologne (I use the modern names) and thence to the marshes of the Low Countries and eventually to Britain.

Berlin, situated on a river where the routes from west to east and from north-west to south-east (from Paris to Petrograd and from Hamburg to Constantinople in modern terms) happened to meet, was bound to become important. But its population remained small until the nineteenth century, when science and industry improved the waterways, and built the railways.

Throughout the Middle Ages Germany consisted of a large number of semi-independent states, but until three hundred years ago there was nothing to indicate that some day this western part of the great European plain would develop into a leading nation of the world. Curiously enough the modern Germany grew almost directly out of the failure of the Crusading Movement. When it became certain that no new territory was to be conquered in western Asia (the Mohammedans had proved more than a match for the Christians) the disinherited classes of Europe began to look for other sources of agricultural wealth. Quite naturally they thought at once of the opportunities offered by the Slavic lands situated just across the Oder and the Vistula, which were inhabited by the wild and heathenish Prussians. One of the old crusading orders, the Teutonic Order, moved, lock, stock, and barrel, from Palestine to east Prussia and transferred its business centre from Acre in Galilea to Marienburg, thirty miles south of Danzig, For two hundred years these knights fought the Slavs and settled the farms of their victims with imported nobles and peasants from the west. In the year 1410 they suffered a terrific defeat at the hands of the Poles in the batde of Tannenberg, the same place where in 1914 Hindenburg annihilated the Russian armies. But somehow or other the order survived even this blow, and when the Reformation occurred they were still a body of considerable importance.

It so happened that at that time the order was ruled by a member of the Hohenzollern family. This particular Grand Master not only joined the Protestant cause but, on the advice of Martin Luther, he declared himself hereditary Duke of Prussia, with Konigsberg on the Gulf of Danzig as his capital Early in the seventeenth century this duchy was acquired by another branch of the industrious and shrewd Hohenzollern tribe, which ever since the middle of the fifteenth century had been administering the sandy wastes of Brandenburg. A hundred years afterwards (in 1710, to be precise) these Brandenburg upstarts felt themselves strong enough to aspire to something better than the rank of a mere 'prince elector,' and they began an agitation to get themselves recognized as kings.

The emperor of the Holy Roman Empire was willing. Dog as a rule does not eat dog, and the Habsburgs were glad to render some small service to their good friends the Hohenzollerns. Weren't they both members of the same club? In 1871, the seventh Hohenzollern King of Prussia became the first Emperor of a United Germany. Forty-seven years later, the ninth King of Prussia and the third Emperor of modern Germany was forced to leave his throne and his country, and that was the end of a vast holding company which began as a bankrupt remnant of crusading orders and finished as the strongest and most efficient power of the great age of industrialism and capitalism.

But we might as well be honest about it and confess that those ex-Tyrolean mountaineers were an astonishingly capable sort of men, or at least were clever enough to surround themselves with servants of extraordinary ability. For remember that their original territories had possessed no natural wealth of any sort. Prussia had ever been a land of farms and forests and sand and marshes. She did not produce a single article that she could export—the only means whereby she might get a favourable balance of trade.

There was a slight change for the better when a German discovered a way by which sugar could be extracted from beets. But since cane sugar was still infinitely cheaper than beet-sugar, and could be imported by the ship-load from the West Indies, all this meant very little money in the pockets of either Prussians or Brandenburgians. But when the Emperor Napoleon, after haying lost his navy in the battle of Trafalgar, decided to destroy England by means of an 'inverted blockade,' there arose a sudden but very steady demand for the Prussian beet-sugar. At about the same

time, German chemists established the value of potash, and since Prussia had large potash deposits, the country could at last begin to work a little for the foreign market.

The Hohenzollerns, however, were always lucky. After the defeat of Napoleon, Prussia acquired the Rhine region. It was of no particular value until the industrial revolution put a premium upon the possession of coal and iron. Quite unexpectedly Prussia found herself possessed of some of the richest ore and coal fields of the entire world. And then at last the hard school of poverty of the previous five hundred years began to bear fruit. Poverty had already taught the Germans to be diorough and thrifty. It now showed them how to over-manufacture and under-sell all other nations. And when there was no longer room enough on land for the rapidly increasing number of little Teutons, they took to the sea, and within less than half a century they were among the leaders of the countries which derive their revenue from the carrying trade.

Hamburg and Bremen, which had been of considerable importance, were called back to life, and seriously threatened the claim to exclusive eminence of London and the other British ports. A large ship canal was dug from the Baltic to the North Sea, the so-called Kiel Canal, which was opened in 1895. Canals also connected the Rhine and the Weser and the Oder and the Vistula and the Main and the Danube, providing a direct aquatic route between the North Sea and the Black Sea, and Berlin was given access to the Baltic by means of a canal that ran from the capital to the Oder River and Stettin.

Whatever human ingenuity could do to assure the majority of the people a fairly decent living wage was done, and before the Great War, the average German peasant and working man, while by no means rich, and accustomed to very strict discipline, was probably better housed and better fed and in a general way better protected against accidents and old age than any other group of people belonging to the same class anywhere else.

How all this was sacrificed in the unfortunate outcome of the ..Great War is a very sad story which does not belong to this book. But as a result of her defeat Germany lost the rich industrial

districts of Alsace and Lorraine that she had taken from the French nearly fifty years previously. She lost all her colonies, her commercial navy, and part of the province of Schleswig-Holstein which she had taken from the Danes after the war of 1864. Several thousand miles of former Polish territory (but thoroughly Germanized by then) were once again separated from Prussia and returned to Poland, while a broad strip of land, following the course of the Vistula and running from Thorn to Gdynia and the Baltic, was put under Polish suzerainty, that this country might enjoy direct access to the open sea. Part of Silesia, which Frederick the Great had taken from Austria in the eighteenth century, remained in German hands. But the more valuable mineral deposits were given to Poland, although the textile interests stayed under German control.

For the rest, Germany was stripped of everything she had acquired during the previous fifty years, and her colonies in Asia and Africa were divided among other nations which had already more than their share and no surplus population with which to settle them.

Politically speaking, the Treaty of Versailles may have been an excellent document. From the point of view of applied geography, it makes one despair of the future of Europe. I am afraid that those sceptical neutrals who wanted to present Lloyd George and the late Monsieur Clemenceau with a handbook on elementary geography were not so very far wrong.

### Chapter XVI

#### AUSTRIA, THE COUNTRY THAT WAS AN EMPIRE

1 HE present Republic of Austria has 6,500,000 inhabitants, and 2,000,000 of these live in the capital city of Vienna. As a result of this extraordinary arrangement the country is top-heavy, and the marvellous old town on the Danube (which river is a muddy grey and not at all as blue as the famous waltz might make you expect) is slowly degenerating into a dead city where disheartened old men and women wander aimlessly among the ruins of dieir former glory, while members of the younger generation have fled abroad to start a new existence amid happier surroundings, or have committed suicide because life at home was intolerable. Within another hundred years the gay city of Vienna (one of the few cities where the people seemed to be really happy, if often in a sort of childish and careless way), that old, important centre of science and medicine and the arts, will have become a second Venice. From being a capital of an empire containing more than 50,000,000 people it has become a mere village, dependent upon the tourist traffic and what little importance it retains as a port of call for the boats that carry the products of Bohemia and Bavaria to Rumania and to the Black Sea.

At present the geography of the ancient Danube monarchy (this name, by which Austria was formerly known, expressed the true nature of the country about as well as anything could do) is extremely complicated, for it has been hacked to pieces in such an arbitrary fashion as to be almost unrecognizable. But the former dual monarchy of Austria-Hungary was a perfect example of how natural conditions will influence the formation of strong centralized States. Forget all about frontiers for a moment and look at lhe map of this region, which was situated almost in the very heart of the European continent, as far away from the toe of

Italy's foot as from the nose of the Danish peninsula. It was really an immense circle of flat lands and rolling territory, entirely surrounded by high mountain-ranges. On the west there were the Alps of Switzerland and the Tyrol. In the north were the Erz Mountains and the Riesengebirge (the Giant Mountains) of Bohemia, and the Carpathians, which formed a semicircle sheltering the Hungarian Puszta (or steppe) against invasions from the side of the Slavic plains. The Danube separated the Carpathians and their southern part, the so-called Transylvanian Alps, from the Balkan Mountains, and the Dinaric Alps were the barrier that protected the plains from the winds of the Adriatic Sea.

The people who founded this State had very imperfect maps, and their theoretical knowledge of geography was quite negligible. But just as the pioneers who conquered the Western United States followed certain definite tracks and routes without having consciously studied an outline of the road that carried them to their final destination, so did those medieval conquerors accumulate their vast holdings by merely doing what was <sup>1</sup> immediately practicable' without bothering themselves about the theoretical side of the problem. Such things took care of themselves. Nature provided them with certain unavoidable 'consequences' and Man, whenever he is wise, quietly obeys her commands.

During the first thousand years of our era, the great Hungarian plain was a veritable no-man's-land, invaded by the tribes who followed the course of the Danube on their way from the Black Sea to the west, and who were without any settled form of government. Charlemagne, during his life-long warfare upon the Slavic people from the east, founded a small' mark' or frontier post, as we would call it, which, being the eastern mark or *Oester Reich* (the same word as' Austria'), gave birth to the principality that eventually was to dominate that part of the world. Although at times overrun by the Hungarians and the Turks the little mark, firmly handled and efficiency administered, first by the Babenberg family and afterwards by the Habsburgs, our Swiss friends whom I mentioned a few pages ago, always came out on top. Eventually these rulers of a petty frontier State even managed to get themselves elected as Emperors of that Holy Roman Empire which was

neither Roman nor Holy nor an Empire, but merely a loose federation of all the different German-speaking races. They held this title until the year 1806 when Napoleon threw it on the scrapheap because he intended to put an imperial crown on his own brow.

But even thereafter these not over-brilliant but tenacious Habsburgs managed to keep a finger—and a most important finger—in the German pie, until finally in 1866 Prussia pushed them back across their own mountains and bade them stay where they belonged.

To-day the old Eastern Mark, reduced to the rank of a seventh-rate nation, torn by internal strife and without any hope for a better future, consists, for the greater part, of that mountainous region which is but a continuation of the Swiss Alps, and which contains the remnants of those famous Tyrolean mountains which were handed over to Italy by the Treaty of Versailles on the ground that once upon a time they had been part of the ancient Roman Empire. This mountainous region contains two towns of some importance, Innsbruck, where the ancient route to Italy *via* the Brenner Pass crosses the river Inn, and where everything reminds one of the Middle Ages, and Salzburg, the birth-place of Mozart, which is one of the most beautiful cities of Europe and which tries to keep alive to-day by providing the world with a few musical and dieatrical performances.

Neither these mountains nor those of the Bohemian plateau in the north produce anything of any value. The same can be said of the so-called Viennese basin where the Romans founded an armed camp called Vindobona (or Vienna), a small settlement which gained some notoriety when the famous philosopher-emperor Marcus Aurelius died there in A.D. 180 after one of his many campaigns against the barbarians of die northern Germanic plains. The town, however, did not come into its own until ten centuries later, when the great migrations of the Middle Ages, commonly called the Crusades, made it the point of departure for those who tried to reach the Promised Land by following the Danube rather than by entrusting themselves to the profiteering ship-owners of Genoa and Venice.

In 1276 it became the residence of the Habsburg family and the

centre of their vast domains, which eventually included all the land between the mountain-ranges enumerated a few pages back. In the year 1485 the Hungarians captured the city. In 1529 and again in 1683 the Turks laid siege to it. But the town survived all these misadventures until the beginning of the eighteenth century, when it began to disintegrate as a result of a mistaken policy which entrusted every position of any importance in the monarchy to noblemen of strictly Germanic origin. Too much power is a hard test for all people, and the amiable Austrian knights were no exception. They ceased to be merely amiable and became feeble and weak.

In the old dual monarchy, 47% of the people were of Slavic origin and only 25% (or one-quarter) were Germans, while the rest consisted of Hungarians (19%) and Rumanians (7%) with about 600,000 Italians (1.5%), and about 100,000 Gypsies who stuck pretty closely to Hungary where they were treated more or less like respectable citizens.

The heavy thumping administered by Napoleon to his dear father-in-law, the Emperor of Austria, was not without its effects upon the economic and political life of the Austrian Empire, but right up to the outbreak of the Great War Vienna remained the most brilliant, the most socially stand-offish capital in Europe. This was the Vienna of the Blue Danube waltz, the charming city where you were sure of having a good time among delightful people—if you could point to a sufficient number of hferaldic quarterings on your family shield! It was all very artificial and out-of-date; but the merchants and the manufacturers made their profits out of the obsolete system, and musicians, actors, artists, and architects found Viennese life much to their liking.

Then came the War—and " Good-bye to all that! "

The country now called Austria bears practically no resemblance to the empire of which it was the head until only a few years ago. Its future is entirely behind it. It is a State in name only. The refusal of the French to let it join the German Republic was the last straw.

It might just as well be put up for public sale. But who would want to buy it?

### Chapter XVII

# DENMARK, AN OBJECT-LESSON WHICH SHOWS THAT A SMALL COUNTRY MAY ENJOY CERTAIN ADVANTAGES OVER LARGE ONES

.DENMARK is such a tiny country, as modern nations go (it has only about three and a half million inhabitants, of whom 750,000 live in the capital and its suburbs), that we might well pass it by, if quantity rather than quality were of any real importance in the affairs of men. But as an example of what can be made out of indifferent material by the application of intelligence combined with a sensible ideal of life (that" moderation in all things" which the Greeks had proclaimed as the highest form of wisdom) Denmark, as well as the other Scandinavian countries, deserves special and most honourable mention.

For that country with its 16,000 square miles and its total lack of natural resources, armies, navies, mines, or mountains (at no point does the country rise above 600 feet) is worth a dozen other countries of infinitely greater size and more pretensions and militaristic ambitions which I could mention if I felt so inclined. The Danish people, entirely through their own efforts, have lowered the illiteracy percentage to zero, they have made themselves the second richest country per head of all Europe, and they have practically abolished both riches and poverty as they are known in the rest of the world, establishing instead a balance of average, moderate well-to-do-ness which is without an equal anywhere else.

Denmark, as one glance at the map will show you, is composed of a peninsula and a number of islands separated from each other by wide open sounds, across which the railway trains are carried on ferries. Its climate is exceedingly unpleasant. All winter long a strong eastern wind is apt to blow across her flat fields, bringing

cold showers of rain and forcing the Danes, like the Dutch with whom diey have so much in common, to spend a great deal of their time indoors, a circumstance which has contributed greatly to making them a heavy book-reading nation. In consequence thereof they are a singularly well-informed group of people who own more books per head than any other nation.

But die rain and the wind keep the pastures moist, and the grass grows and makes the cows fat, and as a result of all this Denmark alone is able to provide die world with thirty per cent of its butter. But whereas in most other countries the soil would be owned by rich and absentee landlords, the Danes, who are essentially democratic (in the social and economic rather than the \* political sense of the word), have never encouraged the development of those vast holdings which we have encountered in other countries.

There are to-day 150,000 independent farmers in Denmark who operate small farms, ranging from ten to a hundred acres, and there are only 20,000 farms larger than one hundred acres. The dairy products which are sent abroad are produced and prepared according to the most modern and scientific methods, as taught by the rural agricultural schools, which are merely a continuation of the free High School system spread all over the country. The buttermilk that is left over as a by-product of the butter manufacturing is used to feed the hogs, which in turn provide the British market with most of its bacon.

As this trade in butter and bacon is much more profitable than the cultivation of grain, the Danes are obliged to import their grain. They can do this, however, quite easily and cheaply, as Copenhagen is only two days by steamer from Danzig, and Danzig is the old export harbour for the vast granaries of Poland and Lithuania. Part of this grain is used for poultry-raising, and millions of eggs are sent each year to those same British Isles which for some mysterious reason have been satisfied until now to allow foreign farmers a free and open market.

In order to maintain what almost amounts to a monopoly in farm products, the Danes submit to a most rigorous State control of everything that leaves their country, thereby establishing for themselves such a reputation of absolute integrity that their trademark has come to be accepted as a guarantee of absolute purity.

Like all races of Teutonic origin, the Danes are incurable gamblers, and during the last few years their ventures in banking and in stock-market speculation have cost them a tidy sum of money. But the children and the cows and the hogs remained when the banks closed their doors, and now they are at work once more. The only difficulties they have got to fear have to do with the rapidly increasing state of bankruptcy of most of their neighbours, making such a simple dish as ham and eggs a luxury beyond the reach of the average man.

The towns on the mainland are of no importance. On the west coast of Judand (the name of the old peninsula from which so many of the original settlers of England came) lies Esbjerg, which is the main export harbour for the many agricultural products, and on the east coast lies Aarhus (the double A is pronounced OA in Danish), one of the oldest centres of Christianity in this part of the world where the people continued to worship their heroic pagan gods (their Odins and Thors and Baldurs) until only four centuries before the discovery of America.

The Little Belt (I believe there are plans now to build a bridge across it) separates Jutland from Fyen, the first of the big Baltic islands. In the centre of Fyen (cows, hogs, and children) lies the city of Odense (the place sacred to Odin) where Hans Christian Andersen was born, the son of a poor and sickly shoemaker but one of the greatest benefactors of mankind.

Then we cross the Great Belt and reach the island of Zealand, the heart of the old Danish Empire. Here at a wide bay, protected from the violence of the Baltic by the small island of Amager, the vegetable garden of the capital, lies the charming city of Copenhagen, the 'Merchants' Harbour ' of the Middle Ages.

During the ninth and tenth centuries, when the Danes ruled an empire which included England and Norway and parts of Sweden, Copenhagen was merely a fishing village, and Roskilde, about fifteen miles inland, was the royal residence from which those distant domains were administered; but to-day Roskilde is of no importance, while Copenhagen has gone on increasing in




DENMARK IN RELATION TO NORWAY AND SWEDEN

size and importance until now it provides entertainment for onefifth of the entire population of the country.

Copenhagen is a royal residence, and a few guards in very handsome uniforms present arms when the King goes swimming or fishing, or strolls forth to buy himself a packet of cigarettes. But you will look in vain for any other manifestations of military grandeur. This small country, which has done some of the hardest and bitterest fighting in the days gone by, and which even as recently as 1864 was able to hold its own against Prussia for quite a long time, voluntarily abolished its army and navy and has replaced them by a small corps of State police to enforce whatever neutrality will survive the next outbreak of a general European conflict.

That is about all there is to say of Denmark. The country peacefully goes its own way. The royal family keeps off the front page of the more sensational newspapers, and while few people have three overcoats, none go without, and while only a small percentage has a motor car, every man, woman, and child possesses at least a couple of bicycles, as you will know for yourself if you have ever tried to cross a street in a Danish city just before the hour\* for lunch.

In a world devoted to the worship of bigness Denmark does not play an important part. In a world devoted to the ideal of greatness it would occupy quite a considerable position. For if the greatest happiness of the greatest number of people is the ultimate goal to which all governments should aspire, Denmark has done more than enough to justify its continued existence as an independent nation.




THE DIKE

size and importance until now it provides entertainment for onefifth of the entire population of the country.

Copenhagen is a royal residence, and a few guards in very handsome uniforms present arms when the King goes swimming or fishing, or strolls forth to buy himself a packet of cigarettes. But you will look in vain for any other manifestations of military grandeur. This small country, which has done some of the hardest and bitterest fighting in the days gone by, and which even as recendy as 1864 wasable to hold its own against Prussia for quite a long time, voluntarily abolished its army and navy and has replaced them by a small corps of State police to enforce whatever neutrality will survive the next outbreak of a general European conflict.

That is about all there is to say of Denmark. The country peacefully goes its own way. The royal family keeps off the front page of the more sensational newspapers, and while few people have three overcoats, none go without, and while only a small percentage has a motor car, every man, woman, and child possesses at least a couple of bicycles, as you will know for yourself if you have ever tried to cross a street in a Danish city just before the hour\* for lunch.

In a world devoted to the worship of bigness Denmark does not play an important part. In a world devoted to the ideal of greatness it would occupy quite a considerable position. For if the greatest happiness of the greatest number of people is the ultimate goal to which all governments should aspire, Denmark has done more than enough to justify its continued existence as an independent nation.



THE NORTH SEA

### Chapter XV111

## ICELAND, AN INTERESTING POLITICAL LABORATORY IN THE ARCTIC OCEAN

TROM the days of her ancient imperial glory Denmark has retained a few scraps of land, including that sixth continent, Greenland, which seems to contain valuable mineral treasures (iron, zinc, and graphite) but which is so completely covered with glaciers (only about one-thirtieth of the whole of Greenland is free from ice) that it may never be of any value unless the axis of the earth shifts just a tiny little bit and allows Greenland once more to enjoy that tropical climate which must have prevailed there millions of years ago, as we are able to deduce from the presence of several large coalfields.

Her other colonies are the Faroe Islands (literally the Sheep Islands), which lie two hundred miles north-west of the Shedands and have a population of about 20,000 people and a capital city called Thorshavn, from where Hudson commenced his dash across the ocean which carried him to Manhattan. And then there is Iceland. The latter is a country of particular interest. Not only on account of its volcanic nature, which makes it a veritable store-house for all those queer phenomena we usually connect with the mysterious fires from old Vulcan's furnace, but also on account of its political development. It is the oldest republic of our planet with a record of self-government which began some ten centuries ago, and which with only a few short interruptions has lasted until to-day.

The first setders of the island were fugitives from Norway who found their way to this distant spot in the ninth century.

Although 5000 square miles out of the total of Iceland's 40,000 are perpetually covered with glaciers and snowfields, **and** less than one-hundredth of the island is really fit for purposes of agriculture,

G 19

living conditions there were so much more favourable than in the mother country that already by the beginning of the ninth century there were over 4000 homesteads inhabited by free and independent farmers. And these, continuing the habits of practically all early Germanic tribes, at once established a loose form of self-government. It consisted of an *Althing—a* gathering of the different local 'Things' or 'moots' (really the same word as our 'meeting'). This Aldiing met once a year during midsummer on a huge volcanic plain called the Thingvellir, and situated abour seven miles distant from Reykjavik, the present capital, which is only a hundred years old.

During the iirst two centuries of their independent existence the Icelanders developed enormous energy, composed some of the best sagas that have been written, discovered Greenland ana America (five centuries before Columbus), and made this northern island, where in the winter the days are only four hours long, a more important centre of civilization than the mother country itself.

But the curse of all Germanic races—an all-too-pronounced individualism which makes political or economic co-operation almost an impossibility—had accompanied the natives on their flight to the west. During the thirteenth century Iceland was conquered by the Norwegians, and when Norway became part of Denmark, Iceland followed suit. The Danes completely neglected the island, which henceforth was at the mercy of French and even Algerian pirates until all the old prosperity had disappeared, while the literature and architecture of the heathenish period lay forgotten and the ancient wooden buildings of nobles and fireedmen were being replaced by huts made out of peat.

Since the middle of last century, however, there has been a return of some of the old prosperity and with it a renewed demana for complete independence. To-day Iceland once more rules itself as it did eleven centuries ago, although outwardly still recognizing the, King of Denmark as its sovereign. The biggest city on the island, Reykjavik, has about 25,000 inhabitants and is the seat of a university. The total number of inhabitants does not exceed one hundred thousand, but they have an excellent literature of their

own. There are no villages but only isolated farms, where the children are taught, and taught well, by itinerant schoolmasters.

Altogether this is a most interesting little corner of the world. Like so many other small countries, it shows what can be done when intelligence is pitted against unfavourable outward circumstances. For Iceland surely is no earthly paradise. While the winters are not very cold, due to the presence of a branch of the



ICELAND

Gulf Stream, the summers are much too short to allow of the cultivation of grain or fruit. And Mien, it is for ever raining!

The twenty-nine volcanoes of which the most famous, Hekla, has been responsible for twenty-eight outbreaks during the period of which we have any historical record, have covered the island with vast tracts of lava, some of which are over a thousand square miles large. Earthquakes have upon occasion destroyed hundreds of farms, and enormous fissures or clefts, running often for miles across the solid sheet of lava, and sulphur springs and lakes of boiling mud make travel from one part of the island to another a somewhat complicated affair. The geysers, or hot-water gushers,

for which Iceland is so famous arc interesting rather than dangerous, for although one of these, the famous Big Geyser, sometimes spouts its boiling water as high as a hundred feet, their activity is steadily decreasing.

And yet people not only live in Iceland but want to go on living there. During the last sixty years more than 20,000 of them have moved to America, chiefly to Manitoba. But many of these emigrants have returned whence they came. It rains. And it is uncomfortable. But it is home.

### Chapter XIX

## THE SCANDINAVIAN PENINSULA, THE TERRITORY OCCUPIED BY THE KINGDOMS OF SWEDEN AND NORWAY

1 HE people of the Middle Ages, who lived in a happy world of fairy stories, knew exactly how the Scandinavian peninsula happened to have got its queer shape. After the good Lord had finished the work of creation, the Devil came along to see what He had been doing those seven long days He had been away from Heaven- When the Devil saw our planet in the first flush of its young loveliness he lost his temper, and got so terribly angry that he heaved a large rock at Mankind's new home. That rock landed in the Arctic Sea and became the Scandinavian peninsula. It was so barren and bleak that it seemed entirely unfit for life. But the good Lord remembered that a little bit of rich earth had been left behind when He got through fashioning the other continents. These remnants He then sprinkled across the mountains of Norway and Sweden. But of course there was not enough to go round, and that explains why the greater part of these two countries has always remained a home for trolls and gnomes and werewolves, because no human being could hope to make a living from such a poor soil.

Modern man also has a fairy story but it is a scientific one, based upon certain facts which he has been able to observe with his own eyes. According to geologists, the Scandinavian peninsula is merely the remnant of a very old and very large continent which long before the era of the coal forests had stretched from Europe all the way across the Arctic Ocean to America.

We know of course that the present arrangement of our continents is of very recent origin—that the continents seem to have been constantly on the move, like leaves floating on a pond,

and that several continents, now separated from each other by oceans and seas, were once upon a time a solid mass of land. When the continent of which Norway and Sweden had formed a part disappeared from view, only the easternmost ridge—the mountainranges of Scandinavia—remained above water. So did Iceland and the Faroe Islands and the Shedand Islands and Scotland. The rest now lies at the bottom of the Arctic Ocean. Some day the *roles* may be reversed. Then the Arctic Ocean will become dry land, and Sweden and Norway will be turned over to the whales and the little fishes.

The Norwegians do not seem to lose any sleep on account of this threat to their homeland. They have other things to worry them. The problem, for example, of keeping alive, which is by no means a simple one when you remember that in Norway less than four per cent, of the total area (only four thousand square miles) can be used for purposes of agriculture. Sweden is a little better off with ten per cent., but even that is not so very much.

There are of course certain compensations. One-half of Sweden is covered with woods and one-quarter of Norway is covered with pine and fir forests. These forests are slowly being cut down, but lumbering is not the devastating business it is in America. It is done in the most scientific way imaginable, for both the Swedes and the Norwegians know that their country will never be any good for ordinary agricultural pursuits. That is the fault of the glaciers, which once upon a time covered the whole of the peninsula from the North Cape down to Lindesnaes. These glaciers scraped the soil from the rocky hillsides as completely and efficiently as a dog licks a plate. Not only did they deprive the mountains of their hard-earned soil (it takes millions of years to make enough soil to cover such a vast stretch of land), but they carried it away with them and deposited it over that great northern plain of Europe of which I told you in the chapter about Germany.

The scouts who went ahead of the great Asiatic invasion of Europe of forty centuries ago must have known this. When at last they crossed the Baltic, they found Scandinavia inhabited by a few nomads of Finnish origin. It was easy enough to drive them back into the fastness of northern Lapland. But when that had been done, how could the new settlers hope to make a living?

There were several ways. In the first place, they could go out and fish. The endless bays and fjords, which were really nothing but deep grooves dug into the rocks by the glaciers trying to reach the ocean, gave the country a coastline almost six times as long as it would have been if the Norwegian coast had formed a straight line, as it does in Holland or Denmark. The Norwegians




THE BARREN SOIL OF THE MOUNTAINS

are still fishing. The Gulf Stream sees to it that all the harbours, even as far north as Hammerfest, remain open the whole year round. The nooks and crannies of the Lofoten Islands, on the brink of those cool, clean Arctic waters which the cod seems to prefer for breeding purposes, provide work for more than a hundred thousand fishermen and to an equal number of people engaged in the business of canning whatever the trawlers bring on shore.

In the second place, if they did not care to fish, they could turn pirates. All along the Norwegian coast there lies a row of islands and islets which account for seven per cent, of the country's surface and which are separated from each other by such a complicated system of narrows and sands and bights and straits that a steamer going from Stavanger to Vardo has got to carry two pilots, each of whom takes charge every six hours.

During the Middle Ages when there were no beacons and buoys

and lighthouses (Lindesnaes is die oldest lighthouse on the Norwegian coast, and even that is of comparatively recent date), no outsiders would come within a dozen miles of this dangerous coast. Although the story of the famous Maelstrom between two of the Lofoten Islands has been gready exaggerated, no inexperienced skipper would venture into this watery labyrinth without at least half a dozen natives to show him the way. Those pirates



NORWAY

therefore who made their own familiar fjord their base of operations knew that they had little to fear as soon as they were within sight of the home range of mountains, and they made very good use of this natural advantage. They improved their ships and their fighting technique until they could venture forth as far as England and Ireland and Holland. Once they had discovered the road to these -comparatively nearby places, they gradually lengthened their voyages until the people of France and of Spain and Italy and far-off Constantinople begaja. to feel uncomfortable whenever some returning merchantman reported that he had seen the dragon of a Viking ship somewhere in the neighbourhood.

During the early part of the ninth century they plundered

Paris not less than three times. They sailed up the river Rhine and got as far as Cologne and Mayence. As for England, Saxons and Danes fought each other for the possession of that country, as in later times nations have made war upon each other for a particularly desirable territory.

About the same time that Iceland was discovered Norsemen had founded the first Russian State, of which they themselves were to be the rulers for almost seven entire centuries. Still later, a plundering expedition of two hundred boats (small boats which could be carried overland whenever necessary) had travelled from the Baltic to the Black Sea, and had caused such consternation in Constantinople that the Emperor of the eastern Roman Empire had hastened to take these wild men into his service as a special bodyguard.

Entering the Mediterranean from the west, they had established themselves in Sicily and on the coasts of Spain and Italy and Africa, and had repeatedly rendered the most valuable services to the Papacy in its wars upon the rest of the world.

What has become of all this glory of the ancient Norse nation? All that remains to-day is a highly respectable little kingdom which catches and exports a lot of fish and engages in the carrying trade and fights bitter political quarrels about the language the people should speak—quarrels of which the world at large would never notice anything if the Norwegian authorities did not have the fatal habit of changing the names of their most important cities and railway stations about once every two or three years.

As for those cities of Norway, most of them are merely overgrown villages where everybody's dog knows everybody else's dog. Trondheim (formerly Nidaros) was the capital of the old Norwegian kingdom. It has an excellent harbour, and as soon as the Baltic is covered with ice Trondheim becomes the port from which a great deal of Swedish wood is shipped to the rest of the world.

The present capital, Oslo, is built near the ruins of a very old Norwegian settlement which had been burned down. It was built by the Danish King Christian IV and therefore called Christiania until the Norwegians decided to purge their language of all Danish souvenirs. Oslo is situated in the richest agricultural part of Norway at the head of the Oslofjord, which runs into the Skagerrak, the broad sound which separates Norway from Denmark, and which is really a branch of the Adantic Ocean.

Such cities as Stavanger or Aalesund or Christiansand only come



AND THE GULF STREAM DID IT

ALASKA HAS 590,000 SQ. MILES OF TERRITORY AND A POPULATION OF 60,000. NORWAY, SWEDEN, AND FINLAND WITH ONLY 430,000 SQ. MILES HAVE A POPULATION OF 12,000,000

to life when the whisde of the nine o'clock steamer blows. Bergen, the old Hansa setdement which looked after the commercial needs of the entire Norwegian coast, is now connected with Oslo by means of a railway. So is Trondheim with a branch road that leads to the Baltic coast of Sweden. Further north, well above the Arctic Circle, lies Narvik, the harbour for the Swedish iron ore from Lapland. Tromso and Hammerfest smell everlastingly of

fish. These names occur here because it rarely happens that one finds human beings living comfortably at latitude 70  $^{\circ}$ .

It is a strange land. It is a hard land, a land that has driven hundreds of thousands of its sons and daughters away from its shores, bidding them shift for themselves—a land that nevertheless has somehow or other managed to keep their love and loyalty. Take a boat some time if you have a chance and travel northward. Everywhere it is the same. Some godforsaken little village, clinging to a bit of grass, just enough for a single goat, and five or six houses and a few ramshackle boats and one steamer a week and people weeping because they see it again—because it is home—because it is their home—because it is part of their flesh and blood.

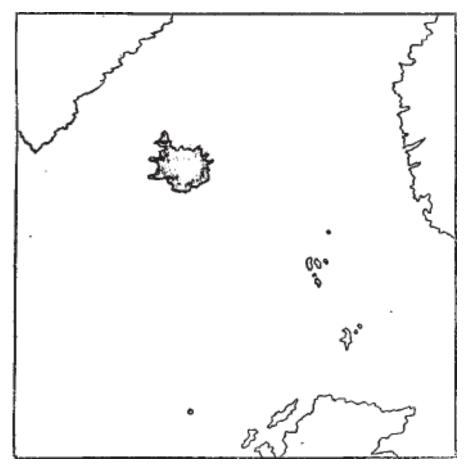
The International Brotherhood of Man is a noble dream.

It takes on queer aspects in Bodo or in Vardo, ten days away by steamer from nowhere.

Sweden, the other side of the mountain-range that remained after the great Arctic plateau had disappeared beneath the waves of the Atlantic, is a very different country from Norway. People often wonder why these two nations are separate. It would mean a great saving in the cost of administration if they could live together 'as one happy family. On paper such an arrangement appears eminently practicable. But the geographical background of the two countries makes it difficult. For whereas Norway on account of the Gulf Stream enjoys a mild climate with lots of rain and little snow (in Bergen, they say, the horses shy whenever they meet a man without an umbrella), Sweden has a continental climate, with long, cold winters and a heavy snowfall. Whereas Norway has deep fjords that penetrate for miles into the interior, Sweden has a low coast with few natural harbours, none of which has achieved the importance of Gothenburg on the Cattegat. And whereas Norway has no raw materials of its own, Sweden is possessed of some of the most valuable ore deposits of the world. The unfortunate absence of coal still forces Sweden to export a great deal of these ores to Great Britain, Germany, and France, but during the last twenty years the taming of many important waterfalls has made Sweden increasingly independent of coal, while the forests that cover such a great part of the kingdom

account for the enormously rich Swedish match trust and the farfamed Swedish paper factories.

The Swedes have unbounded trust in the potentialities of the human intellect. Her scientists are therefore given free scope, and as a result her chemists have discovered and developed a large



LOOK AT A MAP OF THE ARCTIC AND THIS IS ALL YOU SEE

number of by-products which are derived from the wood industry and which otherwise would have gone to waste, such as celluloid and artificial silk. But her agriculture, although much more highly developed than that of Norway, suffers from the unfavourable climatic conditions which are the result of being situated on the cold and exposed side of that high mountain-range which divides the Scandinavian peninsula so sharply into two halves.

Perhaps that is one of the reasons why the people are so fond of flowers. The winters are so very long and dark. Every Swedish home therefore tries to keep bright with flowers and evergreen shrubs.

In a great many other respects also Sweden is different from Norway. In Norway the feudal system of ancient times died out with the Black Death—that terrible plague of the late Middle Ages. In Sweden, on the other hand, the continued existence of large land-holding interests has allowed the country nobility to maintain itself up to the present time. And although the country is now being ruled by a socialist Government, Stockholm is still a city with an aristocratic background, in sharp contrast to Oslo and Copenhagen, where the utmost democratic simplicity is as rigidly maintained as courdy manners are practised in the Swedish capital.

Perhaps this development too is a direct result of Sweden's curious geographical position. For whereas Norway faces the Atlantic, Sweden is essentially a country that looks out upon an inland sea, and its entire economic well-being, together with its history, is interwoven with that of the Baltic.

As long as Scandinavia was still a half-settled wilderness, there was little to choose between the Norsemen of the western coast and those of the cast. To the outside they were all of them \* Norsemen,' and the famous old prayer "From the fury of the Norse, good Lord, deliver us," was chanted without specifying what particular sort of Norsemen the humble supplicants had in mind.

But after the tenth century there was a change. Then there arose a great and bitter civil warfare between the Swedes of the north, of Svealand, whose capital was situated on the Malar lake on which the modern capital of Stockholm is situated, and the Goths of the south or Gotaland. They were closely related, these two tribes, and worshipped their gods near the same shrine, the City of the Gods, which was built on the spot where the town of Upsala rises to-day, the oldest and most important university town of northern Europe. These quarrels, which lasted more than two centuries, greatly strengthened the position of the nobility while at the same time weakening that of the kings. During this period, too, Christianity had made its entrance into the Scandinavian peninsula,

and the clergy and the monasteries took the side of the nobles, until finally the Swedish monarchs became so weak that for a century and a half Sweden had to recognize the sovereignty of Denmark.

Europe had almost forgotten that Sweden existed when in the year 1520 the western world was shocked by the tale of one of the most ghastly and inexcusable murders that has disgraced the history of man. In that year King Christian II of Denmark had invited all the heads of the Swedish nobility to a great banquet a sort of love-feast which once and for all would settle all difficulties between the King and his beloved Swedish subjects. At the end of the festivities all the guests were seized and were either beheaded or drowned. Only one man of any importance escaped—fortunately for him he was abroad at the time. That was Gustavus, the son of a certain Erik Vasa, who perished along with the rest of King Christian's guests. On his way northward Gustavus received news of the massacre, and he returned to his native land. By starting a revolution among the ancient yeomen he finally forced the Danes to return to their own country, whereupon he himself was crowned King of Sweden.

That was the beginning of that extraordinary era of national and international adventure which not only made this small and poverty-stricken land the champion of the Protestant cause in Europe, but which turned Sweden into the last bulwark against the ever-increasing threat of a Slavic invasion. For the Russians, after centuries of oblivion, had at last gone on the war-path and had commenced that famous march to the sea which has perhaps not yet come to an end.

Sweden apparently was the only country which recognized the menace. During two whole centuries all her energies were concentrated upon one single purpose—to keep Russia within bounds and away from the Baltic. In the end, of course, Sweden was bound to lose. The struggle completely exhausted her exchequer, and it merely retarded the progress of the Russian steam-roller by a few decades. When it was over, Sweden, which had owned the greater part of the Baltic Sea coast, which had ruled Finland and Ingermanland (where Leningrad is to-day), Esthonia, Livland, and Pomerania, had been reduced to a kingdom of the second

rank, with an area of 173,000 square miles (nearly twice Great Britain) and a population slightly exceeding 6,000,000.

Half of this territory is still covered with forests, which in turn supply the timber needs of almost one half of the European continent. These trees are cut down in the winter and allowed to lie until after the beginning of spring. They are then dragged over the snow to the nearest river and are dumped into the gorge. When summer comes and the ice of the inland mountains begins to thaw, the rivers, turned into torrents, pick up the logs and carry them down into the valleys.

The same river which has thus far acted as a railway now becomes the source of power for the saw-mills, which collect the logs and turn them into anything desired, from a match-stick to a four-inch plank. By this time the Baltic has become free from ice, vessels can once more reach the different parts of the western coast, and the finished wood products, which thus far have cost very little, except for the wages of die lumbermen and the mill-hands, are now entrusted to the sailing-ships and steamships, which carry them to English and other foreign ports.

These vessels serve a twofold purpose. They would be obliged to return in ballast unless they could pick up some sort of return cargo. Often they are unable to charge much for these return cargoes, and as a result Sweden gets most of its imports at a very reasonable rate.

The same system is followed in handling the iron ore which is of such excellent quality that it is in high demand even in countries which have ore deposits of their own. As the country is nowhere wider than 250 miles, it is always comparatively easy to reach the coast. In northern Sweden, in Lapland near Kiruna, and Gallivara there are immense deposits of iron which Nature for some mysterious reason has planked down there right on the surface of the earth in the form of a couple of low mountains. In the summer the ore is taken to Lulea on the Gulf of Bothnia (the northern part of the Baltic) and in the winter, when Lulea is frozen fast, to Narvik in Norway\*, which, due to the North Atlantic Drift, remains open all the year round.

Not far from these iron deposits lies one of Sweden's highest

mountains, Kebnekaise (almost 7000 feet high), and there also stands one of the most important power houses of Europe. It is situated well within the Polar Circle, but since electricity seems to be indifferent about geographical latitudes, this station is able to run both the railways and the machinery of the surface mines at a very small cost.

The southern part of Sweden, which got a little of that soil scraped off by the glaciers of the north, is of course the most fertile part of the entire Scandinavian peninsula and therefore the most densely populated. It has a great many lakes. As a matter of fact, Sweden, next to Finland, is the 'lakiest' country in the world; 14,000 square miles of it are covered with water. By connecting these lakes with canals, the Swedes have provided that whole part of their country with cheap means of communication, which gready benefits not only the industrial centres like Norrkoping but also the harbours, of which Gothenburg and Malmo are the most important.

There are countries in which Man has submitted to the dictates of Nature until he has become her abject slave, and there are countries where Man has destroyed Nature so completely that he has lost all touch with that great living mother who for ever must remain the beginning and the end of all things. And finally there are those where Man and Nature have learned to understand and appreciate each other and have agreed to compromise for their mutual benefit. If you want an example of the last named, go north, young man, and visit the three Scandinavian nations.

### **Qhapter** XX

# THE NETHERLANDS, THE SWAMP ON THE BANKS OF THE NORTH SEA THAT BECAME AN EMPIRE

THE word 'Netherlands,' which is only used on very official occasions, means exactly what it implies, a combination of 'low' localities situated from two to sixteen feet below the level of the sea. A single good flood of prehistoric dimensions, and Amsterdam and Rotterdam and all the most important cities would disappear from the face of the earth.

But this apparent natural weakness of the country has also been the source of its greatest strength. For among these marshes along the banks of the North Sea it was not sufficient for Man to take hold of the country. Ere he could do that, he was obliged to create it, and in that uneven conflict between human ingenuity and the relentless forces of Nature, the Dutch people were triumphant. It taught them to be hard and watchful. In the sort of world in which we happen to live those qualities are not without merit.

When the Romans visited this distant and lonely part of Europe (which they did about fifty years before the beginning of our era), the entire region consisted of bogs and marshes, protected against the ravages of the North Sea by that slender row of sand dunes which stretched all the way from Belgium to Denmark. These dunes were interrupted at irregular intervals by a large number of rivers and rivulets. Most important among the rivers were the Rhine, the Meuse, and the Scheldt. Left entirely to their own devices and not hindered by any dikes, these three rivers did exacdy what they pleased, and every spring they altered their course and created islands where no islands had been before, and swept away vast tracts of land that had seemed as solid as the isle of Jersey. I am not exaggerating. Upon one memorable occasion in the

thirteenth century, seventy villages and almost a hundred thousand people disappeared in the course of a single night.

Compared to their Flemish neighbours who lived on solid ground, these early Hollanders lived a very miserable existence; but a mysterious change, either in the temperature of the water or the salt percentage of the Baltic, gave them their chance. One day, absolutely unexpectedly, the fish known as the herring moved from the Baltic into the North Sea. In an age when all the people of Europe were obliged to eat fish on Fridays and when fish as a staple diet of the human race was of much greater importance than it is to-day, this meant absolute ruin to a large number of Baltic cities and the sudden rise of a corresponding number of Dutch towns, which now began to supply southern Europe with that dried fish which then took the place of our tinned foods of to-day. Out of the herring fisheries came the grain trade, and out of the grain trade grew the commerce with the spice islands of India. There was nothing extraordinary in this. It was the normal development of a commercial State.

But when fate, regardless of all practical considerations, incorporated the Low Countries into the empire of the Habsburgs and decreed that a nation of lusty peasants and fishermen, without any of the graces of life, but tough-fisted and very practical-minded, should be administered by sour officials trained at the Court of an absolute monarch who dwelt somewhere in dignified loneliness among the bleak hills of his windswept Spanish castle-land, then there was bound to be trouble. That trouble expressed itself in a struggle for liberty which lasted eighty years and which ended with a complete victory for the inhabitants of the Low Countries.

The rulers of the newly-founded State, being practical men of affairs, believed sincerely in the principle of live and let live, especially when it meant a profit to them. They therefore offered their hospitality and their protection to Jews and Huguenots, who in less fortunate countries were being persecuted for their beliefs, religious or otherwise. Most of these refugees (with the exception of a small group of obscure English dissenters, who however did not stay very long) became loyal subjects of the country that had given them the chance to start upon a new and happier career. As

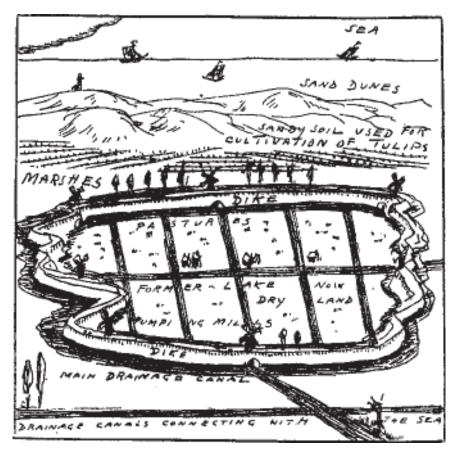
a rule their former masters had deprived them of all their liquid assets and had confiscated their savings. But they carried their old ability with them wherever they went, and they contributed most generously to the commercial and intellectual development of their adopted fatherland. And when the war of independence was over, a million people, living in little cities built on the bottom of some old lake or inland sea, boldly assumed the leadership of Europe and Asia and maintained that position for three generations.

Then they invested their money—bought themselves large country estates, foreign pictures (which are of course always so much better than those painted by the talent at home), and spent their days being respectable. They did their best to make their neighbours forget where the money had come from, and very soon the money forgot to come too. For nothing in this world can afford to stand still, least of all our human energy. And those who won't make an effort to hold what they have got will soon lose all, and that goes for ideas as well as for ducats.

The end came during the beginning of the nineteenth century. Napoleon, who knew only as much geography as he needed to win his batdes, claimed that since die Low Countries were merely a delta formed by three French rivers, the Rhine, the Meuse, and the Scheldt, the country belonged by right of geological descent to the empire of the French. A large *N* scrawled at the bottom of a piece of paper undid the work of three entire centuries. Holland became a vassal kingdom under a Bonaparte king.

In 1815 however the country regained its independence and went back to work. The colonial heritage, sixty-two times as large as the mother country, has allowed towns like Amsterdam and Rotterdam to maintain themselves quite successfully as centres for the distribution of Indian products. Holland has never been an industrial country. It has no raw materials, except a little coal of very indifferent quality in the extreme south-east. It is therefore not able to provide its own colonies with more than six per cent, of all their imports. But the development of the tea and coffee and rubber and quinine plantations in Java and Sumatra and the Moluccas and Borneo and the Celebes demands vast amounts of

capital. This fact is responsible for the leading position of the Amsterdam stock exchange, and the importance of Amsterdam as a place where people and nations go to borrow money, while the necessity of carrying all this merchandise to and from Europe




A POLDER

makes it possible for the Netherlands to remain eighth on the list of ship-owning nations.

The tonnage of the vessels used for the trade at home is higher than that of any other country. The country is honeycombed with convenient waterways, and the canal-boat is the most dangerous rival of the railway as it can be operated at a minimum of cost in a country where, until recendy, the time element did not play a very important part in the daily affairs of men, women, cows, horses, and dogs.

### THE NETHERLANDS

A great many of those canals are really drainage-ditches, for one quarter of the kingdom's territory is no land at all, in the usual sense of the word, but merely a piece of the bottom of the sea reclaimed from the fishes and the seals by endless labour and kept dry by artificial means and perpetual watchfulness. Since 1450 thousands of square miles of land have been added to the country



LOCKS

by the draining of marshes and by turning lakes into 'polders.' To make such a polder is really very easy if you know how. First, you build a dike round the piece of water you have doomed to destruction and on the outside of that dike you dig a wide and deep canal, which is connected with the nearest river into which it can pour its daily surplus by means of a complicated system of locks. When that has been done, you construct a few dozen windmills on the top of that big dike and furnish them with a pumping machine. The wind or a small engine will then do the rest. When all the water has been pumped out of the lake and has been pumped into the canal, you dig a number of parallel ditches across

your new polder and, provided you keep your pumping-mills and pumping-stations working, these canals will then take care of the necessary drainage.

Some of these polders are quite large and are inhabited by as many as twenty thousand people. If the Zuyder Zee ever gets dried up there will be room for at least a hundred thousand more. As fully one-quarter of the country consists of such polders, you will easily understand how it happens that the Dutch Department of Rivers, Canals, and Dikes disposes of more money every year than any of the other sub-divisions of the Government.

In strange contrast with the high fertility of this low part of the country, the higher regions of the east, where the central European plain met the sea before the formation of the big marshy delta of the Rhine and the Meuse and the Scheldt, is of very little use to anybody. For thousands of years it was an unloading station for the boulders and the pebbles of the northern European glaciers. In some ways the soil resembles diat of New England, only it is much more sandy and it gives the statistics of the Kingdom of the Netherlands that queer twist which allows a country with a density of population of 625 per square jnile (France has only 191, Russia 17) to carry a ballast of more than 25% of its total area as "territory which is essentially unproductive." (In France the percentage is less than fifteen, and in Germany less than nine.)

And this curiously sharp line of demarcation between east and west and fertile and infertile also accounts for the presence of the more important towns in a single small triangle right in the heart of the polder-land. Amsterdam, Haarlem, Leyden, The Hague, Delft, and Rotterdam are so close to each other as to form practically one large city, and they all lie close to the protecting bulwark of those famous sand dunes, at the foot of which the Dutch of three centuries ago began to cultivate and to perfect the pretty litde bulbs of a flower which their merchants had brought back from the Levant.

This flower was called in Turkish a *tulband*. The word meant a turban, from a fancied resemblance between the flower and the

headgear of a True Believer, and the Dutch changed it into *tulp*, whence the English tulip.

Any wheezy old motor car will carry you from one end of Holland to the other in a few hours. And yet, if we except Attica, this narrow strip of land between the Rhine, the North Sea, and the Zuyder Zee has probably contributed more to the sum total of our arts and sciences than any other region of similar diminutive proportions. Athens was a barren rock, and Holland was a waterlogged swamp. But they had two things in common when they suddenly leaped into faipe—an excellent geographic situation from the point of view of international commerce, and a superabundance of animal spirits and spiritual curiosity, left over from the days when they had been obliged to fight or perish. And out of these their glory was born.

## Chapter XXI

GREAT BRITAIN, AN ISLAND OFF THE DUTCH COAST WHICH IS RESPONSIBLE FOR THE HAPPINESS OF FULLY ONE-OUARTER OF THE HUMAN RACE

U NTIL a few years ago this chapter would have been entided "Great Britain and Ireland." Then man improved upon the handiwork of Nature and turned a geographical unit into two separate entities. And all the obedient scrivener can do is to follow suit and give each of the two countries a separate chapter. Any other course might lead to far-reaching complications, and I would hate to see the Irish Navy sail up the Hudson River to demand an apology for this "insufferable insult to the national pride of Saorstit Eireann."


Dinosaurs drew no maps, but the rocks remained behind to tell their story. And they are all there—the igneous rocks, volcanic products which got cooled off near the surface of the earth, and the granite, born under pressure, and the sedimentary rocks, slowly setding down along the bottoms of lakes and seas, and the metamorphic rocks, like slate and marble, which were really limestone and clay changed into more valuable materials by the subtle chemistry of the great depths.

They are all there, lying about in disordered profusion, like the furniture in a house struck by a cyclone. They provide us with a geological laboratory of rare interest. They may account for the fact that England has given the world so many first-rate geologists. It may of course be the other way round: because there were a great many excellent geologists, we learned more about the geological formation of England than of any other country. But that hardly seems likely. Swimming champions are usually found near the water and rarely in the heart of the Kalahari Desert.

And so the earth and rocks were there, and the geologists, the

men whose calling it was to study the surface of the earth, were there; and what did they tell each other about the origin of the land of their birth?

Try to forget the map of Europe as you have come to know it to-day. Imagine a world which has only recently emerged from below the surface of the sea, which is still rocking with the effort of creation. Picture to yourself vast continents rising high and bleak above the waters, rent asunder by eruptions that crush the rocks as a manhole explosion will split the pavement of a street.



THE ATLANTIC, IRELAND, ENGLAND, AND EUROPE

Meanwhile the forces of Nature's laboratory continue their patient labours. Incessandy the winds blow from the ocean, carrying billions of tons of moisture on their way from west to east, drenching the land and giving it moisture, covering it with a wide blanket of grass and ferns, arranging for the maintenance of shrubs and trees. Day and night, and night and day, and year after year, the tireless waves beat and pound and grind and file and crunch and rasp until the shores of the land wilt and crumble as the snow melts and crumbles before the rays of the insistent sun. And then suddenly the ice—the slow, merciless Wall of death that groaningly hoists itself across the steepest side of the highest mountain-ranges, that rumbles ponderously down the slopes of wide valleys, that fills deep gorges and narrow ravines with frozen water and pieces of rock from the wasted hilltops.

The sun shines—the rain rains—the ice cracks and creeps—the waves gnaw—the seasons follow each other, and when man at last makes his appearance this is what he finds. A long narrow strip of land, cut off from the rest of the world by a flooded valley

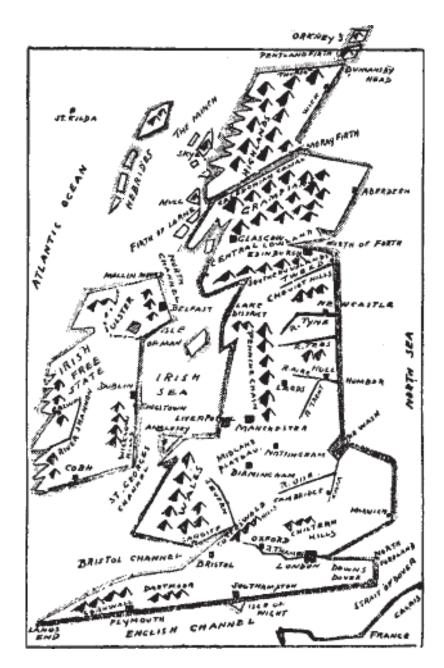
which reaches all the way from the Arctic to the Bay of Biscay, another high plateau rising well above the waves and separated from the narrow strip by an unruly and choppy sea—a few lonely rocks sticking out well above the surface of the sea, a perching place for gulls rather than a habitat for man.

That vaguely, very vaguely, was the way England came into being. Now let us look at the modern map and see what that shows us.

From the Shetland Islands to Land's End is the same distance as from Oslo in Norway to Prague in Bohemia. That means that Great Britain—*i.e.*, England, Scotland and Wales together—with 45,000,000 people, one of the most densely populated countries in the world, is situated between the same degrees of latitude as the peninsula of Kamchatka (opposite Alaska) which also runs from about 50° lat. to 60° lat., and where less than 7000 people just about manage to keep themselves from starving by living on an exclusive diet of fish.

On the east, England is bounded by the North Sea, which is really nothing but an old depression which has gradually filled with water. Again a single glimpse at the map will tell you more than a thousand words. To the south is France. Then we get something that looks like a trench across a road, the English Channel. Then the great central plain of England, widi London in the south-east corner of it. Then the high mountains of Wales. Another depression, the Irish Sea, the great central Irish plain, the hills of Ireland, a few lonely rocks further towards the west, rearing their tops above the shallow sea. Finally the rock of St Kilda (now uninhabited), and then suddenly down we go, down, down, down, for there the real ocean begins and the last of the vast European and Asiatic continent, both submerged and semisubmerged, comes to an end.

As for the different seas and bays and channels that surround England, I had better mention them in some detail. I have done my best not to clutter this book with unnecessary names which you would forget as soon as you had turned to the next page. But here we are on classical ground for this strange little country has influenced the life of every man, woman, and child on the entire



ENGLAND, SCOTLAND, AND IRELAND

planet for at least four centuries. That, however, has not been entirely a matter of chance or racial superiority. That the English have made the best of their opportunities is undoubtedly true. But Nature had given them a tremendous advantage when she placed their lovely land on the flank of the greatest amount of territory in the eastern hemisphere. If you want to realize what that means, think of poor Australia, isolated amid an endless expanse of water, left entirely to its own devices, with no large neighbours, with no chance of getting new ideas from anywhere.

Of course this happy position meant nothing so long as the Mediterranean was still the centre of civilization. Up to the end of the tenth century England was a slightly remote land, holding about the same position in men's minds as Iceland does to-day.

Three or four days of seasickness—that is what England meant to neighbours of the first ten centuries of our era—and remember, a Roman galley was even less comfortable than a seven-hundred-ton steamer from Leith to Reykjavik.

Gradually, however, the knowledge about these outskirts of civilization increased. The painted savages who lived in small round huts, sunk well into the ground and surrounded by a low earthen wall, were tamed by the Romans who, listening to their speech, came to the conclusion that they must belong to the same racial stock as the Celts of northern Gaul and who found them on the whole docile and willing to pay tribute without talking too much about their 'rights.' It was doubtful anyway whether they had any 'rights' to the soil they occupied, for it appeared almost certain that they were comparative newcomers and had taken the land away from an older race of invaders of whom the traces could be found here and there among the less accessible regions of the cast and west.

The Roman occupation of England lasted, roughly speaking, four centuries, almost as long as the time during which the white man has been the dominating race in America. Suddenly Rome recalled her foreign garrisons—all but a few regiments, which were left behind to guard the high wall which protected the plains of Britain from the invasions of the savages who dwelt

among the impassable mountain-ranges of Scotland, and to keep watch over the boundaries of Wales.

But presendy the regular supply ships failed to come from across the water. That meant that Gaul had been lost to the enemy. From that moment the Romans in England were cut off from the mother country and connexions were never re-established. A little later news appeared from the coastal towns that foreign ships had been seen off the mouth of the Humber and the Thames, and that villages in Durham and York and Norfolk and Suffolk and Essex had been attacked and plundered. The Romans had not fortified the east coast because it had not been necessary. But now some mysterious pressure (whether hunger or wanderlust or an enemy in the rear we shall never know), which had pushed the advance-guard of the Teutons across the Danube and through the mountain passes of the Balkans and the Alps, was urging raiding parties of Saxon pirates from Denmark and Holstein to the shores of Britain.

The Roman governors, the Roman garrisons, the Roman women and children who must have inhabited those charming villas of which we continue to find the remnants disappeared from view. They dissolved into space. Some of them were murdered by their own servants, and their women were married by kindhearted natives—a strange fate for a proud race of conquerors, but one that has overtaken more than one group of 'colonials' who neglected to take the last ship home.

Thereafter chaos—and groups of savage axe-men from Caledonia, industriously killing off their Celtic neighbours who had grown soft during the centuries when Rome had acted as the national and international policeman. Then the usual mistake made under such distressing circumstances—the bright idea that invariably spells ultimate disaster: "Let us call in a few strong men from somewhere else and hire them to do our fighting for us." The strong men came from the marshes and the plains between the Eider and the Elbe. They belonged to a tribe called the Saxons, which tells us nothing about their origin, for northern Germany was full of Saxons.

Why they should have become associated with the Angles is

another problem that will probably never be solved. The term 'Anglo-Saxon' was invented centuries after they had made their first appearance upon the English scene. 'Anglo-Saxon' is now a slogan: the' Anglo-Saxon blood '—the 'Anglo-Saxon traditions.' Well, one fairy story is as good as the next, and therefore if it makes people happy to think themselves superior to all other people, why not? But the historian must regretfully announce that the Angles as a racial unit are the little brothers of the Lost Tribes of Israel—they have often been mentioned in spurious chronicles of the past, but no one has been able with certainty to aver from whence they came. As for the Saxons, they were about on a par with the hordes of northern European emigrants to America one might have seen in the steerage of an ocean liner of thirty years ago. But they were strong. They worked and fought and played and plundered with equal zest. They were given five centuries in which to organize the land over which they now ruled, and during diat period they were able to force their own tongue upon the poor Celtic natives, who rapidly lost all recollection of the few Latin words they had picked up while working in the kitchen of some noble Roman lady. Then they in turn were thrown out of house and home by still another wave of Teuton immigrants.

In 1066 England became a Norman dependency, and for a third time the British Isles were forced to acknowledge a sovereign from over the seas. Soon, however, the tail was wagging the dog. The British colony proved to be a more profitable investment than the temporary motherland in France, and many Normans settled down in England for good.


England did not become a great commercial nation in the twinkling of an eye. But all through the feudal ages the forces were at work which made her into one. Though in theory both the barons and the bishops looked down on the merchants and affected to despise trade, in practice they did a good deal to foster commerce. The Plantagenet kings by giving charters to walled towns and by patronizing the London City Companies played their part. No doubt the fact that several of these spendthrift gendemen were only too glad to borrow money at high rates of interest from wealthy Lord Mayors and Aldermen had something to do with

their polite attitude! Owing to the heavy losses suffered by the old knighdy families in the Crusades and in the Hundred Years War many cadets, or younger sons, of such families were fain to bind themselves apprentices to London merchants. Foreign craftsmen, such as the Flemish weavers, were encouraged by Edward III to come and settle in his dominions, and Henry V, the victor of Agincourt, had very clear-cut notions about the importance to England of a strong navy and a big mercantile marine.

Yet all these things had probably less to do with England's rapid rise as a trading power than had the actions of anodier and a very different Henry, Henry VIII, him of the six wives. When Henry fell in love with Anne Boleyn, and divorced his Spanish gueen in order to marry her, he quarrelled with the Pope and with Spain. England had to learn to stand on her own legs. She had no friend either in Rome or in Madrid. Then there came a time when it looked as if Spain might pick up this little, grey-green, rainy land and all its stubborn, sturdy inhabitants, and put them in her pocket. But that was not to be. Elizabeth, Anne Boleyn's redhaired only daughter, came to the throne. Elizabeth's seamen sailed all the seas then known to man—they defied the Don in his strongholds in the New World, they opened up ocean-paths of profit and adventure, and they took a long step towards making their country what she afterwards became—the commercial mistress of the globe.

During two-thirds of the year over Britain the winds blew (and continue to blow) from the west, which meant rain. To-day agriculture, as I told you when we talked of the northern European States, is no longer as absolutely dependent upon Nature as it used to be a thousand or even a hundred years ago. We can't as yet make rain, but the chemical engineer has taught us how to overcome many difficulties which the contemporaries of Chaucer and Queen Bess accepted as acts of God against which there was neither remedy nor redress. There again the geological structure of the island proved a great boon to the landowners of the east. A cross-section of the British Isles shows that they resemble two or three books lying flat but which have slipped and remain sloping, with the back of one on the edge of the other, but tilted

much higher in the west dian in the east. It is a result of the fact, mentioned before, that Britain is part of a very old continent, that the oldest mountains which used to cover the east have been entirely worn away by water and wind, while the rock formations of the west, although very old, are still standing upright and won't be gone before another ten or fifteen million years. These mountains which occupy the territory called Wales (one of the last



THERE ARE MANY LIGHTHOUSES ON THE COASTS OF BRITAIN

strongholds of the original Celtic tongues) act as a fence to break the force of the Atlantic rainstorms ere they reach the lowlands of the east, and they temper their violence so successfully that the great eastern plain enjoys an almost ideal climate for the purpose of cultivating grain and breeding catde.


Since the invention of the steam-boat, which allows us to order our grain from the Argentine or Canada, and since the introduction of cold storage for the purpose of transporting frozen meats from one end of the world to the other, no nation, able to pay the price, is any longer dependent upon its own farms and fields for the purpose of feeding the home population. But until a hundred years ago, the owners of the food supply were also die masters of the world. Whenever they decided to lock the doors of their



IF THE ENGLISH CHANNEL SHOULD RUN DRY

224

much higher in the west than in the east It is a result of the fact, mentioned before, that Britain is part of a very old continent, that the oldest mountains which used to cover the east have been entirely worn away by water and wind, while the rock formations of the west, although very old, are still standing upright and won't be gone before another ten or fifteen million years. These mountains which occupy the territory called Wales (one of the last



THERE ARE MANY LIGHTHOUSES ON THE COASTS OF BRITAIN

strongholds of the original Celtic tongues) act as a fence to break the force of the Atlantic rainstorms ere they reach the lowlands of the east, and they temper their violence so successfully that the great eastern plain enjoys an almost ideal climate for the purpose of cultivating grain and breeding cattle.

Since the invention of the steam-boat, which allows us to order our grain from the Argentine or Canada, and since the introduction of cold storage for the purpose of transporting frozen meats from one end of the world to the other, no nation, able to pay the price, is any longer dependent upon its own farms and fields for the purpose of feeding the home population. But until a hundred years ago, the owners of the food supply were also the masters of the world. Whenever they decided to lock the doors of their



larder, millions of people died a slow death of starvation. The wide plain bounded by the English Channel in the south, the Severn in the west (the river that divides Wales from England and runs into the Bristol Channel), the Humber and Mersey in the north, and the North Sea in the east was therefore the most important part of the old England, for it produced the greatest amount of food.

Of course, when I speak of a 'plain,' I do not mean a plain in the American sense of the word. The great central English plain is no flat pancake like Kansas, but consists of a rolling landscape. The river Thames runs through the heart of it, The Thames takes its origin among the Cotswold hills, famous for their sheep and near the city of Bath, where ever since the days of the Romans the victims of British cookery have come together to partake of the hot calcium and sodium baths and fortify their constitutions by further slabs of underdone beef and half-drowned vegetables.

The Thames then flows between the Chiltern hills and the White Horse hills, provides the University of Oxford with a convenient water supply for its rowing experiments, and finally enters the lower Thames valley, situated between the low hills of the East Anglian Ridge and the North Downs, which would run all the way to France if the Strait of Dover had not eaten its way through this soft chalky substance in its laudable effort to connect the Atlantic with the North Sea.

It is on this river that the world's biggest town is situated. Like Rome and most other cities that go back to obscure and remote dates, the city of London was not an accident or the result of a sovereign's whim. It was situated where it stands to-day as a result of sheer economic necessity. In order to get from southern England to northern England without being dependent upon the proverbially bad 'goodwill' of the nefarious tribe of ferrymen, it was necessary to construct a bridge. And London arises at the exact spot where the river ceased to be navigable, but was not too wide to allow the engineers of twenty centuries ago to build something that would safely carry people and merchandise from one shore to the next without getting their feet wet.

When the Romans left, a great many things were changed in H

the British Isles, but London remained behind, and to-day, with more than 8,000,000 population, it covers an area five times as large as Babylon, the biggest city of antiquity, and four times as large as that of Paris.



ENGLAND ENJOYS THE ENORMOUS ADVANTAGE OF BEING SITUATED IN THE HEART OF THE LAND-MASSES OF OUR PLANET

The heart of London, the 'city,' is now merely a workshop. In 1800 it still had 130,000 inhabitants. The number has since shrunk to less than 14,000. But every day almost half a million people come down to the city to administer the billions of capital which England, out of her vast surplus wealth, has invested in foreign enterprises, and to supervise the distribution of those almost incredible quantities of colonial products which lie heaped up in

the storehouses stretching all the way from Tower Bridge to a distance of twenty miles below London Bridge.

As the Thames must remain open to traffic all the time, the only way to handle the shipping was by building docks and warehouses along both sides of the river. Americans who want to know what international commerce really means should visit these London docks. It will give them the feeling that New York is after all still some sort of a provincial village, a little too far removed from the main highways of trade. Eventually this may change; the centre of commerce seems to be moving westward. But London still is supreme in her knowledge of the technique of foreign trade, while New York is only beginning to learn the rudiments.

But I am digressing and must return for a moment to the English 'plain' of 1500. Its entire southern rim consisted of hills. In the extreme west lay Cornwall and Devon, similar in many ways to Brittany, from which it was separated by the English Channel. Cornwall is a curious land where the Celtic tongue maintained itself until two centuries ago, and where strange stone monuments, in all respects resembling those of Brittany, support the theory that once upon a time all these regions must have been inhabited by people of the same race. Cornwall, by the way, was the first part of England to be discovered by the sailors from the Mediterranean. The Phoenicians in their quest of lead and zinc and copper (remember that they flourished at the beginning of the metal age) used to come as far north as the Scilly Islands. There they met the savages from the fog-bound mainland and did their bartering.

Beyond Cornwall lies the Bristol Channel, the 'Wrong Channel' of the maps of the seventeenth century because skippers who returned from America were very apt to mistake it for the English Channel and were then shipwrecked among these treacherous waters where the tide may rise as high as forty feet.

North of the Bristol Channel lie the mountains of Wales. They were of no great importance to anybody until the discovery of their coal and iron beds and of the copper deposits of the nearby island of Anglesey which turned that part of the country into one of the richest industrial units of the entire kingdom. Cardiff, an

old Roman fort, is now one of the greatest coal centres of the world. It is connected with London by a railway which dives underneath the river Severn. This tunnel has gained almost as much feme in engineering circles as the bridge which connects the mainland of Wales with the island of Anglesey and the island of Holyhead, from where one starts for Kingstown, a port for the city of Dublin.

This ancient quadrangle of England, where every city and village is so hoary with age and history that I almost fear to mention their names lest I be tempted to make this a geography of England rather than of the whole world, has until this day remained the backbone of the landowning classes. In France, where large estates are not absolutely unknown but rather rare, there are ten times as many landowners as in this part of Britain. In Denmark the proportional difference is even greater. That this class of country squires has lost so much of its former importance is not due to any lack of virtue of their own but rather to that change in our economic life brought about by the invention of the steam-engine by James Watt. When that mathematically inclined instrument maker of the University of Glasgow began to play with his grandmother's tea-kettle, steam was still a plaything used to work a few slow and laborious pumps. When he died, steam ruled supreme, and land was no longer the main source of riches.

It was then, during the first forty years of the last century, that the centre of economic gravity, which since the beginning of history had lain in the south, moved northward to Lancashire, where steam set the cotton mills of Manchester a-spinning in the moist air, and to Yorkshire, where steam turned Leeds and Bradford into the woollen centres of the whole world, and made Sheffield the breeding-place for all those millions of tons of steel plates and girders which were needed to build the ships that must carry the finished products of the British Isles to the ends of the earth.

The upheaval caused by the substitution of steam for human muscles was the most formidable revolution mankind had experienced. The engines, of course, were not able to think for themselves, and they needed a certain number of human attendants to feed them and tend them and tell them when it was time to begin and to stop. In return for such very simple services, the farm hands were promised what to them seemed riches. The country people listened to the lure of the city. The cities grew by leaps and bounds, and within a remarkably short space of time eighty per cent, of the country population had moved to the towns. It was then that England accumulated that vast surplus wealth which will keep her going long after all her other assets shall have been exhausted.

Many people nowadays ask themselves whether that point has actually been reached. Time only will tell—time, meaning the next ten or twenty years. But it will be very interesting to see what happens.

#### **SCOTLAND**

The Romans knew of the existence of the Scots. Somewhere in the north, beyond the last line of imperial block-houses and the last of the Northumbrian hovels, there lay a land of inhospitable mountains inhabited by rough tribes of shepherds and sheepowners. They dwelt in almost legendary simplicity, counted descent through the mother, instead of through the father as the greater part of the world did, had no roads except a few trails almost too steep for a horse, and had resisted all efforts to civilize them with such ferocious violence that the best policy had seemed to be that of leaving them strictly alone. But as they were also formidable catde-thieves, and had a way of suddenly descending from their mountains to steal the sheep of the Cheviot hills and the cows of Cumberland, it was considered wise to protect these regions by building a high wall running all the way from the Tyne to the Solway.

This was done, and during the four centuries of Roman domination in England the Scots, with the exception of a few punitive expeditions, were rarely exposed to the blessings of civilization. They continued their old commercial relations with their Celtic cousins in Ireland, but their needs were few and they rarely came in contact with the rest of the world. Litde of the ancient Roman wall remains, but even to-day the Scots live very much a life of

their own, and they have been able to develop a culture of their own.

The fact that Scotland is such a dreadfully poor land may have helped them to retain their individuality. The greater part of their country is mountainous. Long before the appearance of man these mountains were as high as the Alps. Erosion (wina and rain) wore them gradually away, and great geological upheavals did the rest. Then came the ice, the same ice that covered Scandinavia, and the little bit of soil that had accumulated in the valleys was swept away by it. No wonder that only twenty per cent, of the population of Scotland can maintain themselves in the Highlands and Southern Uplands. The other eighty per cent, are gathered together in the Lowlands, a narrow strip of land, often not more than fifty miles wide, which runs from the Clyde in the west to the Firth of Forth in the east. In this valley, a wide rift between two mountain-ranges of volcanic origin (most of its casdes are built on the necks of extinct volcanoes), lie the two big Scottish cities, Edinburgh, the ancient capital, and Glasgow, the modern city of iron and coal and shipbuilding and manufacturing. These two are connected by a canal for barges. Another canal, the Caledonian, running from the Firth of Lome to the Moray Firth, allows small vessels to go directly from the Adantic to the North Sea without being obliged to navigate the difficult waters between John o' Groats and the Orkneys and Shedands, remnants of the big continent that reached from Ireland to the North Cape of Norway. But it is little used.

Despite the prosperity of Glasgow the country is far from rich, and the average Scottish peasant spends his days in frugal living. This has perhaps made him a little too 'careful' in spending his hard-earned pennies, but it has also taught him to depend entirely upon his own efforts, upon his own intellectual courage, regardless of what the rest of the human race may say.

The historical accident by which the throne of England passed at the death of Queen Elizabeth to her Scottish cousin James Stuart made Scodand a part of the English kingdom. Thereafter the Scots could enter England at will, and whenever that island proved too narrow for their ambitions they could roam across the

length and the breadth of its Empire. Their thrift and intelligence and their general lack of emotions made them ideally fit for leadership among the provinces in distant climes.

#### EIRE (IRELAND)

And now a different story, one of those inexplicable tragedies of human destiny in which a race possessed of unlimited mental possibilities turned its back upon the pursuit of the substance and wasted its strength upon a futile endeavour to grasp the shadow of lost causes.

Who was to blame? I don't know. Nobody knows. Geology? Hardly. Ireland, also a remnant of the great Arctic continent of prehistoric days, would have been much better off if during the period of readjustment the centre of the land had not sunk so deep below the mountainous ridges of the seaboard, giving the entire country the shape of a soup-plate and making it almost impossible for its few rivers to wend their way towards the sea without developing such a large number of curves as to render them practically unnavigable.


The climate? No, for it is not very different from that of England, only perhaps a trifle more moist and a little more foggy.

The geographic situation? Again the answer is no, for after the discovery of America Ireland was the nearest and the most conveniendy situated of all European countries to engage in commerce with the New World.

Then what? Once more I am afraid it was the incalculable human element which upset all prophecies, turned every natural advantage into a physical disability, victories into defeat, and courage into a sullen acceptance of a dreary and not very cheerful fate.

Has the atmosphere anything to do with it? We have all of us heard how dearly the Irish people love their fairy stories. Every Irish play and every Irish peasant tale mentions elves and werewolves and goblins and leprechauns and, truth to tell, in these prosaic days we sometimes get a little tired of their kobolds and pixies and all their whimsical relatives.

Wandering again, you will say. What, if you please, has all this got to do with geography? Nothing with the geography that restricts itself to the enumeration of mountains and rivers and cities and statistics concerning the export of coal and the import of woollens. But man is not merely a tummy in search of food. He has also got a mind and the gift of imagination. And there is something unnatural about this country called Ireland. When you



IRELAND

see other countries from a distance, you say to yourself, "There is a piece of land. It seems to be high or flat, brown or black or green. There are people there and they probably eat and drink, are all handsome or ugly, happy or miserable, and they live and die and are buried with or without the benefit of clergy."

But with Ireland it is different. Ireland has an air of otherworld-liness or rather un-worldliness. An air of solitude pervades the sky. The loneliness of the atmosphere becomes almost tangible. Whatever was true yesterday is now surrounded by doubt. What seemed so simple only a few hours before has suddenly become complicated. Just toward the west lies the deep abyss of the silent ocean. It is less mysterious than the land at your feet.

The Irish, conscious of their unhappy past, have blamed every-body and everything for that terrible fate which made them a subject race for a longer period than any other nation. But there must have been a quality in their own mental make-up, a subtle defect of perception, which allowed the uninterrupted continuation of conditions that were well-nigh unique in the annals of history. And this weakness, for all I know, may have grown out of that very soil for which they were ever ready to die but rarely prepared to live.

As soon as the Norman conquerors of England had put their recently acquired house more or less in order, they cast covetous glances across the Irish Sea which, like the North Sea, is really a submerged valley rather than a bona fide part of the ocean. Circumstances favoured their ambitious designs upon this rich island. The native chiefs were for ever quarrelling with each other. All efforts to turn the entire island into a single monarchy had failed. To the contemporaries of William the Conqueror, Ireland was "the trembling sod." The country was full of wide-eyed priests eager to bring the blessings of Christianity unto the heathen of all the world, but there were no roads, there were no bridges, there were no means of communication of any sort. All those litde elements that are of such tremendous importance in making ordinary daily life more agreeable and more harmonious had been conveniendy overlooked. The centre of the island, being so much lower than the border regions, was a bog and stayed a bog. For marshes have an unfortunate habit of refusing to drain themselves, and when the human soul is filled with poetry the human hand is apt to neglect washing the dishes.

The rulers of England and France, being mighty sovereigns, were on excellent terms with the powers that ruled the world at that time. When one of the warring Irish chieftains appealed to Henry II for aid against his more successful rivals (I have forgotten exactly how many there were of them at that moment), certain invisible wires were pulled in Rom?, and Pope Adrian IV obligingly signed a piece of parchment which granted unto his English Majesty the hereditary lordship over Ireland. A Norman army, composed of two hundred knights and less than a thousand

other troops, thereupon occupied Ireland and forced the feudal system upon a people who still dwelt amid the simple virtues and pleasures of a tribal system long since obsolete in the rest of the world. That was the beginning of a quarrel which officially at least did not end until only a few years ago, which even to-day may break into the front page news with the suddenness and the violence of a volcanic eruption.

For the Irish landscape, like the Irish soul, lent itself ideally to a warfare of murder and ambush, a conflict in which high ideals and low deeds of treachery got themselves so hopelessly intermixed that it looked as if nothing short of the complete extermination of the original natives could setde the problem. Alas, these are no idle words. Upon several occasions the conquerors tried the experiment of wholesale slaughter and deportation, followed by the confiscation of all the worldly goods for the benefit of the King and his henchmen. What Cromwell, for example, did to the Irish after suppressing the rebellion of 1650, when the Irish with their marvellous sense of the unreal and their great intuitive gift for doing the wrong things at the wrong moment, had taken the side of Charles I, is still in the memory of many who were born centuries after that foul crime. As a result of this attempt to setde the Irish question definitely and for all time, the population of the island was reduced to 800,000, and the rate of starvation (the rate of living had never been very high) was raised to such proportions that those who could beg, borrow, or steal the money necessary for a short sea voyage moved hastily to foreign shores. The others remained behind, nursing their grievances, tending their cemeteries, and living on a diet of potatoes and hope.

Geographically speaking, Ireland has always been part of northern Europe. Spiritually speaking, Ireland until very recently was situated somewhere in the heart of the Mediterranean. And even to-day, when the island has attained the rank of a Dominion and enjoys the same wide degree of self-government as Canada or Australia or South Africa, it continues to be a world apart. Instead of working for a united fatherland the people have divided themselves into two separate and mutually hostile parts. The southern and Catholic half, containing about 75% of the entire

population, enjoys the status of a "sovereign independent democratic state" and has retained Dublin as its capital. Northern Ireland, consisting of six counties, inhabited almost exclusively by the descendants of Protestant immigrants, remains a part of the United Kingdom, and continues to send its representatives to the Parliament in London.

For the first time in over a thousand years the fate of Ireland is in Irish hands. They now are at liberty to develop their ocean ports and turn Cork and Limerick and Galway into real harbours. They can experiment with those co-operative systems of agriculture which have proved such a success in Denmark. Their dairy products are able to compete on an equal basis with those of the rest of the world. As free and independent citizens they can at last play their part among the other nations of the world.

But can they forget their past sufficiently to prepare intelligently for the future?

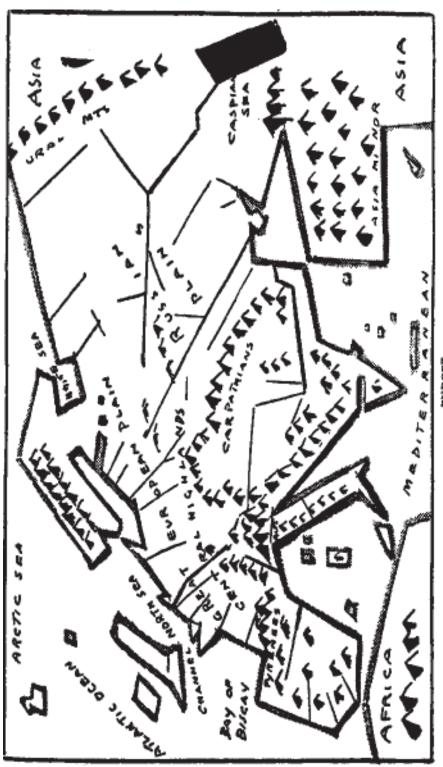
#### Chapter XX11

# RUSSIA, THE COUNTRY WHOSE GEOGRAPHICAL POSITION PREVENTED HER FROM FINDING OUT WHETHER SHE WAS PART OF EUROPE OR OF ASIA

RUSSIA occupies one-seventh of all the dry land of our planet, it is more than twice as large as the whole of Europe, and three times as large as the United States, and it has as many inhabitants as the four biggest countries of Europe combined.

The Russian State, more than any other country I can think of, is a product of its physical background. It has never been quite able to make up its mind whether it wanted to be a part of Europe or of Asia. These mixed emotions caused a conflict of civilizations, and this conflict of civilizations is responsible for the present condition of affairs. All of which I hope to make clear with the help of a very simple map.

But first let us try to answer the question, is Russia a European nation or an Asiatic one? For the sake of argument suppose that you belonged to the tribe of the Chukchi and were living on the shores of the Bering Strait and that you did not like the life you were leading (for which I would not blame you, for it is pretty poor pickings in that frozen corner of eastern Siberia) and suppose that you decided you would follow Horace Greeley's advice and go west. And suppose that you were not much of a mountaineer and decided to stick to the flat plains of your childhood days. Well, you could walk west for a couple of years without any hindrances except that you would be forced to swim a dozen very wide rivers. In the end you would of course find yourself face to face with the Ural Mountains. But these Ural Mountains, which on all maps are shown as the dividing line between Asia and Europe, are not really much of an obstacle, for the first Russian explorers who moved into Siberia (fugitives from justice, but elevated to the dignity of



EUROPE

explorers' as soon as they had found something valuable) carried their boats across the Urals.

After leaving the Urals, another trek of half a year or so would bring you to the Baltic. You would therefore have wandered from the Pacific to the Adantic (for the Baltic after all is merely a branch of the Atlantic) without ever having left fairly flat country. And all that country would have been part of a plain which covers almost one-third of Asia and one-half of Europe (for it connects with the great German plain which only stops when it reaches the North Sea) and which suffers from the tremendous physical disadvantage that it looks out only upon the Arctic Sea.

That was the curse of the old Russian Empire, which during hundreds of years spent most of its blood and treasure upon costly and useless efforts to reach 'warm water'; and it is one of the greatest handicaps of the U.S.S.R. (the Union of Soviet Socialist Republics, the political successors to the ancient and defunct house of Romanov) which is not unlike a structure consisting of eighty floors and eight thousand rooms, but with no other means of entrance or exit than two little windows connecting with the fire-escape of the third floor rear.

The Russian \* plain \* is forty times as large as France and one hundred and sixty times as large as England, and nearly three j times as big as Europe, and it contains one-seventh of all the land of our entire planet. Its main river, the Lena, is as long as the Congo. Its second bigesst fiver Ob, is as long as the Hwang-Ho. Of its lakes and inland seas, thTdaspian in the west is twice as large as Lakes Superior, Huron, Michigan, and Eric combined. The Aral Sea in the centre is four thousand square miles larger than Lake Huron, while the Baikal Lake in the east is the largest fresh-water basin of Eurasia.

The mountain peaks in the south, which cut this plain off from the rest of Asia, rise to a height which compares well with the highest summits of North America, for Mt McKinley in Alaska is 20,300 feet and Mt Elbruz in the Caucasus is 18,500 feet. The coldest spot on the surface of the earth is found in north-eastern Siberia, and the part of the plain that lies well within the Arctic

Circle is as large as France, England, Germany, and Spain together.

In every possible way this region encourages extremes. No wonder therefore that the character of the people who inhabit these steppes and tundras has been so very definitely influenced by their natural surroundings and that they think and act according to a system or pattern which would be considered grotesque in any



THE RUSSIAN LANDSCAPE

other part of the world. No wonder that after practising for centuries a most devout form of piety they suddenly oudawed God and banished Him and His name from the curriculum of their schools. No wonder that after submitting for hundreds of years to the rule of Tsars, whom they considered infallible and divinely inspired, they arose one day and destroyed their ruler, and thereupon accepted the tyranny of an impersonal economic doctrine which may promise to bring them great blessings in the future but which for the moment is as cruel and relentless and autocratic as any Tsar ever dared to be.

The Romans had apparently never heard of Russia. The Greeks who went to the Black Sea for their grain (do you remember the story of the Golden Fleece?) just as we do to-day had there encountered certain tribes of wild men whom they called the \* mare milkers ' and who, judging by a few pictures on vases that have come down to us, may well have been the ancestors of the modern Cossacks. But when the Russians made their definite appearance upon the horizon of history, they lived in the square formed by the Carpathian Mountains and the Dniester in the south, the Vistula in the west, and the Pripet marshes and the Dnieper in the north and east. To the north, in the Baltic plains, lived their cousins, the Lithuanians and the Letts and the Prussians, for the latter, who have given their name to the leading German power of modern times, were originally a Slavic tribe. To the east of them lived the Finns who are now restricted to the territory that lies between the Arctic, the White Sea, and the Baltic, and to the south there were Celts and Germans or a mixture of both.

A little later, when the Germanic tribes began their wanderings through central Europe, they found it convenient whenever they were in need of servants to raid the encampments of their northern neighbours. For these were a docile race and accepted whatever Fate brought them with a shrug of the shoulders and a silent "Well, such is life!"

These northern neighbours seem to have had a name which to the Greeks sounded something like "Sclaveni." The dealers in human flesh who raided the region of the Carpathians for their merchandise used to say that they had caught so many Slavs or slaves, until gradually the word 'slave' became a trade-name for all those unfortunate creatures who were the legal property of another. That those same Slavs or slaves should eventually have developed into the largest and most powerful centralized state of the modern world is one of the great jokes of history, but unfortunately the joke is on us. If our immediate ancestors had only been a little more far-sighted, we would never have found ourselves in our present predicament. As I shall try to explain to you in a very few words.

The Slavs lived peacefully in their little triangle. They bred

profusely. Soon they needed more la and. The road to the west was blocked by powerful German tribes, Rome and Byzantium closed

the gateways that led to the fleshpots of the Mediterranean. There only remained the east, and so eastward they flocked in search of further territory. They crossed the Dniester and the Dnieper and did not stop until they reached the Volga, the Big River, the mother of all rivers, as the Russian peasant calls it, because with its superabundant fish-supply it was able to feed hundreds of thousands of people.

This Volga, the longest of all European rivers, takes its origin far up in the north among the low hills of the central Russian plateau, those same hills which offered such splendid opportunities for the building of fortresses that most of the early Russian cities are to be found there. In order to reach the sea the Volga is obliged to skirt these mountains and to make a wide circle towards the east. It follows the outline of this ridge so carefully that the right bank is high and steep while the left bank is low and flat. The detour caused by the hills is considerable. In a straight line the distance from Tver, near where the Volga begins, to the Caspian Sea is only 1000 miles. But the road the river actually travels is 2300 miles long. As for the drainage or basin area of this biggest of all European rivers, the old Russian trade-route



it covers a territory as big as Germany, France, and England put together. But like everything else in Russia, this river must do something a little queer. The Volga is an eminendy navigable river (before the Great War it had a fleet of its own of 40,000 little boats), but when it reaches the city of Saratov it has descended to sea-level. The last hundreds of miles flow below sea-level. This, however, is not as impossible as it sounds. For the Caspian Sea into which it flows, situated in the midst of its salty desert, has shrunk so considerably that it now lies eighty-five feet below the level of the Mediterranean. Another million years and it Will rival the Dead Sea, which holds the record with 1310 feet below sea-level.

Incidentally it is the Volga which is supposed to be the mother of all the caviare we eat. I purposely use the expression 'is supposed to be' for very often the Volga is only the caviare's stepmother and the tunny-fish rather than the sturgeon has been responsible for that far-famed Russian delicacy.

Until the general introduction of the railways, rivers and oceans were the natural routes which men followed in search of trade or plunder. Cut off from the open sea by their Teutonic enemies of the west and their Byzantine competitors from the south, the Russians were forced to depend upon their rivers as soon as they were obliged to look for more free land. And the history of Russia from the year 600 until the present day is for ever connected with the two big rivers, one the Volga, which I have just mentioned, and the other the Dnieper. But of the two, the Dnieper was by far the more important, lbr it was part of the main road that led from the Baltic to the Black Sea, and that was undoubtedly as old as the caravan route that led through the great German plain. Please look at the map and try to follow me there.

Starting in the north we find that the Gulf of Finland is connected with Lake Ladoga by means of the Neva, the river on which Leningrad is situated. Then there is a small stream running due south from Lake Ladoga and which is known as the Volkhov, the connecting link between Lake Ladoga and Lake Ilmen. On the south side of Lake Ilmen we find the Lovat River. The

distance between the Lovat River and the Duna River is not very great, and the country is flat enough to allow people to use it as a portage. Once he had overcome this difficulty, the traveller from the north could then float leisurely down the Dnieper until he finally reached the Black Sea, a few miles west of the Crimean Peninsula.


Trade is no respecter of boundaries, and commerce is not veryf much interested in race. There were profits to be made by those who carried merchandise from the land of the Norsemen to that of the Byzantines, and that is why they came to establish themselves definitely in these parts of the world. During the first five or six hundred years of our era this was a trade-route, pure and simple, and it followed the depression between the hills of Galicia and Podolia (the outskirts of the Carpathians) on the one side and the central Russian plateau on the other.

But when this region got gradually filled up with Slavic immigrants, conditions changed. For then the trader became the political overlord and he ceased his endless wanderings and setded down to become the founder of a dynasty. The Russians, with all their brilliant qualities of mind, have never been very good administrators. They lack the more rigid mental precision of their Teutonic neighbours. Their soul is too full of doubt. Their mind is too often upon other things. And they are too fond of talk and speculation to be very good at a game that demands concentration and quick decisions. Hence the comparative ease with which a number of men were able to set themselves up as local potentates. Of course, at first their ambitions did not reach very far. But they needed a place to live in. And when they had built themselves a semi-royal residence, they needed homes for their retainers. That is the way most of the old Russian cities came into being.

Cities, however, especially when they are young and vigorous, arc apt to attract the attention of the outside world. Missionaries in Constantinople heard of this wonderful new opportunity to save souls. They paddled northward along the river Dnieper as the Norsemen had paddled southward several centuries before. They combined forces with the local rulers. The monastery became the annexe of the palace. The stage was set for the Russia of the

Romanovs. Kiev in the south and the rich commercial city of Novgorod the Great (no relation to Nijni-Novgorod, which is situated on the Volga where the Oka joins it) became so opulent and famous that even western Europe heard of their existence.

Meanwhile the patient peasants continued to increase their numbers as they had done during the last ten thousand years and, once more finding themselves in need of more farms, they burst



THE OLD RUSSIA

the bonds of their homeland, that fertile valley of the Ukraine, the richest granary of Europe, and they began to move into the central Russian plateau. As soon as they had reached the highest point, they followed the river that ran eastward. Very slowly (what is 'time' to the Russian peasant?) they crept down the valley of the Oka until at last they reached the Volga and founded another New-town or Novgorod; which was to command the plains that were to be theirs for all eternity.

But' all eternity,' in history at least, never seems to last so very long. For early in the thirteenth century the Great Disaster put a temporary check upon their ambitions. Through the wide gap that lay between the 'Ural Mountains and the Caspian Sea, die salt-

infested wilderness of the Ural River, thousands of little yellow men came trotting westward until at last it seemed as if Asia was to pour its entire population into the heart of Europe. The little Norse-Slavic principalities of the west were caught completely by surprise. In less than three years die whole of the Russian plain, rivers, seas, hills, was in the hands of the Tartars, and it was only a matter of great good luck (an epidemic among the Tartar ponies) which saved Germany and France and the rest of western Europe from a similar fate.


As soon as they had raised a new crop of horses, the Tartars once more tried their luck. But the bulwark of Germany and Bohemia held fast, and the invaders, describing a wide circle, hacked and plundered and burned and murdered their way through Hungary and then settled down in eastern and southern Russia to enjoy the spoils of victory. During the next two centuries Christian men and women and children were forced to kneel in the dust whenever they met a descendant of the terrible Genghis Khan and kiss the stirrup of his horse or suffer the penalty of instant death.

Europe heard of this, but Europe did not care. For the Slavs worshipped God according to the Greek rites and western Europe worshipped God according to the rites of the Romans. Therefore, let the heathen rage and let the Russian people become the most abjectly miserable slaves that ever trembled at the crack of a foreign whip, for they were heretics and deserved no better fate. In the end, this indifference was to cost Europe very heavily, for those patient Russian shoulders, which accept whatever burden is put upon them by 'those in power/ acquired that disastrous habit of unreasoning submission during the two and a half centuries of Tartar domination.

Left to themselves, they would never have been able to throw off that terrible yoke. The rulers of the little principality of Moscow, an old frontier post of the Slavs in the east, were responsible for setting their country free. In the year 1480, John III (the Ivan the Great of Russian history) refused to pay the annual tribute to the master of the Golden Horde. That was the beginning of open resistance. Half a century later die foreign

visitation came to an end. But although the Tartars disappeared, their system survived.

The new rulers had a fine natural feeling for the 'realities' of life. Some thirty years before, Constantinople had been captured by the Turks, and the last of the Eastern Roman Emperors had been killed on the steps of the church of the Holy Sofia. But he left a distant relative behind, a woman called Zoe Palaeologa. She



THE NEW RUSSIA

happened to be a Catholic. The Pope, seeing a chance of bringing the straying sheep of the Greek Church back into his own fold, suggested a marriage between Ivan and Zoe. The wedding took place and Zoe changed her name to Sophia. But nothing came of the deeply-laid plans of the Pope. Instead, Ivan grew more independent than ever. He realized that this was his opportunity to assume the *rdlc* formerly played by the rulers of Byzantium. He adopted the coat-of-arms of Constantinople, the famous double-headed eagle, representing both the eastern and western Roman Empires. He road? himself sacrosanct. He reduced his *nqbks* to

the rank of servants. He introduced the old strict etiquette of Byzantium at his own little Court of Moscow. He played with the idea that he was now the only "Caesar" left in the world, and his grandson, emboldened by the continued success of his house, finally proclaimed himself Emperor or Caesar of all the parts of Russia he was able to conquer.

In the year 1598 the last descendant of the old Norse invaders, the last scion of the Rurik family, died. After fifteen years of civil war, a member of the Romanov family—Moscow nobles of no particular consequence—made himself Tsar, and from that time the geography of Russia is merely the reflection of the political ambitions of these Romanovs, who had many positive faults but a corresponding number of such very positive virtues that we may well overlook some of their failings.

For one thing, they were all possessed of the fixed idea that no sacrifices were too great when it was a question of giving their subjects direct access to 'open water/ They tried it in the south and hacked their way through to the Black Sea, to Azov and Sebastopol, only to find that the Turks cut them off from the Mediterranean. But these campaigns assured them the royal allegiance of the ten Cossack tribes, the descendants of the old Kazaki or free-booters, adventurers or runaway serfs who during the previous five centuries had fled into the wilderness to escape from their Polish or Tartar masters. They engaged in a war with the Swedes who had held practically all the territory around the Baltic since their successful participation in the Thirty Years War, and finally, after half a century of fighting, Tsar Peter could order hundreds of thousands of his subjects into the marshes of the Neva to build him his new capital of St Petersburg. But the Finnish Gulf was frozen over for four months of every year, and 'open water' was as far off as ever. They followed the Onega River and the Dwina River right through the heart of the Tundra region—the mossy plains of the Arctic—and they built themselves a new city on the White Sea which they called after the Archangel Michael; but the inhospitable Kanin peninsula was as far removed from Europe as the frozen shores of the Hudson Bay, and the Murman coast was carefully avoided by all Dutch and English

skippers. The task seemed hopeless. There remained no other way out than to try the eastern route.


In 1581 a band of runaway slaves and adventurers and prisoners of war from half a dozen European nations, all in all some sixteen hundred men, had crossed the Ural Mountains and, driven by necessity, had attacked the first Tartar Khan whom they met on their way east, the ruler of a region called Sibir or Siberia. They had defeated him and had divided his possessions among themselves. But knowing that the arm of Moscow reached far, they had offered this territory to the Tsar rather than await the day the troops of the Litde Father should follow them to hang them as deserters and rebels, instead of rewarding them as true patriots who had contributed to the glory of their beloved sovereign.

This strange method of colonization was kept up for almost a century and a half. The vast plain that lay stretched out before these 'bad men' was sparsely populated. It was fertile. The northern half was prairie but the southern half was covered with forests. Soon they had left the river Ob behind them. Then the Yenisei was reached. As early as 1628 the advance-guard of this unsavoury army of invasion reached the Lena, and in 1639 they stood on the shores of the Sea of Okhotsk. Further towards the south they built their earliest fortress on Lake Baikal, shordy after 1640. They explored the Amur River in 1648. In the same year a Cossack, Dejney by name, had sailed down the Kolyma River in northern Siberia, had followed the shores of the Arctic Ocean until he reached the strait that separates Asia from America and had returned to tell the tale, which, however, attracted so little attention that when Vitus Bering, a Danish navigator in Russian employ, rediscovered these straits eighty years later he was permitted to give them his own name.

From 1581 till 1648 is a period of 67 years. When you consider that it took the American colonists about two centuries to cover the distance between the Alleghenies and the Pacific coast, it becomes evident that the Russians are not always as slow as we are sometimes led to believe. But not content with having added the whole of Siberia to their original holdings, the Russians finally crossed from Asia into America, and long before George Washington was

carried to his grave there was quite a thriving Russian colony around a fort called after the Archangel Gabriel, now known as Sitka, the town in which the formal transfer of Alaska from Russia to America took place in the year 1867.

As far as energy and personal courage and reckless bravery were concerned, these earliest Russian pioneers compared more than favourably with the early American setders. But the Asiatic con-



EASTERN SIBERIA

ception of Empire that still dominated the minds of those in power in Moscow and St Petersburg prevented the normal development of a region where riches of every sort awaited the men who would know how to exploit them. Instead of developing the pastures and the forests and the mines, Russia turned Siberia into a gigantic gaol.

The first prisoners arrived during the middle of the seventeenth century, fifty years after Yermak had crossed the Urals, and they consisted of priests who refused to say Mass according to the orthodox formula and who were therefore sent to the banks of the

Amur to starve and freeze to death. Since then there has never been any interruption of that endless procession of men and women (and ofttimes children) who were being driven into the wilderness because their European sense of individualism had come into conflict with the Asiatic notion of conformity that was the basic law of the old Russian form of government. The peak of these deportations was reached in 1863, shortly after the last great Polish revolution when more than 50,000 Polish patriots were moved from the Vistula River to the neighbourhood of Tomsk and Irkutsk. No precise statistics have ever been kept of the total number of these involuntary emigrants, but from 1800 to 1900, when the system was slightly modified under heavy pressure from abroad, the mean annual average of exiles was about 20,000. That, however, did not take into account the ordinary criminals, the murderers and petty thieves and pickpockets, who as often as not were shackled to men and women of great spiritual refinement whose only error consisted in loving their fellow-men more than they deserved.

When their actual time of punishment had come to an end, the survivors were given little pieces of land near one of the exile villages and were allowed to become independent farmers. On paper this was a marvellous scheme to get the country inhabited by white men, and it allowed the Imperial Government to show its European stock-holders that it was really not as bad as it was sometimes painted—that there was some system in all this Siberian madness—the 'criminal' was being educated to become a useful and productive member of society. In practice, however, it worked so well that the greater part of these so-called ' free settlers' disappeared from the face of the earth without leaving trace of their whereabouts. Perhaps they went to live with one of the native tribes, became Mohammedans or heathen, and bade farewell to Christian civilization. Perhaps they tried to escape and were eaten by the wolves. We don't know. Russian police statistics show that there were always between thirty and fifty thousand exconvicts on the loose, hiding in the forest or the mountains, preferring any sort of hardship to the prison-yards of the Litde White Father. But the imperial flag no longer flies over the Siberian bull-

pen. It is now the flag of the Soviets. There has been a new deal. But the cards are the same, and they are of Tartar origin.

What happened to Russia when the old agricultural system of barter and serfdom came to an end and was replaced by capitalism and industrialism is a matter of general knowledge. A few years before Lincoln signed the Act of Emancipation, the Russian serfs had been set free. In order to keep them alive, they were given a little bit of land, but never quite enough, and the land that was given unto the slave was taken away from the master. As a result, neither the master nor his former servant got enough to be able to pay his way. And all the time, foreign capital was reaching out after the hidden mineral treasures of the vast Russian plain. Railways were built, steamship lines were organized, and European engineers waded through the mud of semi-Asiatic villages built round a replica of the Paris Grand Opera and asked themselves whether such things could be.

That primitive barbaric strength that had given the founders of the Russian dynasty the courage to attempt the impossible had spent itself. A weak man dominated by his wife, who in her turn was dominated by a sinister and unscrupulous priest, now sat on the throne of the great Peter. And when circumstances forced him to take part in a war that was incomprehensible to most of his subjects, he signcej his death-warrant.

A litde, bald-headed man, a graduate of the great Siberian school of exile, took hold of the ruin and began the work of reconstruction. He discarded the old European model and he discarded the old Asiatic model. He discarded everything old. He built ever with an eye for the future, but it was still the eye of the Tartar.

What that future will be we shall know a hundred years hence. Here it is sufficient if we give you a vague outline of the modern Soviet state, but only a very vague one, for the system is in a constant state of flux. The Bolshevists arc engaged in an experiment, and they are as ruthless in discarding what proves impracticable as a chemist who suddenly realizes that he has been working according to the wrong formula. Furthermore, the system is so absolutely different from anything to which we ourselves have been accustomed these last five hundred years that it is difficult

to reduce it to the usual European or American terminology of statecraft with its continual references to "representative government" and "democracy" and "the sacred rights of the minority." These terms mean nothing to a youngster brought up in a Bolshevist school. He has never even heard of them, except as an example of the folly of his ancestors.

In the first place, the Bolshevist conception of government is not based upon that rule of government of all the people by all the people for the benefit of all the people, which we teach our children as the most desirable ideal of statesmanship, whether we quite believe in it or not. Bolshevism recognizes only one class of society, that of the proletarians, the wage-earners, the workers, preferably those who work with their hands. And in order that this class may attain some of the good things of this world of which it has so far been deprived, it has declared a ruthless war upon all those who in any way could remind the people of this year of grace of the old 'bourgeois' or middle-class form of government which was based upon private profit and private gain.

So far so good. Violent upheavals are nothing new in this world. Charles of England and Louis of France lost their heads a long time before Lenin was born. But when they died, a man, rather than a system, came to an end. When Nicholas II was murdered, it was not only a man but also the entire system this man had embodied and represented which was scrapped and which was forcibly removed from the Russian consciousness. The old account was closed and two little red lines were drawn at the bottom of the page. Then a fresh, new page was started and at the top of it appeared the name, "The Communist Party of Russia, Ltd."

Now Communism as an economic system is nothing new. The old monastic orders were really communistic institutions and they in turn were based upon the communism of the early Christian Church, which recognized neither rich nor poor and did not believe in private property. The Pilgrims, when they came to America, intended to form a communistic community. But all these efforts to bring about a more equitable division of this world's goods had been conducted on a relatively small basis. They had never touched the lives of the people at large. And there



THE GREAT RUSSIAN PLAIN

is where the Bolshevist experiment differs from all others. It has turned the whole of the Russian plain from the Baltic to the Pacific into one vast political and economic laboratory where everybody is supposed to work for just one purpose—the well-being and happiness of the mass, regardless of the present happiness and well-being of the individuals. But just as in the older days it was never quite possible for a Russian to rid himself of that duality of character which had been caused by the dual nature of his country, half-Asiatic and half-European, so the new Russian too is suffering from a conflict of enthusiasms which very frequently defeat their own ends.

The basic structure of the new Soviet Society is undoubtedly of European origin. The methods employed to put it into action are entirely Asiatic. Karl Marx and Genghis Khan have joined forces to bring about the Millennium and what will come of this extraordinary experiment I do not know. One prophecy is as good as the next.

But already Bolshevism has accomplished certain results with which the rest of humanity will have to deal very seriously at the risk of seeing its own civilizations go to pieces.

In the older days Russia was ruled for the sole benefit of a small group of landowners and supporters of the Tsar, just as it had been in the days of the Tartars. It is still being ruled by a small group of people. But now they belong to the inner circle of the Communist party. They are fewer in number than the oldstyle nobility but even more devoted in their loyalty to the principle of autocracy.

There is however a great difference between the dictatorship of the Tsars and that of the Bolshevists. The small group of people who are now governing Russia are not working for their own benefit. They receive such wages as any British plumber or stevedore would sniff at, provided he happened to have work and was receiving any wages at all. And the truly gigantic energy developed by these new tyrants (who are infinitely more ruthless than the Tsar's ministers ever dared to be) is directed towards one single object—to make everybody in the world work and to see to it that the workers, in exchange for their labours, are guaran-

teed enough food, enough living space, and every possible opportunity for leisure of the more intelligent sort.

To our western way of thinking, all this is about as topsy-turvy as Einstein's conception of a four- or five-dimensional universe. But one-seventh of all the land of this planet, a country three times as large as the United States, is now living under this system, a system that is making itself felt all over the world. It is not being preached by some poor little country like Norway or Switzerland, but by one of the richest nations on earth, possessed of every form of wealth. Pious prayers and angry editorials will hardly upset it, because the Russian people are completely cut off from the rest of the world, read very few foreign books, never see any but strictly censored foreign newspapers, and might as well be living on the planet Mars for all they really know about their neighbours. The leaders, of course, are aware of the criticism that is levelled against them, but they don't care. They are too busy doing other things, organizing their White Russian Republics and their •Ukrainian Soviet Republic and their Trans-Caucasian Federation of Soviet Republics and their Kirghiz Soviet Republic and their Bashkir Republic and their Tartar Soviet Republics, to spend much time worrying about the approval or disapproval of that western world which they profess to regard as a pathetic historical revival, a nice exhibition for the museum of anti-religion, opened some years ago in the Tsar's former palace.

Time will show us what is to become of this strange experiment, this Asiatic mysticism combined with the European sense of actuality. But the Great Russian Plain has come to life and the rest of the world would do well to take notice, for Bolshevism may be only a dream, but Russia is a fact.

#### Chapter XXIII


## POLAND, THE COUNTRY THAT HAD LONG SUFFERED FROM BEING A CORRIDOR AND THEREFORE NOW HAS A CORRIDOR OF HER OWN

POLAND suffers from two great natural disadvantages. Its geographic position is most unfortunate, and its nearest neighbours are its fellow-Slavs of Russia. A real feeling of brotherhood is said to be a wonderful thing, but rarely as practised between nations of a similar race.

We do not know where the Poles originally came from. Like the Irish, whom they resemble in so many ways, the Poles are intensely patriotic, ever ready to die for their country but rarely willing to live and work for it. The record of the valorous deeds of their ancestors, as compiled by their own leading historians, makes the earliest Polish heroes stowaways on Noah's Ark. But when the Poles are first mentioned in any reliable historical document, Charlemagne and his braves had been in their graves for almost two entire centuries. Some fifty years after the battle of Hastings, however, the word 'Poland' began to mean something more than the name of a vague territory that was supposed to lie somewhere in the wilderness of the Far East.

To the best of our present knowledge the Poles lived originally near the mouth of the Danube, were set upon by invaders from the east, were forced to pull up stakes, and moved eastward until they reached the Carpathian Mountains. They thereupon passed through the regions just evacuated by the other great branch of the Slavic race, the Russians, and finally found a safe place of refuge among the primeval forests and the marshes of that part of the great European plain which is situated between the Oder and the Vistula.

They could not possibly have chosen a worse situation. A man





WHAT LIES UNDERNEATH THE MAP OF THE ARCTIC OCEAN

POLAND 257

sitting on a chair in the middle of the main entrance to Euston Station enjoys about as much quiet and privacy as a farmer in this territory, which is in reality the front door of Europe and the only passageway at the disposal of those who wanted to go west to conquer the European lands bordering on the North Sea, or those who wanted to go east to plunder Russia. The constant necessity of being prepared to fight on two fronts at the same time gradually turned every Polish landowner into a professional soldier and made every casde into a fortress. As a result, the military side of life was stressed at the expense of everything else. And commerce never took hold in a country where a state of war was the normal condition of life.

There were a few towns, but all of them were situated in the centre of the country and along the banks of the Vistula. Krakow, in the south, has been built where the Carpathian Mountains dissolved themselves into the plains of Galicia. Warsaw, in the middle of the Polish plain, and Danzig, near the mouth of the river, depended for their business life on foreign merchants. Further inland, however, the country was almost empty, for there were no other rivers until one reached the Dnieper, which was in Russian territory, and Kovno, the old capital of Lithuania, never grew beyond the status of a small princely residence.

Such buying and selling as were absolutely necessary were in the hands of the Jews, who had fled to the outskirts of Europe when the Crusaders in their holy zeal had slaughtered the inmates of several of the better-known Ghettoes of the Rhine region. A few hardy Norsemen, such as had founded the Russian State, might have done the country no end of good. But they never came to this part of the world. Why should they? There was no convenient trade route running north and south or east and west, and there was no city of Constantinople at the other end of the long trail to reward them for the fatigue and the hardships of their trip.

And so the Polish people were caught between the Germans, who hated them because, although they were fellow-Roman Catholics, they also were Slavs; and the Russians, who despised them because, although they were fellow-Slavs, they were not

Greek Catholics; and the Turks, whoioathed them, because they were both Christians and Slavs.

If the energetic Lithuanian dynasty, which did so much for the country during the Middle Ages, had survived, things might have gone a great deal better, but in 1572 the Jagiellans died out and upon the death of the last king the nobles, grown rich during the many years of frontier fighting and the enjoyment of almost despotic rights on their vast but isolated estates, succeeded in turning the country into an elective monarchy. That elective monarchy lasted from 1572 until 1791, and when it was destroyed it had long since degenerated into a very painful joke.

For the throne of Poland was simply sold to the highest bidder and no questions asked. Frenchmen and Hungarians and Swedes in turn were rulers of a kingdom which meant nothing to them except as a possible source of graft and revenue. When these monarchs omitted to surrender part of their spoils to their henchmen, the Polish nobles did what their Irish friends had done a thousand years before. They called in their neighbours to come and help them 'get their rights.' Those neighbours, Prussia and Russia and Austria, were only too happy to oblige, and Poland ceased to exist as an independent nation.

In 1795, during the last of the three great divisions, Russia got 180,000 square miles with 6,000,000 people. Austria got 45,000 square miles with 3,700,000 people, and Prussia got 57,000 square miles with 2,500,000 people. This hideous wrong was not undone until one hundred and twenty-five years later. And then the Allies, in their fear of Russia, went to another extreme. They not only made the new Polish Republic much larger than it had any right to be, but furthermore, in order to give Poland a direct oudet to the sea, they established the so-called 'Polish Corridor,' a strip of land which runs from the old province of Posen to the Baltic Sea and which cuts Prussia into two parts which now have no longer any direct connexion with each other.

It takes no profound knowledge of either geography or history to predict what will happen in connexion with this unfortunate corridor. It will remain an object of hatred and distrust between Germany and Poland until either country shall have grown strong enough to destroy the other, and then poor Poland will become once more what it has always been, a buffer state between Russia and Europe.

In the first flush of victory it seemed a glorious achievement. But building spite-fences across each other's territory is not going to bring the economic and social problems of our time nearer to their final solution.

#### Chapter XXIV

## CZECHOSLOVAKIA, A PRODUCT OF THE TREATY OF VERSAILLES

OF ALL the modern Slavic States, Czechoslovakia is by far the best situated from an economic point of view and in regard to the general state of culture of the majority of its cities. But it is an artificial State. It received its autonomy as a reward for having cut adrift from the Austrian Empire during the World War, and although it now consists of three parts, Bohemia, Moravia, and Slovakia, it is hard to say whether it can survive as an independent entity.

In the first place, the country is land-locked. In the second place, there is very little love lost between the Catholic Czechs and the Protestant Slovaks. The former, as part of the German-speaking Austrian kingdom, had always been in direct contact with the rest of the world. Whereas the latter, badly administered by their Hungarian masters, had never risen very far above the status of mean little peasants.

As for the Moravians, whose country, situated between Bohemia and Slovakia, contains by far the most fertile agricultural part of the entire Czechoslovakian commonwealth, they are politically quite insignificant, and therefore take no part in the endless quarrels and feuds which have made the nine million Czechs treat the four million Slovaks in very much the same way as they were treated formerly by the Hungarians, whose respect for the rights of racial minorities is of very recent origin.

Any one who wishes to study racial problems at their very worst is politely referred to central Europe. The situation is really quite hopeless. Czechoslovakia is not as bad as many other countries. But Czechoslovakia, too, is composed of three different groups of Slavs who hate each other, and the problem

is further complicated by the presence of about three million Germans, the descendants of certain Teutonic immigrants who during the Middle Ages had moved to Bohemia to help in the development of the mineral riches of the Erzgebirge and the Bohmerwald.

Finally in 1526 Bohemia had gone the way of all central European ' real estate/ and had been acquired by the house of Habsburg, For the next 388 years Bohemia was an Austrian colony. It had not been treated badly. German schools and German universities and German thoroughness of method had made the Czechs almost the only people of purely Slavic origin who had known how to work at a job with some steadiness of purpose. But no subject race has ever liked its masters because they treated them rather kindly and occasionally sent them a present for Christmas. And since revenge seems to be a perfecdy natural instinct, it need not surprise us that the Czechs, once they had gained their freedom, tried to turn the tables on their former rulers. Czech was made the official language of the country and German became merely one of the tolerated dialects, like the Hungarian of Slovakia, and the new generation of Czech children was bred on a literary diet of stricdy Czech origin. Which was no doubt magnificent from a patriotic point of view. But whereas formerly every Bohemian infant with his knowledge of German had been able to make himself understood to at least a hundred million people, he now finds himself restricted to the few million who speak Czech, and the moment he pokes his head outside his own country he is lost, for who is going to take the trouble to learn a language which has no commercial value and no literature? The Czech Government, being composed of men high above the average of central European statesmanship, may gradually encourage a return to the old bilingual method. But they will have a hard time defending such a project against the professors of language who hate the idea of a universal tongue as a political demagogue loathes the prospect of a union of all parties.

Bohemia was not only one of the rich agricultural parts of the old Habsburg monarchy but was also a highly industrial province with its iron and coal and its world-renowned ability in the difficult art of glass-making. Furthermore, the industrious Czech peasants have always been very clever at home industries (after twelve hours in the fields they must do something with their spare time), and Bohemian textiles and Bohemian rugs and Bohemian shoes are famous the world over. But the old territory into which these products could be imported free of duty—one of the few but very concrete advantages of the Habsburg rule—is now divided into half a dozen little principalities, each of which has surrounded itself with heavily spiked tariff walls in order to ruin the other fellow's business. Whereas formerly a wagon-load of beer could travel from Pilsen to Fiume without being stopped on the way for a customs examination or without paying a penny of duty, it now must change wagons at three or four frontiers, is obliged to pay duty each time, and when it arrives after weeks of delay, the beer has long since turned sour!

Self-determination for small nations may be an excellent thing from an idealistic point of view, but it does not seem to work out well when it comes in conflict with the brutal necessities of economic life. But as long as the people of 1933 prefer to do their thinking in terms of 1433, I suppose that we can do nothing about it.

For the benefit of those who intend to travel in Czechoslovakia, I will add that Prague is no longer situated on the Moldau, which runs eventually into the Elbe, but that Praha is located on the Vltava; that Pilsen, where you went to drink beer, is now Plzen (where you still go to drink beer); and that those who did not drink but were tempted to overeat no longer take a cure at Carlsbad but at Karlovy-Vary, and that those who preferred Marienbad now patronize Marianskc Lazne. But remember that when you take the train from Brunn to Pressburg, you must look for the carriages that go from Brunn to Bratislava, unless you ask a Hungarian conductor who has survived from the days when Slovakia was ruled by Budapest He will give you a blank stare until you explain that what you really mean is Pozsony. All things considered, it is perhaps just as well that those Dutch and Swedish and French Colonics in America did not last longer than they did.

#### Chapter XXV

## YUGOSLAVIA, ANOTHER PRODUCT OF THE TREATY OF VERSAILLES

T HE official name of this country is the Kingdom of the Serbs, Croats, and Slovenes. Of these three ethnical groups ('tribes' sounds too much like African natives and might offend them) the Serbs, who are the most important, live in the east along the banks of the Save, which joins the Danube at a point where the capital Belgrade has been built. The Croats live in the centre between the Drave, also a tributary of the Danube, and the Adriatic, while the Slovenes occupy the little triangle between the Drave, the Istrian peninsula, and Croatia. Modern Serbia however is composed of several other racial groups. It has absorbed Montenegro, the picturesque mountain State, famous for its four hundred years of war against the Turks, and affectionately remembered since the days we danced to the tune of "The Merry Widow" waltz. And it also has annexed a well-known remnant of the old Austrian Empire, the provinces of Bosnia and Herzegovina, old Serbian territory, but taken away from Turkey by the Austrians, and the source of that ill-feeling between the Serbians and the Austrians which finally ended in the murder at Serajevo in 1914, the ostensible (although by no means the real) cause of the Great War.

Serbia (the old habit is too strong—hereafter when I write 'Serbia' I really mean the Kingdom of the Serbs, Croats, and Slovenes) is essentially a Balkan State and its history is essentially that of a country subjected to five hundred years of Moslem slavery. Since the war it has a sea-front on the Adriatic, but it remains cut off from its own sea-front by the Dinaric Alps. Even if it could build railways across the Dinaric Alps (and railways cost a lot of money) there would be no convenient harbours except perhaps Ragusa (or Dubrovnik, as it is now called), one

of the great medieval distributing centres for colonial merchandise. It was the only Mediterranean city which refused to accept defeat after the discovery of the direct ocean routes to America and India, and it continued to send its far-famed Argosies (ships from Aragusa) to Calicut and Cuba until a foolish participation in the ill-fated expedition of the Armada deprived it of its last remaining squadrons.

Unfortunately Dubrovnik offers few facilities to modern steamers. As for Fiume and Trieste, the natural oudets for Serbia, the Old Men of Versailles gave one of these cities to Italy and Italy took the other for herself, although she really had no need for either as they would only compete with Venice, which aspired to regain its ancient and honourable position as mistress of the Adriatic. As a result, the grass now grows in the dockyards of Trieste and Fiume, while Serbia as of old must send its agricultural products by one of three routes. It may send them down the Danube to the Black Sea, which is about as practical as if New York should export its merchandise to London by way of Lake Erie and the St Lawrence River. It may send them up the Danube to Vienna and from there through one of the mountain passes to Bremen, Hamburg, or Rotterdam, which is also an exceedingly expensive procedure. Or it may send them by rail to Fiume, where the Italians of course do their best to ruin their Slavic competitors.

In this respect, therefore, nothing has been changed since the days before the Great War when Serbia was kept a land-locked State at the instigation of the Austrian Empire. It is a bit sad to reflect that pigs were primarily responsible for the outbreak of that terrible disaster. For Serbia had only one great article of export-pigs—and by putting impossible duties on pigs the Austrians and the Hungarians were able to ruin the only trade from which Serbia derived any profit at all. The dead Austrian Grand Duke was the pretext for the mobilization of all the armed forces of Europe. But the underlying cause of all the ill-feeling in the north-eastern corner of the Balkans was the duty on pigs.

And speaking of pigs, pigs prosper on acorns. That is why pigs were so plentiful in the triangle between the Adriatic and the

Danube and the mountains of Macedonia. It is densely covered with oak forests, and there would be even more of them to-day if the Romans and the Venetians had not denuded these hills in a most irresponsible fashion to get wood for their vessels.

What other resources besides pigs does the country have for feeding and clothing its 12,000,000 inhabitants? There is some coal and iron but there seems to be already far too much coal and iron in this world, and it would be very cosdy to carry it all the way by rail to one of the German ports, and as I have said before, Serbia has no decent harbour of her own.

After the war Serbia got part of the great Hungarian plain, the so-called Voyvodika, which is good agricultural land. The valleys of the Drave and Save will provide it with enough grain and corn for its own people. The Morava valley connecting with that of the Vardar River is a good enough trade-route which connects northern Europe with Salonika on the Aegean Sea. It is really a branch of the great trunk lines connecting Nish (the birthplace of Constantine the Great and the spot where Frederick Barbarossa, on his ill-fated expedition to the Holy Land, was entertained for a while by the famous Serbian Prince Stephen) with Constantinople and Asia Minor.

But, generally speaking, Serbia cannot look forward to a great future as an industrial State. Like Bulgaria it will have to remain a nation of fairly prosperous Slavic farmers. Who has ever been able to compare a six-foot peasant from Skoplje (or Uskub) or Mitrovitsa to a typical workman from Manchester or Sheffield will have some doubts whether such a fate is entirely without its compensations. Belgrade may for ever remain an amiable little country town like Oslo or Bern, but does it really want to compete in size with Birmingham or Chicago? Perhaps it does. The modern soul is a strange thing, and the Serbian peasant would not be the first to have his sound ancestral standard of values upset by the counterfeit cultural ideals of Hollywood.

# Chapter XXVI

BULGARIA, THE SOUNDEST OF ALL BALKAN COUNTRIES, WHOSE KING BET ON THE WRONG HORSE DURING THE GREAT WAR AND SUFFERED THE CONSEQUENCES

T HIS is the last of the little principalities that grew out of the great Slavic invasion of some twenty centuries ago. It would be more important in size and number of inhabitants if during the World War it had not taken what ultimately proved to be the wrong side. But such things will happen even in the best-regulated nations. Better luck next time. On the Balkan peninsula, the 'next time/ when speaking of war, means a dozen or half a dozen years hence. We are apt to speak in a slightly contemptuous manner of these half-civilized Balkan people who arc for ever fighting among each other. But do we ever realize with what sort of an inheritance of strife and cruelty and bloodshed and slavery and plunder and rape and arson the average Serbian or Bulgarian boy starts out upon his career through life?

Of the earliest inhabitants of Bulgaria we know nothing. We have found their skeletons, but skulls do not talk. Were they perhaps related to those mysterious Albanians, the Illyrians of Greek history, that mysterious race which speaks a tongue unlike that of any other people on earth, who ever since the beginning of history have maintained themselves among the Dinaric Alps along the coast of the Adriatic and who to-day form an independent State, ruled over by a native tribal leader who made himself their legitimate sovereign as soon as a Vienna tailor had provided him with a nice, new uniform in which to hold court at Tirano, the new capital of a nation of which 98% are illiterate? Or is this the home country of the Romani, who were also known as the

Wlachs? We had better leave the solution of that puzzle to the philologists and confess that we do not know.

But when we reach the era of the written chronicles, what endless invasions, wars, and calamities! There were, as I have already told you, two main routes leading from the gap between the Urals and the Caspian Sea to the west. One went northward of the Carpathians and led to the forests of the northern European plain. The other followed the Danube, and by means of the Brenner Pass carried the hungry savages to the heart of Italy. The Romans knew this and they therefore used the Balkans as their first line of defence against that \* foreign scum/ as they were pleased to call those despised barbarians who eventually were to destroy them. Lack of soldiers gradually forced them to retreat to their own peninsula and leave the Balkan peoples to their fate. When the great migrations had come to an end, not a trace remained of the original Bulgarians. The Slavs had assimilated them so completely that not a single word of the ancient Bulgarian tongue survives in the Slavic dialect spoken by the so-called Bulgarians of to-day.

The position however of the new conquerors was exceedingly precarious. In the south they had to deal with Byzantium, that eastern remnant of the Roman Empire which was Roman in name only but Greek in purpose and structure. From the north and the west they were for ever threatened by raids on the part of the Hungarians and the Albanians. Next the Crusaders passed through their territory, an unholy army of holy men, the disinherited from all nations, ready to plunder Turk or Slav with equal ferocity. Finally the threat of an all-overpowering Turkish invasion and those last desperate appeals to Europe to come and protect the common soil of Christendom against the degrading touch of the infidel. And the sudden hush that spread through the land when fugitives from the Bosporus told how the Moslem Sultanhad ridden his horse up the steps of Saint Sofia to desecrate the most holy of all the holy shrines of the Greek Church. Followed by the panic when the reddening sky of burning villages told of the steady advance of Turkish troops, marching westward through the blood-soaked valley of the Maritza, And

thereafter four entire centuries of Turkish mis-rule. And then, at last, during the beginning of the last century, a first feint stirring of hope. A swineherd in Serbia started a rebellion that was to make him a king. Next that terrible war of extermination between Greek and Ottoman, turned into a major European issue by a lame English poet who hobbled to his welcome death in the pestiferous village of Missolonghi. And then the beginning of that great struggle for liberty which was to last for another hundred years. Let us be lenient in judging our Balkan friends. They have been the leading actors in the tragedy of man's martyrdom.

Among the modern Balkan States, Bulgaria is one of the most important. It is composed of two very fertile regions, both of them excellendy suited to all sorts of agriculture: the plain in the north between the high ridge of the Balkan Mountains and the Danube, and the plain of Philippopolis in the south between the Balkans and the Rhodope Mountains. This valley, protected on both sides, enjoys a mild, almost Mediterranean climate. It exports its products through the harbour of Burgas, on the Black Sea, just as the sterner products of the northern plain, grain and corn, are sent abroad by way of Varna.

Otherwise there are very few towns, for the Bulgarians arc essentially a peasant people. Sofia, the present capital, lies on the old trade-routes from north to south and east to west. For almost four hundred years it was the residence of the Turkish governors who, from their fortified palace on the Struma river, ruled the whole of the Balkan peninsula, with the exception of Bosnia and Greece.

When Europe finally became conscious of the plight of its fellow-Christians, delivered to the mercies of the Moslem invaders, Mr Gladstone and his followers did a great deal of talking about the Bulgarian atrocities; but die Russians were the first to take action. Twice their armies crossed the Balkan mountains. The fighting to force the Shipka Pass and to subdue the fortress of Plevna will be remembered as long as people realize that there have been a few wars which were absolutely unavoidable, if the world was to progress from slavery to comparative freedom.

As a result of the last of these Slavic relief expeditions, the great Russo-Turkish conflict of 1877-78, Bulgaria was made an independent principality under a ruler of mixed Coburg and Bourbon origin. This meant that the patient and intelligent Bulgarian peasants got trained by people with a Teutonic sense of order. That may be responsible for the fact that to-day Bulgaria has the best schools of all the different Balkan States. The large landowners have completely disappeared. The peasant owns his own land as he doles in Denmark and in France. The illiteracy percentage has been sharply reduced and everybody works. It is a simple country of farmers and lumbermen. It is a veritable reservoir of physical endurance and energy. Like Serbia, it may never be able to compete with the industrialized States of western Europe. But it may still be there when the others are gone.

## Chapter XXVII

## RUMANIA, A COUNTRY WHICH HAS OIL AND A ROYAL FAMILY

1 HE list of the Slavic nations of the Balkans has come to an end. But there exists one other Balkan State which none of us is likely to forget, as it has a habit of crashing into the front pages of our newspapers with a frequency that is at times a bit painful. That is not the fault of the Rumanian peasants. They are born and till their fields and die very much as peasants are in the habit of doing all the world over. It is due to the incurable vulgarity and the unspeakable bad taste of that Anglo-German dynasty which some twenty years ago succeeded the highly respectable Prince Charles of Hohenzollern on the throne of a kingdom founded by the grace of God, Prince Bismarck, and a certain Benjamin Disraeli.

It was in the year 1878 that these two gentlemen came together in Berlin and after paying their duties to the Deity decided to elevate Walachia (the land of the Wlachs) to the rank of an independent principality. If the present reigning family can be persuaded to remove itself to Paris, where people do not care how much dirty linen is washed, as long as it is done with French soap, Rumania may go far, for Nature has been extraordinarily kind to this great plain between the Carpathians, the Transylvanian Alps, and the Black Sea. Not only could it be turned into a granary as rich as that of the Russian Ukraine, of which it is the natural continuation, but the next richest oil deposits of Europe after the Russian oilfields in the Caucasus arc to be found near the city of Ploesci, where the Transylvanian Mountains join the plains of Walachia.

Unfortunately, the farms both of Walachia and Bessarabia between the Danube and the Prut are in the hands of large landowners, most of them absentee landlords who spend their revenues in Bucharest, the capital, or in Paris, but never among the people whose labour makes them rich.

As for the petroleum, the capital invested is usually owned abroad; and the same is true of the iron deposits of Siebcnbergen or Transylvania, the enormous complex of mountains taken away from Hungary and given to Rumania in exchange for the more than highly doubtful services which the latter country had rendered the Allies during the Great War. But as Transylvania had originally been part of the old Roman province of Dacia, and had been made part of Hungary as late as the twelfth century, and as the Hungarians had treated the Rumanians of Transylvania very much as the Rumanians of old Rumania treat the Hungarian minority of Transylvania to-day, we might just as well forget about it. These hopeless and intricate national puzzles can never be solved until every idea of nationalism shall have disappeared from the face of the earth. At the moment of going to press there seems to be little chance that such a miracle will happen.

According to the latest available statistics, the former Kingdom of Rumania counted 5,500,000 Rumanians and 500,000 Gypsies, Jews, Bulgarians, Hungarians, Armenians, and Greeks. The new Rumania, the so-called Greater Rumania, has 17,000,000 inhabitants, of which 73% are Rumanians, 11% Hungarians, 4.8% Ukrainians, 4.3% Germans, and 3.3% Russians in Bessarabia and the Dubrudja, the land south of the delta of the Danube. As all these races dislike each other most cordially, do not in any way belong to the same ethnographical stock, but happen to have been thrown together by the artificial decisions of a peace conference, the material is there for a first-rate civil war, unless the foreign creditors intervene to save their investments.

Bismarck once said that the whole of the Balkans was not worth the bones of a single Pomeranian grenadier. One feels that in this, as in so many other things, the testy old founder of the last German Empire may have been right.

# Chapter XXV111

## HUNGARY, OR WHAT REMAINS OF HER

T H E Hungarians, or Magyars as they prefer to call themselves, are very proud of the fact that they are the only people of Mongolian origin who were able to maintain themselves on European soil and to found a kingdom of their own, for their distant cousins, the Finns, were until very recendy always a part of somebody else's empire or kingdom. Perhaps the Hungarians in their present misery have stressed their great warlike qualities a little more than was stricdy necessary. But no one can deny that as a bulwark against the Turks they have rendered a tremendously important service to the rest of Europe. The Pope recognized the value of this buffer state when he raised the Magyar chieftain, Stephen, to the rank of Apostolic King of Hungary.

For when the Turks overran eastern Europe, it was the Hungarians who kept them within bounds. They were the first barrier, as Poland was to prove the second, when Hungary at last was overrun. Under the leadership of one John Hunyadi, a nobleman of Vladic origin, Hungary became in truth one of the few defenders of the faith who was entided to that name. But those same wide plains on both sides of the Theiss (or Tisa) and Danube, which had so gready attracted the Tartar horsemen that they had decided to settle down for good, were to prove the source of many internal evils.

Wide open spaces make it comparatively easy for a few strong men to dominate their neighbours. For where can the poor peasants go when there is neither sea nor mountains? Hungary therefore became a country of large landowners. Far removed from the centre of government, the landowners maltreated their peasants so outrageously that soon the latter cared very little whether they were Magyar or Turk. When Sultan Suleiman the Great marched against the West in 1526, the last of the Hungarian kings could not collect more than 25,000 men when he tried to stop the Mohammedans, On the plain of Mohacs this Hungarian army was completely annihilated. Twenty-four thousand out of a total of twenty-five thousand perished. The King himself was killed, together with all his advisers, and more than 100,000 Hungarians were dragged back to Constantinople to be sold to the slave-dealers of Asia Minor. The greater part of Hungary was annexed to Turkey. The rest was occupied by the Austrian Habsburgs, who then began a tug of war with the Mohammedans for the unhappy land until the beginning of the eighteenth century when all Hungary became part of the Habsburg domains.

Then, however, a new struggle for independence was started, the war against the German masters, and it continued for two entire centuries. The Hungarians fought with reckless bravery, and at last they were able to achieve a semblance of independence by recognizing the Emperor of Austria as Apostolic King of Hungary, and acquiring the status of a dominion.

But no sooner had they obtained what they considered merely to be their own good right than they must start upon a policy of persecution against all those who were not of Magyar blood. This policy was so short-sighted and lacking in common sense that soon they were without a friend in the whole wide world. They noticed this during the Congress of Versailles, when the number of inhabitants of the ancient Apostolic kingdom was reduced from 21,000,000 to 8,000,000 and three-fourths of all its former territory bestowed upon deserving neighbours.

This left Hungary a mere shadow of its old glorious self, a State not unlike Austria to-day, one big city without any hinterland. Hungary was never very much of an industrial country. The large landowners had had a prejudice against those ungainly chimneys that are an indispensable part of all well-regulated factories and they had not cared for die smell of smoke. As a result the Hungarian plain remained available for the purposes of agriculture, and Hungary to-day has the highest percentage of agricultural land of any country. Since most of this has always been

under cultivation, the people should have been comparatively well off; yet the prevailing poverty has been so great that between 1896 and 1910 the country lost almost a million inhabitants through emigration.

As for the subject races of the old kingdom, the Magyar minority knew so well how to make its subjects uncomfortable that they too moved away by the boadoad and the trainfiil, to help in the development of the United States. We may as well give you a few figures, for what happened in Hungary happened to a lesser extent in practically all those countries where a small class of hereditary landlords had succeeded in making themselves supreme.

Just before the beginning of the Turkish wars of the sixteenth century, the Hungarian plain had a population exceeding 5,000,000. The Turkish domination reduced that number to 3,000,000 in a little less than two centuries. When finally the Austrians had driven the Turks away from the Puszta (the Magyar name for the plain), Hungary was so sparsely populated that immigrants from all over central Europe hastened to occupy the deserted farms. But the Magyar nobles, considering themselves the dominant race,, the fighting race *par excellence*, would grant unto those newcomers none of the rights which they themselves enjoyed. The subject races, therefore, who accounted for almost one-half of the total population, never were able to feel any real affection towards their adopted country.

Was it any wonder that during the Great War they felt a lack of inner loyalty which in the end caused the dual monarchy to crumble to dust, like an old building shaken by an earthquake?

## Chapter XXIX

## FINLAND, ANOTHER EXAMPLE OF WHAT HARD WORK AND INTELLIGENCE CAN ACHIEVE AMID HOSTILE NATURAL SURROUNDINGS

I HERE only remains one more country before we leave Europe. Turkey to-day retains little of her former European possessions except Constantinople (or Istanbul) and a small slice of the Thracian plain and we had therefore better save our Turkey for to-morrow. But the Finns are part of Europe, and very much so.

They used to live all over Russia, but the more numerous Slavs pushed them northward until they reached that strip of dry land which connects Russia with Scandinavia. There they setded down, and there they have been ever since. The few Lapps who were living in the forests offered no difficulties, for they moved to Lapland in the Scandinavian peninsula, and were content to give European civilization a wide berth.

As for Finland, it is unlike any other country in Europe. For tens of thousands of years it had been covered by glaciers. These scraped the original soil so completely away that to-day only six per cent, of the land is fit for cultivation. The moraines of the glaciers, the stones and the dirt carried down by these slow-running rivers of ice, had filled up the ends of a great many valleys. When the great thaw set in, these valleys were filled with water, and that was the origin of those endless lakes, great and small, with which Finland is dotted. These lakes, however, should not call forth the image of another Switzerland, for Finland is a low country and rarely rises above a height of 500 feet. The number of these lakes is around 40,000. Together with the marshland that stretches between them, they occupy 30% of the total area of the State. They are entirely surrounded by those valuable forests which cover 62% or two-thirds of the total area, and which provide die greater

part of the world with the woodpulp necessary for the manufacture of books and magazines. Part of this wood is manufactured into paper on the spot. But Finland has no coalg It has enough fast-running rivers to be able to develop considerable water-power. But the climate, which is not unlike that of Sweden, turns these rivers into ice for five months of every year, and then the power stations are, of course, unable to function. The wood therefore has to be carried away by ships. Helsinki (Helsingfbrs until the late war) is not only the political capital but also the chief exportharbour for Finnish lumber.

But ere I finish this chapter, let me draw your attention to an interesting object lesson of what education may do for a people. The granite bridge connecting Scandinavia with Russia was entirely inhabited by people of Mongolian origin. But the western half, the so-called Finnish half, was conquered by the Swedes, while the eastern half, inhabited by the Karelians, became Russian. territory. After five centuries of Swedish influence and domination, the Finns of the west had become a civilized European nation superior in many ways to several countries which enjoyed a much better geographical position. But the Karelians, after an equally long period under the rule of the Russians, who some day hoped to exploit the riches of the Kola peninsula and the Murmansk coast, were exactly where they had been when the Muscovite Tsars first insisted upon their submission. Whereas in Finland proper, which did not get in touch with Slavic culture until 1809 when Sweden lost this province to Russia, the number of illiterates is one per cent., it is 97% in Karelia, which has always been under Muscovite influence. Yet the two peoples are the same, and probably have the same natural ability for spelling c-a-t, cat and t-a-i-1, tail.

# Chapter XXX

#### THE DISCOVERY OF ASIA

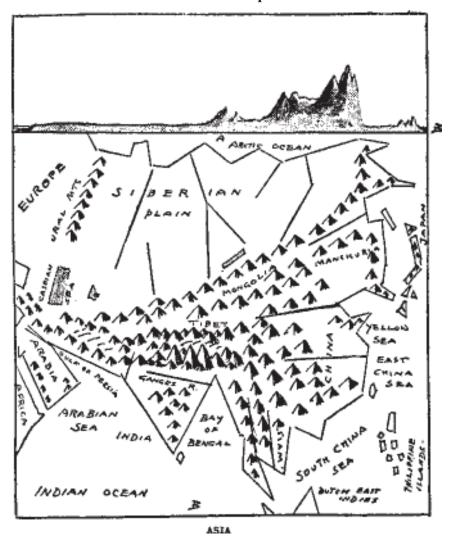
1 wo thousand years ago the Greek geographers were fighting among themselves about the original meaning of the word 'Asia.' So there is no use in trying to solve the problem to-day. The theory that the word *Ereb* or 'darkness' was the name which the sailors from Asia Minor had bestowed upon the land in the west where the sun went down, and *Acu* or 'glorious' upon the land in the east where the sun arose, seems to be as good or as bad as any other.

Then we come to the next point, which is of greater importance. How and when did the people of Europe begin to suspect that they were not the centre of the world—that their own home was but the small peninsula of an infinitely larger piece of land inhabited by ever so many more people, many of whom enjoyed a much higher degree of civilization, so that the Trojan heroes were fighting each other with weapons of such prehistoric shape that the intelligent Chinese had long since placed them in their museums of obsolete historical curiosities?

Usually Marco Polo is mentioned as the first European to visit Asia, but there had been others before him, although we know very little that is definite about them. As has happened so often in the realm of geography, it was war rather than peace which widened our knowledge of the Asiatic map. The chance to do business with the people overseas made the Greeks familiar with Asia Minor. The Trojan war was not without its educational side. The three great Persian expeditions against the West helper matters along very nicely. I doubt whether the Persians knew where they were going. Did the Greeks mean much more to them than the Indians of North America meant to General Braddoc when he moved into the wilderness to attack Fort Duquesne? I doubt it. The return visit of Alexander the Great, a couple of

centuries later, was already something more than a mere military campaign, and Europe got its first scientific ideas about the territory lying between the Mediterranean and the Indian Ocean.

The Romans were far too much pleased with themselves to



take a really serious interest in 'foreign' lands. As a source of revenue, to allow them to live a more luxurious existence at home, all foreign countries were grist to their mill. But the people whom they administered were little more than subjects of polite interest: provided they paid their taxes and worked on the roads, they could live and die and quarrel among themselves as they pleased. In a

crisis the authorities called for the guards, did enough fighting to re-establish order, and washed their hands of the whole affair,

Pontius Pilate was neither a weakling nor a scoundrel. He was merely a typical iRoman colonial administrator. Once in a while some queer person like Marcus Aurelius would come to the throne, who derived a positive pleasure from sending a diplomatic mission to the mysterious, slant-eyed people of the Far East. When they returned and told of the strange things they had seen, they were a seven days' wonder. Then the Roman mob tired of them and went back to the exciting daily shows of the Colosseum.

The Crusades taught Europe a few things about Asia Minor, Palestine, and Egypt, but the world continued to end on the eastern shores of the Dead Sea.

The story which finally made Europe 'Asia-conscious' was not the result of a serious' scientific' expedition, but was due to the labours of a hack-writer who had never set eyes upon the countries of which he wrote, a poor penny-a-liner looking for a subject that might prove popular.

The father and uncle of Marco Polo were Venetian merchants whose business dealings had brought them into contact with Kublai Khan, the grandson of Genghis Khan. Kublai Khan happened to be a man of great intelligence who thought that his people would be benefited by the introduction of a certain amount of Western efficiency. He had heard that two Venetians occasionally visited Bokhara, a country in Turkestan between the Amu-Darya and the Syr-Darya at the foot of the Altai mountains. He invited them to come to Peking. They went and were received with great honours. After several years they decided that their families needed them. The Khan bade them go home for a while and return and bring their bright young son and nephew Marco, about whom they had been talking so much.

In 1275, after a trip of three and a half years, the Polo family returned to Peking. Young Marco was all he had been said to be. He became a favourite at the Court, was made governor of a province, received tides and honours, but after two dozen years he got homesick and so returned to Venice by way of India (that part of the voyage was on the sea) and Persia and Syria.

His neighbours, not in the least interested in tall stories, nicknamed him Marco Millions, for he was for ever telling them how many leagues he had covered in his travels, and how rich the Khan was, and how many golden statues there were in this temple or that, and how many silken gowns the concubines of such and such a prime minister owned. Why should they believe such yarns, when it was well known that even the wife of the Emperor of Constantinople had only a single pair of silk stockings?

And Marco Millions might have died and his story might have died with him if Venice and Genoa had not engaged in one of their little quarrels just then, and if Marco, as commander of a Venetian galley, had not been taken prisoner by the victorious Genoese. He remained in prison for a year, sharing his cell with a citizen from Pisa by the name of Rusticiano. This Rusticiano had had some experience as a writer, having popularized a number of Arthurian tales and chivalric romances. He quickly recognized the publicity value of the great Polo story, and during their time in prison he pumped Marco for information. Taking down everything Marco told him, he gave the world a book which is read as much to-day as when it was first published in the fourteenth century.

What probably gave the book its success was its constant references to gold and to riches of all sorts. The Romans and the Greeks had vaguely spoken of the opulence of eastern potentates but Polo had been on the spot, had seen all these things with his own eyes. The efforts to find a short-cut to the Indies really date from that time. But the task was difficult.

Finally in i486 the Portuguese got as far as the Cape of Good Hope. Ten years later they were in India. Forty years later they were in Japan. Meanwhile Magellan, coming from the east, had reached the Philippine Islands, and by that time the exploitation of southern Asia was in fiill swing.

So much for the general oudine. How Siberia was discovered I have already told. The first visitors to the other countries will be given honourable mention when we get to them.

## Chapter XXXI

# WHAT ASIA HAS MEANT TO THE REST OF THE WORLD

EUROPE gave us our civilization but Asia gave us our religion. What is even more interesting, Asia gave the world the three great monotheistic religions which now dominate mankind. Judaism, Christianity, and Mohammedanism are all of Asiatic origin. It is curious to reflect that when the Inquisitioners were burning their Jews, both the executioners and their victims were appealing to deities of Asiatic origin; that when the Crusaders were killing the Mohammedans and *vice versa*, it was a conflict of two Asiatic creeds which bade them do murder upon each other; and that whenever a Christian missionary gets into a dispute with a follower of Confucius, the two are merely engaged in a purely Asiatic exchange of opinions.

But Asia did not only give us our religious beliefs. It also gave us the fundamentals upon which we have constructed the entire fabric of civilization. In the pride of our recent technical inventions, we may loudly boast of "our great Western progress" (we occasionally do), but that much-vaunted progress of the West is merely a continuation of the progress that was begun in the East. It is highly doubtful whether the West would have been able to go ahead if it hgd not learned the rudiments of everything it knows in the sciidols of the East.

/The knowledge of the Greeks was not the result of cerebral spontaneous combustion. Mathematics and astronomy and architecture and medicine did not, like Pallas Athene, jump forth from the head of Zeus, armed from head to foot, ready for the glorious battle upon human stupidity. They were the result of slow and painful and deliberate growth, and the real pioneering work was done along the banks of the Euphrates and the Tigris.

From Babylon the arts and sciences travelled to Africa. Here the Egyptians took them in hand until the Greeks had at last reached a sufficiently high degree of civilization to appreciate the beauty of a geometrical problem and the loveliness of a perfectly balanced equation. From that moment on we can speak of a truly 'European' science. But that truly European science had had an Asiatic ancestor which had lived and prospered more than 2000 years before.

And Asia bestowed further blessings upon us. The domestic animals, the dog and the cat and the useful quadrupeds, the docile cow and the faithful horse, together with the sheep and the hog, were all of them of Asiatic origin. When we think of the part played by these useful creatures during the era before the invention of the steam-engine, we begin to realize the debt we owe to Asia. To which we must add the greater part of our bill-of-farc, for practically all of our fruits and vegetables, most of our flowers, and practically all of our poultry is of Asiatic origin and was brought to Europe by the Greeks, the Romans, or the Crusaders.

Asia, however, was not always a Lady Bountiful, carrying rich blessings from the banks of the Ganges and the Yellow River to the poor barbarians of the West. Asia could also be a terrible task-master. The Huns, who during the fifth century ravaged central Europe, were of Asiatic origin. The Tartars, who followed them seven centuries later and turned Russia into an Asiatic dependency to the everlasting detriment of all the other European nations, hailed from the desert regions of central Asia. The Turks, who during five long centuries caused so much bloodshed and misery and made eastern Europe into what it is to-day, were an Asiatic tribe. And another hundred years may see a united Asia once more upon the war path and eager to repay us for some of the things we have done to her children since Berthold Schwartz invented his gunpowder.

# Chapter XXXII

### THE CENTRAL ASIATIC HIGHLANDS

THE 17,000,000 square miles of Asia are divided into five unequal parts.

First of all, and nearest to the Arctic, lies the great plain which I mentioned when speaking of Russia. Next come the central highlands. Then the high plateaux of the south-west. Next the peninsulas of the south; and finally the peninsulas of the east. As I have already described the great Arctic plain, I can continue at once with the second part of the programme.

The central Asiatic highlands begin rather mildly with a series of low mountain chains which form more or less parallel lines running invariably from east to west or from south-east to north-west, but never from north to south. In many places, however, the crust of the earth has been badly broken and twisted and folded and tortured by great volcanic upheavals. Thus we get the irregular contours of the Yablonoi mountains east of Lake Baikal, the Khangai and Altai mountains west of Baikal, and the Tienshan mountains just south of the Balkash Lake. To the west of these mountains are the plains. To the east lies the high plateau of Mongolia, where the Gobi desert is situated, the home of the ancestors of Genghis Khan.

West of the Gobi desert lies the slightly lower plateau of east Turkestan or Sinkiang. It is the valley of the Tarim River, which aimlessly loses itself in the nearby lake of Lob-nor, famous through the discoveries of the Swedish traveller Sven Hedin. On the map the Tarim looks like a small desert brook. Yet it is one and a half times as long as the Rhine. For remember, Asia is the country of the gigantic proportions.

Just north of Turkestan there is a gap between the Altai and Tien-shan mountains. It is the land mentioned on our atlases as

Zungaria, and it leads up to the Kirghz steppes. It consists of an enormous valley which was the gateway through which all the desert tribes, the Huns, the Tartars, and the Turks, started upon their marauding expeditions against Europe.


South of the Tarim basin, due south-west to be more accurate, the landscape becomes exceedingly complicated. The Tarim basin is cut off from the valley of the Oxus or the Amu-Darya (which loses itself in the Aral Sea) by a high plateau, the Plateau of Pamir, also called the Roof of the World. The Pamir mountains, already known to the Greeks, were on the direct route from Asia Minor and Mesopotamia to China. They were a good deal of a barrier, but could be crossed by a few difficult mountain passes. These passes average between 15,000 and 16,000 feet in height. Remember that Mont Blanc is only a little over 15,000 feet high.

Then you get some idea of a mountainous territory where the passes lie at a higher altitude than the highest mountain tops of Europe and America, where the mountains themselves therefore dwarf anything we ourselves have to offer in the shape of crinkled globe-crust.

But the Pamir plateau is merely a beginning. It is a sort of terminal from which the big mountain-ranges radiate in all directions. There is the Tien-shan range, which I have already mentioned, running north-eastward. To the east there is the Kuenlun range, which cuts Tibet off from the Tarim basin. There is the Karakoram, which is short but very, very steep; and finally we have the Himalaya range, which in the south cuts Tibet off from India and which breaks all records for 'highest above sea-level,' with altitudes of nearly five and one-half miles, reached by both Everest (29,141 feet) and Kinchinjinga (28,146 feet).

As for the plateau of Tibet, with an average height of 15,000 feet, it is indeed the most elevated country in the world. The Bolivian plateau in South America is between 11,000 and 13,009 feet high, and supports a population of nearly three millions, whereas Tibet, which covers an area equal to one-fifth of that of Russia in Europe, has a population of about two million people.

This shows to what extremes of air-pressure the human body can accustom itself. Tourists who have crossed the Rio Grande know the discomforts they experience when they are allowed to spend a few days in the delightful Mexican capital, which is only 7400 feet high. They are warned beforehand not to hustle as they do at home, and to take it easy until their heart ceases to pump like a sledge-hammer whenever they walk a few yards. The Tibetans not only walk but they carry everything the country needs on their backs across mountain passes which are quite frequency too steep



THE HIGH PLATEAU OF TIBET

for mules and horses but which are the only connexion they have with the outside world.

Although Tibet is about two hundred miles further south than the semi-tropical island of Sicily, the snow remains on the ground for at least six months of every year and the thermometer not infrequently goes down to 30°. Nevertheless, this high plateau with its terrible wind storms, raging across the bleak salt-bogs *of* the south, its dust and snow and general discomforts of living, has become the home of an exceedingly curious religious experiment.

During the seventh century Tibet was merely a principality like so many other Asiatic States, ruled over by a king who lived in Lhasa, the City of God. One of these kings was converted to Buddhism by his Chinese wife. Since that day Buddhism has flourished in Tibet as nowhere else in Asia. Lhasa is to the Buddhists what Rome is to the Catholics, or Mecca to the Mohammedans—the holy of holies.

The Buddhism of Tibet is not the pure original doctrine of the gentle Indian prince who lived and died six centuries before the birth of Christ. It is the usual degenerate form, full of devils and spooks, and it has forgotten a great many of the noble teachings of the founder of that great Asiatic faith. But Tibet has been a bulwark of Buddhism which has been of great help in preserving that religion against the attacks of the Mohammedans from the west and the pagan creeds of southern India. Its uninterrupted success may in part have been the result of a very extraordinary arrangement which that Church provides for an almost automatic continuation of the institution of the Buddhistic papacy.

The Buddhists have always believed in the reincarnation of the soul. It follows that the soul of Gotama himself must continue somewhere on this earth. All that was necessary was to find him and make him head of all the faithful. Now it is well to repiember that Christianity, which is so much younger than Buddhism, has a great many ideas and institutions in common with its old neighbour and rival. Pious Buddhists were in the habit of eschewing the Devil and the flesh long before John the Baptist retired into the wilderness. Their monks practised celibacy, poverty, and chastity ages before Saint Simeon Stylites climbed his pillar at Telenasa, near Antioch, in Syria. They also exercised high political functions. During the reign of Kublai Khan, the grandson of Genghis Khan and an ardent convert to Buddhism, the abbots of an important Tibetan monastery were recognized as the political rulers of all Tibet. In return for this favour, the new Dalai Lama, in his quality of spiritual over-lord of the whole Buddhist world. officially crowned the Tartar Khan Emperor of Mongolia, just as Pope Leo III had crowned Charlemagne. In order to keep the dignity of Lama (or superior spiritual ruler) in the same family, the first Lamas broke the rules of celibacy and remained married until they had begotten a son to succeed them. But during the fourteenth century a great reformer arose among the Tibetan monks, a sort of Martin Luther of Buddhism. When he died, the


old monastic orders had been re-established in all their former rigour, and their head, the Dalai Lama (the Lama as big as the ocean), was once more recognized as their spiritual shepherd by one-quarter of all the people on earth. He was to be assisted in his task by the Pantshen Lama or Glorious Teacher, who was to be a sort of vice-pope. The method of succession has never been changed.

When either the Dalai Lama or the Pantshen Lama dies, the survivor sends for a list of all the male children born in Tibet immediately after the demise of his colleague, for the spirit of the dead man must now live in one of those babies. After prolonged prayers, three names are chosen, and these names are written on slips of paper. These are then thrown in a golden casket provided several centuries ago for the occasion by one of the Chinese emperors. Then the abbots of all the great monasteries of Tibet gather together in the immense palace of the Dalai Lama. There are 3000 such monasteries in the country, but only a few are big enough to send delegates to this Buddhistic college of cardinals. After a week of fasting and praying, they draw one name out of the golden casket. The child who bears that name is held to be the reincarnation of the Buddha and is surrendered to the monks to be prepared for his task.

His fate is not a very happy one. It is to the advantage of the powerful abbots to keep him in the background and to make him a weakling, so that he may do their bidding and let them live comfortably at the expense of the other two-thirds of the populace, who are not monks but who are engaged in some productive labour and must therefore support their spiritual mentors. Should the poor youngster prove 'difficult,' then there are several subtle ways and means to allow him to 'return to Paradise.' Does he come up to the expectations of his tutors, then he leads a terribly dull and monotonous existence until lack of exercise and boredom bring it to an end.

Nevertheless and notwithstanding, the system continues. Systems of that sort always do, whether 12,000 feet up in the air or at **sea-level.** As for the mountain-ranges which protect Tibet against its neighbours from the south, and which protect it so well

that until only a few years ago no foreigner had set foot upon this holy land of die living Buddha for more than seven hundred years, these mountain-ranges are so much in the public eye that they are better known and to a larger number of people than most of the mountains nearer home. For our time, which loves records, has cast an envious eye upon the last remaining mountain top of any importance that remains unsealed. Mount Everest was called after



THE MOUNTAIN GAP

the colonel of engineers who brought this part of the Himalayas into maps for the English geodetic survey, some time during the middle of the last century. It is 29,000 feet high, which makes it nearly twice as high as Mont Blanc. It has so far defied all attempts of man to reach the summit. The great Everest expedition in 1924 got to within a thousand feet of the top. Two men then volunteered to make the final climb. Armed with oxygen apparatus, they bade farewell to their companions and they were last observed when they were within 600 feet of the final pinnacle. After that silence!

But for ambitious mountaineers this is an ideal region. Being situated in the heart of Asia, the country of the Gigantic Dimensions, the mountains must of course assume proportions compared to which the Swiss Alps become little sand piles made by boys and



SOUTH AMERICA



THE PANAMA CANAL

girls playing on the beach. In the first place, these mountains of eternal snow, as the Hindus call them, are almost twice as wide as the Alps and cover thirteen times as much territory. Some of their glaciers are four times as long as the most important glacier of Switzerland. There are forty individual mountain tops of more than 22,000 feet height, and several of the mountain passes are more than twice as high as those of the Alps.

Like all other parts of the Great Fold which runs all the way from Spain to New Zealand, the Himalayas are of comparatively recent date (even younger than the Alps), and count their age in millions of years and not in hundreds of millions. It will take a great deal of frost and wind and rain to destroy them and reduce them to flat country, but the forces of Nature, hostile to rock formations, are busily engaged. Already the Himalayas are cut into irregular chunks by the deep ravines of half a hundred brooks and rivers. The Indus, the Ganges, and the Brahmaputra, the three most important rivers of India, help this labour of disintegration along at a merry pace.

Politically speaking, too, the Himalayas, with their tremendous length of 1500 miles, offer a more diversified spectacle than any other mountain-range. For they are not merely the natural frontier between two adjoining countries, as are the Alps and the Pyrenees. They happen to be so wide that quite a number of independent States are tucked away in them. For instance, Nepal, the home of the famous Gurkhas, who have retained a certain degree of independence, is almost four times as large as the republic of Switzerland and has almost 6,000,000 inhabitants. Kashmir, where our grandmothers got their shawls, which is now part of the British domains, has an area of some 84,000 square miles with a population of over 3,000,000.

Finally, if you will look once more at the map you will see a curious thing in regard to two of the big rivers, the Indus and the Brahmaputra. They do not run down from the Himalayas as, for instance, the Missouri runs down from the Rockies. Instead they rise behind the main chain of the Himalayas and flow parallel to the mountain chain for a long way before cutting a course across it, much in the same way as do the Rhine and the Rhone in the Alps.

The Indus originates between the Himalayas and the Karakoram ridge. The Brahmaputra flows first from west to east through the plateau of Tibet. Then it makes a sharp turn and starts upon that short voyage from east to west to join the Ganges which runs through the heart of the broad valley between the Himalayas and the plateau of Deccan, in the central part of the Indian peninsula.

Running water, of course, has a terrific erosive power, but it does not seem likely that these two rivers could have dug their way through the Himalayas if they had begun to flow after the mountains had been made. And we are therefore obliged to draw the conclusion that these rivers must be older than the mountains. The Indus and the Brahmaputra were there before the crust of the earth began to heave and groan and very slowly produced those gigantic folds which were to become the highest mountain-ranges of the modern world. But their growth was so slow (time is after all only an invention of man, eternity is timeless) that the rivers, by dint of their erosive energies, managed to remain on the ground floor, so to speak.

There are geologists who claim that even now the Himalayas are still gaining. Since the thin concrete shell on which we live contracts and expands like the skin of our body, these geologists may be right. The Swiss Alps, as we know, are travelling slowly from east to west. The Himalayas, like the Andes of South America, may be moving upward. There is only one law in the laboratory of Nature which holds good for all creation—there must be constant change, and the punishment for those who fail to obey it is death.

## Chapter XXXIII

#### THE GREAT WESTERN PLATEAU OF ASIA

FROM Pamir in the centre, a wide mountain-range—which is really nothing but a series of high plateaux—runs due west until at last it is stopped by the waters of the Black Sea and the Aegean.

These plateaux have familiar names, for they have played a most important part in the history of human progress. I might go a little further and say *the* most important *role*. For unless all our present ethnological speculations are wrong, these highlands and valleys between the Indus river and the shores of the eastern Mediterranean were not only the nursery which hatched that branch of the human race to which we ourselves happen to belong, but they also acted as a sort of grammar school in which we learned the rudiments of those sciences and the first principles of those moral tenets which eventually were to set Man apart from the rest of the animal world.

In order of their succession, the first of these highlands is the plateau of Iran. It is a vast salty desert about 3000 feet high entirely surrounded by high mountain-ranges. Even in the north, where it borders upon the Caspian Sea and the Turanian desert, and in the south, where it borders upon the Persian Gulf and the Arabian Sea, there is not a sufficient amount of rainfall to give this region a single river worth the name. Baluchistan, separated from India proper by the high Kirthar range, and since 1887 part of the British domains, has a few indifferent streams which lose themselves into the Indus river, but its deserts have been feared ever since a greater part of Alexander's armies perished there from thirst on the way back from India.

Afghanistan, which was so much in the limelight a few years ago when it fell into the hands of a ruler who tried to advertise himself and his country by a very spectacular trip through Europe,

has a river, the Helmund. This begins in the Hindu Kush, one of the high mountain-ranges that radiate soudiward from Pamir and which loses itself in the salty Lake of Seistan on the border between Persia and Afghanistan. Afghanistan, however, enjoys a much better climate than Baluchistan, and in many other ways this country is of much greater importance. The original trade-route between India and northern Asia and Europe ran through the heart  $Q\{$  this country. It went from Peshawar, the capital of the north-west frontier province, to Kabul, the capital of Afghanistan, by way of the famous Khyber Pass, and then crossed the high Afghan plateau until it reached Herat in the west.

Over fifty years ago Russia and England began their fight for the ultimate control of this buffer State. As the Afghans happened to be excellent fighting men, those peaceful penetrations from soudi and north had to be accomplished with more than the usual care and circumspection. The disaster of the first Afghan war of 1838-1842, when a mere handful of English returned to tell how all the others had been massacred during the attempt to force an unpopular ruler upon the unwilling Afghan people, was never quite forgotten; and thereafter England proceeded across the Khyber Pass with careful tread. But when the Russians in 1873 occupied Khiva and were known to be heading for Tashkend and Samarkand, the English from their side were forced to make some move lest they should wake up one morning to hear the armies of the Tsar doing a little practice shooting on the other side of the Sulaiman Mountains. And so, while his Imperial Majesty's representatives in London and her Britannic Majesty's representatives in St Petersburg were assuring the respective imperial and royal Governments that their intentions towards Afghanistan were wholly unselfish and of a most respectable and laudatory nature, the engineers of both Governments were working on elaborate plans to bless poor Afghanistan, "cut off by cruel Nature from direct access to the sea," with a railway system that should henceforth allow the benighted Afghans to partake at first hand of the blessings of Western civilization.

The World War unfortunately interfered with these projects. The Russians got as far as Kushk (near Herat), from where to-day you may travel by rail via Merv in the Turkoman Socialist Soviet Republic to the harbour of Krasnovodsk on the Caspian Sea and thence by boat to Baku and western Europe. Another line runs from Merv by way of Bokhara to Kokand in the Uzbeg Republic and is to continue from there to Balkh. Balkh is at present a third-rate village, situated among the vast ruins of that ancient Bactria which 3000 years ago was as important as Paris is to-day. It was the original centre of that highly ethical religious movement started by Zoroaster (or Zarathustra) which not only conquered Persia and penetrated as far as the Mediterranean, but which in a modified form was so popular among the Romans that for a long time it was one of the most serious rivals of Christianity.

England meanwhile has been pushing her railway from Hyderabad to Quetta in Baluchistan, and from there towards Kandahar, where in 1880 the British avenged themselves for their defeat of the first Afghan war.

But there is still another part of the Iranian plateau which deserves some attention. To-day it is merely the shadow of its former greatness, but it must have been an extraordinarily interesting land when the name of Persia stood for all that was most excellent in painting and literature, and above all things in the difficult art of living. The first period of glory came six centuries before Christ, when Persia was the centre of an empire which reached all the way from Macedonia to India. This was destroyed by Alexander, but five hundred years later, under the dynasty of the Sassanids, the Persians restored the ancient realm of Xerxes and Cambyses. They restored the Zoroastrian faith in all its former purity, collected the sacred writings into one volume, the famous *Zend-Avesta*, and made the desert flower with the roses of Ispahan.

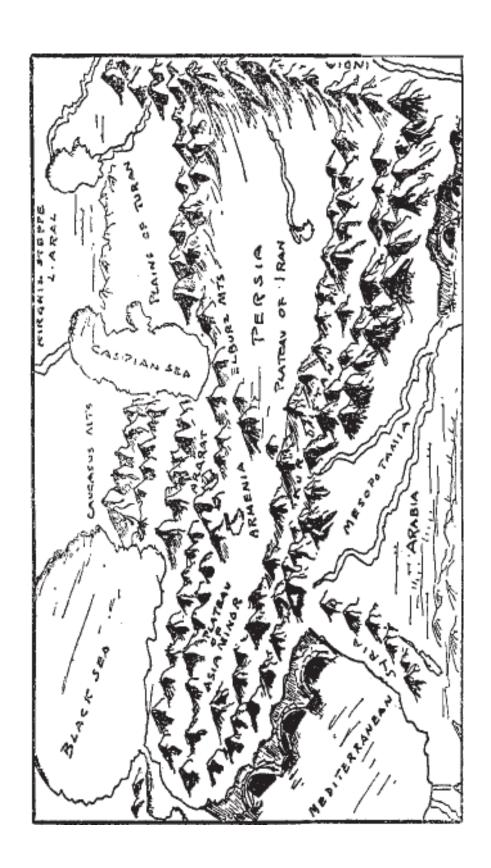
Early during the seventh century the Arabs conquered Persia and Mohammed defeated Zoroaster. But if it *is* true that one shall know a country by its literature, then the works of Omar, the tent-maker's son from Nishapur, bear witness to the exquisite taste that flourished once upon a time in these desert lands between Kurdistan and Khorasan. A professor of mathematics,

dividing his time between algebra and quatrains upon the delights of love and the beauties of old red wine, is a phenomenon of such rare occurrence that only a civilization both wise and mellow would have tolerated his presence in the hallowed halls of pedagogy.

To-day's interest, however, in Persia is of a more prosaic nature. The country has oil, and that is about the worst thing that could possibly happen to a nation too weak to defend its own interests. Theoretically speaking, the natives of any given place are supposed to be the chief beneficiaries of the treasures that lie hidden beneath their ancestral graveyards. In practice it works out differently. A few of die Shah's intimate friends in far-away Teheran grow rich from granting concessions, and several thousand men and women living near the wells may find occasional employment at pretty meagre wages. But the rest goes to the foreign investor who thinks Persia is the name of a rug or a cat.

Unfortunately, Persia seems to be one of those countries which will always be poor and badly administered. Its geographical situation is very little of a blessing and very much of a curse. It is a desert, but when a desert is situated on the main road, which in turn is part of a land bridge connecting two of the most important parts of the world, then that desert will for ever be a batdefield and a bone of contention between opposing interests. And what I have just said of Persia holds true of this entire western part of Asia.

The final highlands in the chain of plateaux that run all the way from Pamir to the Mediterranean are Armenia and Asia Minor. Armenia, the westward continuation of the great platform of Iran, is a very old land, old in the formation of its volcanic soil and old in the suffering of its people. It is another bridge country. Whosoever wanted to wander from Europe to India had to pass through the valleys of the high Kurdistan mountains, and among those travellers have been some of the most notorious cut-throats of all time. Its history goes back to the days of the Deluge. It was on the top of Mount Ararat, the highest mountain of this entire region, which rises nearly 17,000



feet above sea-level and almost 10,000 feet above the plain of Erivan, that Noah's ark landed when the waters of the earth had begun to recede. This we know for certain because when Sir John de Mandeville visited these regions in the beginning of the fourteenth century he still found parts of the old craft lying near the top. But when the Armenians themselves, who belong to the racial group of the Mediterranean and who therefore are our very near cousins, moved into these hills is still quite uncertain. At the recent rate of extinction, however, there soon won't be any of them left.

It is the proud boast of the Armenians that their King, Tiridates the Great, was the first of all the kings of the earth to be converted to Christianity. Ever since that time the Armenian Christians have been carrying on a desperate struggle for existence, sometimes with their neighbours, such as the Persians and the Arabs, sometimes with their conquerors, such as the Mongols and the Turks. They enjoyed a brief flowering season of prosperity in the ninth and tenth centuries, when they built at Ani, on the bank of the river Arpa, a capital city whose ruins are still one of the marvels of Asia Minor—a land unusually rich in ruins. During the nineteenth century the ancient homelands of the race were rather unequally divided between Russia and Turkey. The Turks did their best—and a very good best it was—to wipe out their Armenian subjects by means of periodic, large-scale massacres; but at the same time Turkey did not disdain to make use of the commercial gifts of these people, who in many ways resemble the Jews, and are disliked for much the same reasons.

During the Great War the Armenians lent their aid—for what it was worth—to the Allies, confident that an Allied victory would mean their liberation from the Turkish yoke for ever. They hoped, though with how much reason only international diplomacy knew, that America might accept a mandate for their country under the League of Nations. The Russian revolution and the refusal of the United States to enter the League brought these hopes to naught.

When the fighting came to an end, it is small cause for surprise that the surviving Armenians wished a plague upon all of their tormentors and joined the Soviet Union. They were allowed to form the republics of Azerbaijan and Armenia, between the Caspian and the Black Sea at the foot of the Caucasian Mountains, which Russia had added to its territory during the first half of the nineteenth century.

Then, turning from die traditional victims of Turkish wrath to the Turks themselves, we wander a little farther westward and enter the plateau of Asia Minor.

Asia Minor, once merely a province of the empire of the old Sultan, is to-day all that remains of the Turks' dream of world conquest. On the north it is bounded by the Black Sea, on the west by the Sea of Marmora, the Bosporus, and the Dardanelles, which cut it off from Europe, and in the south by the Mediterranean, from which the interior is separated by the Taurus mountains. Across this territory, which is considerably lower than Iran, Persia, or Armenia, runs a famous railway, the so-called Bagdad railway, which has played such an important part in the history of the last thirty years. For both England and Germany wanted to have the concessions for the line that was to connect Constantinople with Bagdad on the Euphrates and Smyrna, the great harbour of the Asiatic west coast, with Damascus in Syria and with Medina, the holy city of the Arabs.

No sooner had these two nations reached a compromise than French capital insisted upon a share in die future revenue. The French were thereupon given the northern part of Asia Minor, where Trebizond, the export harbour for Armenia and Persia, was still waiting for suitable communications with the west. Foreign engineers then began to survey their roads through these ancient lands where the Greek philosophers of the Athenian colonies had first speculated upon the true nature of man and the universe, where solemn Church councils had given the world the iron-bound faith by which the people of Europe had lived for over a thousand years, where Paul of Tarsus was born and where he had preached, where Turk and Christian had fought for the supremacy of the Mediterranean world, and where in some forsaken desert hamlet an Arab camel-driver had dreamed his first dreams of being Allah's one and only prophet.

This railway as planned was to keep well away from the coastline, skirting those legend-haunted seaports of ancient and medieval history—Adana and Alexandretta and Antioch and Tripoli and Beirut and Tyre and Sidon and Jaffa, the only harbour of the rocky land of Palestine—and devoting itself chiefly to the mountains.

When the war broke out, the railway played exactly that part which the Germans had expected. The railway, with its excellent German equipment, together with the presence of two big German batdeships in Constantinople, were two highly practical considerations' which played a most important part in deciding the Turks to join the Central Powers rather than the Allies. And how well that line had been planned from a strategical point of view was shown during the next four years. For the world learned to its surprise that the Turk made as good a soldier in 1918 as he had done in 1288 when the Seljuk Turks conquered the whole of Asia and cast their first longing glances across the Bosporus at the then impregnable walls of imperial Constantinople.

Up to then that mountainous plateau had been quite well-to-do. For Asia Minor, although part of the land bridge between Asia and Europe, had never quite suffered the fate of Armenia and the Persian plateau of Iran. This had been due to the fact that Asia Minor was not only part of a commercial high road but also the terminal station for all the routes leading from India and China to Greece and Rome. For when the world was still young, the most active intellectual and commercial life of the Mediterranean was not to be found in Hellas itself. It flourished among the cities of western Asia which the Greek cities of the mainland had converted into Greek colonies. Where the ancient blood of Asia had mingled with the new race until it produced a mixture that for sheer intelligence and sharpness of wit had rarely found its equal. Even in the modern Levantines, of highly unsavoury reputation in regard to business integrity and general honesty, we can detect traits of the old stock which for half a thousand years had been able to hold its own against its many enemies.

The final disintegration under the rule of the Seljuks was

inevitable. As a degenerative force the Turks have always been without a single rival. But to-day this small peninsula is practically all that remains of the ancient glories of the Ottoman Empire. The Sultans themselves are gone. Their ancestors, after residing for almost a century in Adrianople, the only other Turkish city left in Europe outside of Constantinople, had moved to the latter city in 1453, and from there had ruled a territory which



JERUSALEM

included the whole of the Balkans, all of Hungary, and the greater part of southern Russia.

Four centuries of inexpressible mismanagement sufficed to ruin this empire and make it what it is to-day. Constantinople (Istanbul), the oldest and most important example of a commercial monopoly which for thousands of years held the key to the grain trade of southern Russia, that same Constantinople so favoured by Nature that its harbour came to be known as the Golden Horn, the Horn of Plenty, so filled with fish that no one ever need go hungry, was reduced to the rank of a third-rate provincial city. For the masters of the New Turkey, who had salvaged what was left when Peace was declared, wisely concluded that the degenerate

background of Constantinople, a hodge-podge of Greeks and Armenians and Levantines and Slavs and the accumulated riff-raff of all the Crusades, was not the place from which to try the well-nigh impossible task of rejuvenating the Turkish people and turning them into a modern nation. They therefore chose themselves a new capital, the city of Angora, in the heart of the Anatolian Mountains, more than two hundred miles east of Constantinople,

Angora was old, very old. Four hundred years before our era a tribe of Gauls had lived here, the same sort of Gauls who afterwards took possession of the plains of France. It had passed through all the vicissitudes of all the cities situated on this main road of trade. The Crusaders had captured the city. The Tartars had done likewise. Even as late as 1832 an Egyptian army had destroyed that whole neighbourhood. But it was there that Kemal Pasha founded the capital city of his new fatherland. He purged it of all the elements that could not be assimilated. He swapped his Greeks and Armenians for Turks who lived in these other countries. He built up his army and his credit with equal brilliance. And he made the New Turkey a going concern, though Heaven knows the mountains of Anatolia, after fifteen centuries of warfare and neglect, yield little enough that is considered of any value to a Western banker who is looking round for possible prospects in the loan market.

All the same, Asia Minor is generally recognized as being of the utmost importance for the future trade between Asia and Europe. Smyrna is regaining the position it already held when the Amazons, the female warriors of the ancient world, ruled this part of Asia and founded their curious State in which all male children were put to death, and in which no man was allowed to set foot except once a year and then exclusively for the purpose of continuing the race.

Ephesus, where Paul still found the natives worshipping the image of the Chaste Diana, the ideal goddess, by the way, for a race of Amazons, has disappeared from the face of the earth, but the adjacent region may become one of the most lucrative fig gardens of the world.

Farther towards the north, past the ruins of Pergamum (the great literary centre of the ancient world, which gave us our word parchment), the railway skirts the plain of Troy to connect with Pandemia on the Sea of Marmora. Panderma is only a day's trip by boat from Scutari, where the famous Orient Express (London—Calais—Paris—Vienna—Belgrade—Sofia—Constantinople) has connexions with the trains that run to Angora and Medina and those which *via* Aleppo—Damascus—Nazareth—Ludd (change cars for Jerusalem and Jaffa)—Gaza—Ismailia—Kantara connect with Suez, and thence up the Nile as far as the Sudan.

If it had not been for the Great War, that road could have been made profitable by transporting goods and passengers for India and China and Japan from western Europe by rail as far as Suez, and then sending them the rest of the way by ship. But by the time the damage of the four years' fighting has been repaired the aeroplane will probably be in general use for passenger traffic.

The eastern part of Asia Minor is inhabited by the Kurds, the ancient enemies of the Armenians. The Kurds, like the Scots and most mountain peoples, are divided into clans and have too much individual pride to take kindly to a commercial or an industrial civilization. They are a terribly old race, already mentioned in the cuneiform inscriptions of the Babylonians and by Xenophon in his *Anabasis* (what a dull book!). They belong to the same original stock as we do, but they have been converted to Mohammedanism. As such they have never trusted their Christian neighbours, but this holds good of all the other Moslem States that were founded in consequence of the Great War, and not without cause, as all of us who lived during those days, when \* official misstatements' were part of national strategy, have every reason to remember.

When Peace was finally declared nobody was satisfied, and many new feuds and quarrels were added to the old ones, all the more as several European powers now installed themselves as <sup>1</sup> mandatory rulers' over parts of the old Turkish Empire, and proved to be but little less cruel in their dealings with native races than the Turks had been.

The French, who had invested a great deal of money in Syria, took hold of Syria, and a French High Commission, amply supplied with money and troops, undertook to rule the three million-odd Syrians who most certainly had not asked to be turned into a European 'mandate/ which meant a colony but with a slighdy less offensive name. Soon different elements that had been part of the old Syria were beginning to forget their dislike for each other in one common hatred for the French. The Kurds made peace with their hereditary enemies, the Roman Catholic Maronites of Lebanon (the old home of the Phoenicians), and the Christians ceased to maltreat the Jews, and the Jews ceased to despise both Christians and Mohammedans, and the French were obliged to erect a great many gallows in order to maintain themselves. But order apparently has been re-established, and Syria is rapidly becoming another Algeria. That does not mean that the people like their mandatory rulers any better than before, but merely that the leaders have been hanged and the others lack the courage to go on fighting.

As for the valley of the Tigris and the Euphrates, it was elevated to the rank of a monarchy, and the ruins of Babylon and Nineveh are now part of the Kingdom of Iraq. But the new potentates hardly enjoy the freedom of action of Hammurabi or Assur-Bani-Pal. Iraq has now become a member of the League of Nations.

As for Palestine (the land of the Philistines), which is also part of this region, it is so strange a country that I shall have to be very short about it for fear of filling the rest of this book with a description of a little State no larger than some ninth-rate European principality like Schleswig-Holstein, but which somehow or other has played a greater part in human history than many a first-class empire.

The original ancestors of the Jews, after leaving their miserable villages in eastern Mesopotamia, and after wandering through the northern part of the Arabian desert, and crossing the plains between Mount Sinai and the Mediterranean, and spending a few centuries in Egypt, finally retraced their steps. They stopped when they had reached the narrow strip of fertile land between

the mountain ridge of Judea and the Mediterranean and engaged in bitter warfare with the original natives, whom they finally deprived of a sufficient number of villages and cities to found an independent Jewish State of their own.

Their lives cannot have been very comfortable. the Philistines, non-Semitic setders from the island of Crete, were in full possession of the coastal region. In some respects this was an advantage, for this plain was a great route between the empires of the Near East. Secure amid the hills, the Jews were able to develop their nationality and their religion. When they began to play a part in the politics of rival empires, they lost first their unity and then their liberty, and once more became exiles in a strange land. In the east, one of the strangest natural phenomena of which we have any record, an enormous rift in the rocks running a straight course from north to south and going as deep as 1300 feet below sea-level, separated their country from the rest of Asia. This sink, which is very much to-day as it was when John the Baptist chose it as his place of residence, begins in the north between the Lebanon and the Anti-Lebanon, and follows the valley of the Jordan, the Lake of Tiberias or Sea of Galilee, which is 680 feet below sea-level, the Dead Sea, which is 1292 feet below sea-level, and from there (for the River Jordan stops dead in the Dead Sea, which contains 25% salt on account of the constant evaporation) through the ancient land of Edom (where the Moabites lived) to the Gulf of Akaba, a branch of the Red Sea.

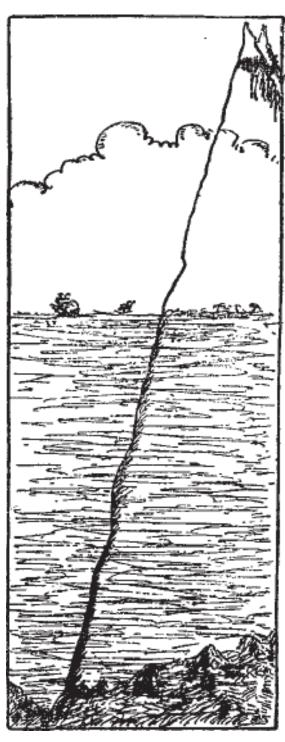
The southern part of this sink is one of the hottest and most desolate regions of the world, full of asphalt and sulphur and phosphates and other diabolical ingredients which modern chemistry has made highly profitable (just before the Great War the Germans founded a formidable Dead Sea Asphalt Company), but which must have inspired the people of long ago with horror and fear, and which made them attribute the destruction of Sodom and Gomorrah by an ordinary earthquake to an act of divine vengeance.

The sudden change of climate and scenery when they had crossed the mountain ridge of Judea, which runs parallel with

this great rift, must have made a tremendous impression upon the earliest invaders from the east, and probably inspired that jubilant cry of a land " flowing with milk and honey." For the modern visitor to Palestine will find very little milk and the bees apparently have long since died. That, however, is not due to a change in the climate, as one hears so often said, for the climate to-day seems little different from the climate in the days when the disciples of Jesus wandered from Dan to Beersheba without hothering much about the problem of their daily bread and butter, since there were enough dates and there was enough native wine for the simple needs of all travellers. But the Turks and the Crusaders between diem played the *role* of climate. The Crusaders began by destroying whatever remained of the old irrigation works which had been built during the days of independence and during the centuries of Roman domination. The Turks had, as usual, done the rest. A soil which only needed water to bring forth rich harvests was systematically neglected until nine-tenths of the farmer populace had either died or moved away. Jerusalem became a sort of Bedouin village where a dozen Christian sects and their Mohammedan neighbours were for ever engaged in far from edifying quarrels. For to the Mohammedans Jerusalem is also a very holy city. The Arabs consider themselves the direct descendants of that unfortunate Ishmael who, together with his mother Hagar, was driven into the wilderness by Abraham at the request of the latter's wedded wife, the redoubtable Sarah.

But Ishmael and Hagar had not perished of thirst, as seems to have been Sarah's little plan. Ishmael had married an Egyptian girl and had become the founder of the whole of the Arabian nation. To-day therefore he and his mother lie buried' just outside the Kaaba, the centre of the most holy of all places of worship in Mecca, which all Mohammedans must visit at least once during their lifetime no matter how difficult the voyage or how far the distance that separates them from that hallowed spot.

As soon as the Arabs had conquered Jerusalem they erected a mosque over the rock upon which, according to tradition, their distant cousin Solomon, another direct descendant of Abraham,



THE DISTANCE BETWEEN THE HIGHEST MOUNTAIN TOP AND THE LOWEST OCEAN DEPTH IS I I ½ MILES, OR  $^{1}\!/_{700}$  OF THE EARTH'S DIAMETER

had built his famous temple. That happened Heaven only knows how many centuries ago. But the fight for the ownership of that rock and the walls around it, part of which is the traditional "wailing wall" of the orthodox Jews, is responsible for the continual quarrels between the two races that now make up the population of the Palestinian mandate.

And what can one hope for the future? When the English captured Jerusalem they found the people of Palestine to consist of 70% Moslems (Syrians and Arabs) and 30% Jews and Gentile Christians. The English, as the rulers of the largest Mohammedan empire of the modern world, could not afford to hurt the feelings of so many of their loyal subjects, and dared not surrender half a million Palestinian Moslems to the mercies of two hundred thousand Jews and others who had many entirely justifiable axes to grind.

The result was the usual post-Versailles compromise which satisfied nobody. Palestine to-day is a British mandate, and British troops maintain order between the different nationalities. The High Commissioner is British, but the country does not enjoy that complete political independence of which Lord Balfour had spoken so eloquendy, but also so vaguely, when at the beginning of the Palestine campaign he referred to those regions as the future home of the Jewish race.

Matters would become a great deal simpler if the Jews themselves knew what they wanted to do with the old mother country. The orthodox Jews of eastern Europe, and especially those of Russia, want to keep it as it is now, a vast theological seminary with a little museum of Hebrew antiquities. The younger generation, remembering the wise words of the Prophet " to let the dead bury their dead," and feeling that too much weeping about the past joys and glories of bygone days is apt to interfere quite seriously with the glories and the joys of to-morrow, hope to make Palestine into a normal, modern state, something like Switzerland or Denmark, a going concern of men and women who have rid themselves of the memories of the Ghetto, and who are more interested in good roads and good irrigation canals than in squabbling with their Arab neighbours about a few old

stones which may or may not have been the well from which Rebecca drew the water, but which are now merely a hindrance to progress.

Since most of Palestine consists of rolling territory with a decided slope from east to west, it is indeed possible to reclaim the neglected and exhausted soil for purposes of agriculture. The sea winds which blow the greater part of each day spread their heavy dew across the entire landscape and make it ideally fit for the cultivation of olives, and Jericho, the only city of any importance ever built in the terrible Dead Sea region, may once more become a centre for the trade in dates.

And as the soil of Palestine contains neither coal nor oil, it will escape die attentions of the foreign promoter, and it will be allowed to work: out its own problems as Yahweh and the Mohammedan majority will permit.

#### Chapter XXXIV

# ARABIA-OR WHEN IS A PART OF ASIA NOT A PART OF ASIA?

ACCORDING to the maps in our ordinary adases and according to the handbooks on geography, Arabia is a part of Asia. But the proverbial visitor from Mars, ignorant of the history of our planet, would probably come to a different conclusion and would decide that Nejd, the famous Arabian desert, is jeally nothfug but a continuation of the Sahara, from which it is separated by an inconsequential and rather shallow bay of the Indian Ocean known as the Red Sea.

This Red Sea is almost six times as long as it is wide and full of reefs. Its mean depth is about three hundred fathoms, but where it connects with the Gulf of Aden, which is really part of the Indian Ocean, the depth varies between only two and sixteen fathoms. It is possible that the Red Sea, which is full of little volcanic islands, was originally an inland lake which did not get elevated to the rank of a sea until the Strait of Bab-el-Mandeb was formed.

As for the Arabs themselves, they seem to have no desire to be either African or Asiatic, for they call their country "the island of the Arabians," which is rather a large order for a piece of territory six times as large as the whole of Germany. The number of inhabitants is not at all in proportion to the size of their country. It is less than that of Greater London. But the original ancestors of these 7,000,000 modern Arabs must have been possessed of extraordinary physical and mental qualities, for they have been able to impress themselves upon the world at large in quite an extraordinary fashion, and that without the slightest assistance from Mother Nature.

In the first place, they lived in a country with a climate that

ARABIA 309

is not fit for human beings. Not only is this continuation of the Sahara Desert completely deprived of rivers, but it is also one of the hottest places on earth, except in the extreme south and east, where the coast is so damp and moist as to be practically uninhabitable for Europeans. But in the centre of the peninsula and in the south-west, where the mountain-ranges reach a height of over 6000 feet, the life of both man and beast is made intolerable by those sudden changes in temperature which take place immediately after dark and which cause the thermometer to fall from 80 ° to 20 ° in less than half an hour's time.

If it were not for the underground water the interior would be entirely uninhabitable. As for the coastal regions, they are not much better off, except the territory immediately north of the British setdement of Aden.

From a commercial point of view, however, the whole peninsula is not worth as much as the lower part of the island of Manhattan. But the island of Manhattan will have to do a great deal better than it has done so far if it desires to equal Arabia in its general influence upon the cultural development of the world.

Curiously enough, the Arab peninsula has never been a country as France and Sweden are countries. As a result of the irresponsible promises made to everybody and everything during the Great War when the Allies were badly in need of a few extra men, a baker's dozen of so-called independent States now stretch all the way from the Persian Gulf to the Gulf of Akaba, and even farther northward where Transjordania, ruled by an Emir who takes his orders from Jerusalem, separates Palestine from the Syrian desert. But most of them are mere names like El Hasa and Oman, along the Persian Gulf, Hadramut in the south and Yemen and Asir along the Red Sea, just south of El Hejaz, which is perhaps the only one of any importance. For the Hejaz not only has a railway of its own (the final part of the Bagdad road which now runs as far as Medina and which eventually will be continued to Mecca) but it also is in control of the two holy cities of the Moslem world, Mecca, the place where Mohammed

was born, the Bethlehem of the Moslems, and Medina, where he lies buried.

Neither of these two oasis cities amounted to much early in the seventh century when they became the centre of such stirring events. Mohammed, who was responsible for their fame, was born in 567 or 569, several months after the death of his father. Soon afterwards his mother died too, and he was thereupon entrusted to the care of an impecunious grandfather. At an early age he became a camel-driver and travelled all over Arabia with the caravans who hired his services. He may even have crossed the Red Sea, and there is a possibility that he visited Abyssinia, which was then trying to turn Arabia into an African colony (and having an easy time of it, as the different desert tribes hated each other too cordially to be able to put up a concerted hated.

At an uncertain age he married a widow. Her property allowed him to give up his wandering life and open a little store of his own, dealing in grain and camel-feed. Like many other people suffering from epileptic fits, he had strange hallucinations when in a state of semi-consciousness, and, like many other people affected by that unpleasant ailment, he tried to console himself for his unfortunate affliction by telling his neighbours that he had gone into a trance in order to receive a revelation from God. Not being a man of great originality of thought, he did not find it easy to develop some definite and new system of religion of his own. He vaguely talked about restoring the ancient faith of Abraham and Ishmael. For a time he even seems to have played with the idea of adapting the Christian faith to the needs of his wild neighbours, who would never have listened to anyone talking to them of meekness and asking them to turn the other cheek to their enemies. In the end, and under the pressure of his Meccan neighbours, who laughed rather heartily at the vegetablevendor turned prophet, and who threatened his life when he began to take himself a bit too seriously, he fled to Medina and there he started upon his career as a preacher in all seriousness.

I cannot go into details about his doctrines. If you are interested buy a Koran and try to read it, though you will find it heavy

ARABIA 311

going. Suffice it here to state that as a result of Mohamiried's labours the different Semite tribes of the great Arabian desert suddenly became conscious of having to fulfil a mission. In less than a century they had conquered all of Asia Minor and Syria and Palestine, together with the whole of the northern coast of Africa and Spain. Until the end of the eighteenth century they were a constant menace to the safety of Europe.

Well, a people who could do all that, and in only a few years, must have been possessed of extraordinary mental and physical abilities. According to all those who have ever had anything to do with them (including Napoleon, who was a bad judge of women, but who knew a good soldier when he saw one) the Arabs are terrific fighters, and their medieval universities in Spain were concrete proof of their intellectual gifts and their interest in science. Why in the end they should have lost so much of their former prestige I could not say. It would be very easy here to indulge in a few high-sounding theories about the influence of the geographical background upon the character of men, and then prove that desert tribes have always been great world conquerors, but there are just as many desert people who have never amounted to anything. Also there are just as many mountaineers who have done all sorts of wonderful things. And then again there are other mountaineers who have never risen far above the ranks of drunken and careless and lazy loafers. No, I am sorry, but I have never been able to draw a single general moral lesson from success or the lack thereof on the part of any nation.

But what has happened once may happen again. The great reform movement of the middle of the eighteenth century which purged Mohammedanism of all forms of idolatry and which gave rise to the puritanical sect of the Wahhabites with their insistence upon frugal and simple living may cause the Arabs to go on the war-path once more; and if Europe continues to waste its strength on civil warfare they may become as dangerous to us as they were twelve centuries ago, Their terrible peninsula is a vast reservoir of 'hard people/ of people who rarely smile, who rarely play, who take themselves with dignified seriousness, and who cannot be corrupted by the pleasant prospects of material

wealth because their needs are so simple that they have never felt **the** lack of anything better.

Such nations are ever a potential source of danger. Especially when they have a just reason to feel themselves aggrieved. And in the case of Arabia, as in that of all Asia, Africa, America, and Australia, the White Man's conscience is not quite as clear as we might wish.

### Chapter XXXV

# INDIA, WHERE NATURE AND MAN ARE ENGAGED IN MASS-PRODUCTION

A LEXANDER THE GREAT was the first European to discover India. That happened three hundred years before the birth of Christ. But Alexander did not get very far beyond the Indus River, and although he crossed the Punjab, the home of the Sikhs, he never penetrated the heart of the country of the true Hindus, who lived then, as they do now, in the wide valley of the Ganges, situated between the Himalayas in the north and the plateau of Deccan in the south. Eighteen centuries had to go by before the people of Europe got their first reliable information about this wonderland of Marco Polo. That happened when the Portuguese Vasco da Gama reached Goa on the coast of Malabar.

Once the sea route from Europe to the land of the spices and the elephants and the golden temples had been established, information poured in upon the geographers at such a vast rate that the map-makers of Amsterdam were kept working overtime. Since then every nook and corner of the teeming peninsula has been thoroughly explored. This is the lie of the land in as few words as possible.

, In the north-west India is cut off from the rest of the world by the Khirthar mountains and the Sulaiman range which run from the Arabian Sea as far as the Hindu Kush. In the north the barrier consists of the Himalayas which run in a semicircle all the way from Hindu Kush to the Gulf of Bengal.

Please remember that everything connected with India is on a scale which dwarfs the geographical proportions of Europe and makes them look almost ridiculous. In the first place, India itself is as large as all of Europe outside Russia. The Himalayas, if they were a European mountain-range, would run from Calais to the

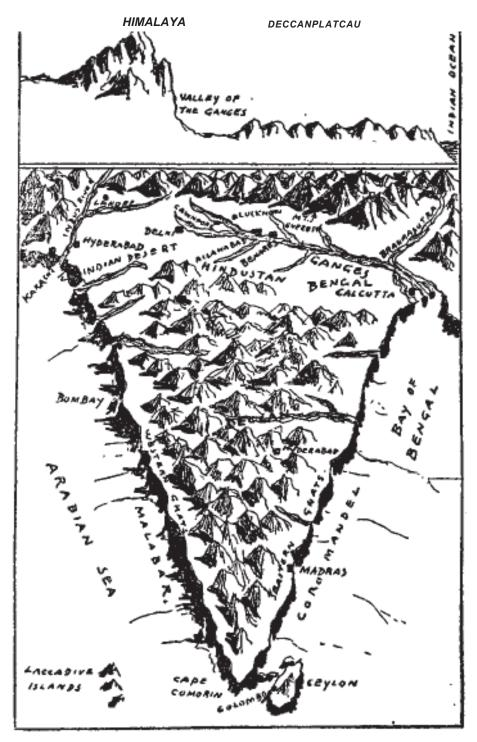
Black Sea. The Himalayas have forty peaks which are higher than the highest mountain of Europe. Their glaciers are on the average four times as long as the glaciers of the Alps.

India is one of the hottest countries on earth, and at the same time in several parts it has the records for the world's annual rainfall (nearly 500 inches per annum). It has a population of 350,000,000 people who speak 150 different languages and dialects. Nine-tenths of them still depend for their livelihood upon their own crops, and when the annual rainfall is insufficient they die of starvation at a rate of 2,000,000 per year. (I am giving you the figures for the decade between 1890 and 1900.) But now that the English have stamped out the plague, have made an end to inter-racial warfare, have built vast irrigation works and have introduced the first rudiments of hygiene (paid for of course by the Indians themselves) they are increasing at such a rate that soon they will be just as badly off as they were in the days when pestilence and hunger and the death-rate of their babes kept the ghats of Benares working twenty-four hours each day.

The big rivers of India run parallel with the mountain-ranges. In the west the Indus first runs through the Punjab and then breaks through the mountains of the north, where it provided the prospective conquerors from northern Asia with a convenient passage-way to the heart of Hindustan. As for the Ganges, the holy river of the Hindus, it follows a course which runs almost due east. Before it reaches the Gulf of Bengal, the Ganges is joined by the Brahmaputra, which also takes its origin among the peaks of the Himalayas and which runs due east until it is forced to make a detour by the Khasi Hills, changes its course from east to west and shortly afterwards joins the Ganges.

The valleys of the Ganges and the Brahmaputra are the most densely populated part of all India. Only in China are there a few spots where quite so many millions of people must fight each other for the barest necessities of life. On the western banks of the *x* moist and marshy delta of these two enormous rivers lies the city of Calcutta, the chief manufacturing centre of India.

As for the products of the Ganges valley, more commonly known as Hindustan, or the land of the true Hindus, they are



INDIA

numerous and would probably be profitable if that whole part of the world did not suffer so hopelessly from chronic overpopulation. In the first place, there is rice. The people of India and Japan and Java do not eat rice because they happen to be so fond of it, but they eat rice because rice yields more food per square mile (and per square foot and per square inch) than any other plant that has thus far been domesticated.

The cultivation of rice is both difficult and messy. That is not a pleasant word, but it happens to be the only word that will adequately describe a procedure which forces millions of men and women to spend the greater part of their time wading through mud and liquid manure. For the rice is originally sown in mud. When the little plants are about nine inches high they are dug out by hand and transplanted into flooded fields which must remain under water until it is time for the harvest, when the disgusting pap is allowed to run away by means of a highly complicated system oF drainage ditches until it finally reaches the Ganges. At this point the Ganges provides both bathing and drinking water for the pious who have gathered together in Benares, the Rome of the Hindus and probably the oldest city in the world. By this time that putrid liquid has acquired such a degree of holiness that it can whiten sins which no other form of ablution could possibly hope to cleanse.

Another product of die Ganges valley is jute, a vegetable fibre which was first sent to Europe a century and a half ago to be used as a substitute for cotton and flax. Jute is the inner bark of a plant which needs almost as much moisture as rice. The bark itself has to be soaked in water for weeks before the fibre can be extracted and sent to the Calcutta factories to be changed into ropes and jute bags and a coarse sort of clothing which the natives wear.

Then there is the indigo plant from which we used to get our blue colour until the recent discovery that it could be extracted much more economically from coal-tar.

Finally there is opium, which was originally grown to deaden the pain of that rheumatism which was inevitable in a country where the greater part of the population spent so much of its time slushing knee-deep through mud, cultivating its meagre daily portion of rice.

Outside the valley on the slopes of the hills tea plantations have taken the place of the old forests. For the shrub which produces these tiny but valuable leaves needs a great deal of hot moisture and therefore grows best on mountain slopes where the water does not hurt the tender roots.

Southward of the Ganges valley lies the triangular plateau of



RICE

Deccan which has three different types of vegetation. The northern mountains and those of the west are the centre for the trade in teak, a very durable sort of timber which does not warp or shrink and which does not corrode iron. It used to be in great demand for ship-building purposes until the introduction of the iron steamer, but is still used for a number of purposes. The interior of Deccan, which has very little rain and is another dreaded hunger spot, cultivates much cotton and some wheat.

As for the coastal regions, Malabar on the west and Coromandel on the east, their large populations, owing to a generous rainfall, are provided amply with rice and millet, a sort of grain which we import for feeding' chickens but which the natives of India eat instead of bread.

The Deccan is the only part of India where coal and iron and gold arc found, but these deposits have never yet been seriously exploited, for the rivers of Deccan have too many rapids to be of any use, and the construction of railways would hardly pay in a part of the world where the natives, being totally without worldly goods, do not stir beyond their own villages.

The island of Ceylon, east of Cape Comorin, is really a part of the Indian peninsula. The Palk Strait, which separates it from Deccan, is so filled with reefs that it must be dredged continually in order to be kept navigable. The reefs and sandbanks which form a sort of natural bridge between Ceylon and the mainland are called Adam's Bridge, because Adam and Eve escaped that way from Paradise after they had incurred the wrath of God by their disobedience. For, according to the people of this part of the world, Ceylon was the original Paradise. It is still a Paradise compared to the rest of India. Not only on account of the climate and its fertility and the abundance (but not superabundance) of rain and its moderate temperature, but because it has escaped one of the worst evils of India. By remaining faithful to Buddhism, which the Indians rejected as being of such sublime spiritual value as to be beyond the grasp of die average man, it has escaped the rigours of caste which is an inseparable part of the Hindu religion.

Geography and religion are much more closely connected than we usually suppose. In India, where everything is done on a superlative scale, religion has for thousands of years dominated man's mind so completely and absolutely that it has become an integral part of everything the Hindu says and thinks and does and eats and drinks, or carefully avoids to say or do or eat or drink.

In other countries, too, religion has often interfered with the normal development of life. The Chinese, with their veneration for the departed ancestors, bury grandpa and grandma on the southern slopes of their mountains. That leaves them only the cold and wind-swept northern slopes for the cultivation of their daily bread. As a result of this otherwise highly laudable affection

INDIA 319


for the departed relatives, their own children starve to death or are sold into slavery. Indeed almost every race (we ourselves included) is handicapped by strange taboos or mysterious ancient laws of divine origin which quite frequently interfere with the progress of the nation.

In order to understand how religion has affected the Hindu country, we must go back to almost prehistoric times, to at least thirty centuries before the first of the Greeks had reached the shores of the Aegean Sea.

At that time the Indian peninsula was inhabited by a race of dark-skinned people, the Dravidians, who were probably the original inhabitants of the Deccan. The Aryan stock (the same stock from which we ourselves have sprung) divided itself into two groups and left its ancient home in central Asia in search of more agreeable climes. One part moved westward and setded down in Europe, afterwards crossing the ocean and taking possession of northern America. The other trekked southward through the mountain passes between the Hindu Kush and the Himalayas and took possession of the valleys of the Indus and the Ganges and the Brahmaputra, and from there penetrated into the plateau of Deccan. By following the coastal region between the western Ghats and the Arabian Sea they finally reached southern India and Ceylon.

The newcomers, being infinitely better armed than the natives, treated the latter as the stronger races have always treated the weaker ones. They spoke derisively of them as the Black Men, took their rice fields away from them, stole their women whenever their own supply ran out (the trip across the Khyber Pass was too difficult to let them bring many women all the way from central Asia), killed them whenever they showed the least signs of rebellion, and forced the survivors to retire to the most undesirable parts of the peninsula where they could live or starve as they pleased. But there were by far more Dravidians than Aryans, and as a result there was a constant menace that the lower form of civilization would influence the higher one. The only way by which this could be prevented was by keeping the black man strictly in his place.

Now the Aryans, like all the-people of our race, have always had a tendency towards dividing society into a number of sharply differentiated social layers or castes. The idea of 'caste' is known all over the world, and it exists everywhere even in this year of enlightenment. It runs all the way from our discrimination against




INDIA IS FULL OF INDIANS

the Jews, based upon our unwritten code of social prejudice, to the formal laws of certain American States which force Negroes to ride in Jim Crow cars. New York is a proverbially broad-minded city, but I would not for the life of me know where to take a dark-skinned friend (Negro or Hindu or even Javanese) for dinner, and our trains pay homage to our feeling of caste by providing us with Pullman cars. I don't know much about the caste system of the



THE SUEZ CANAL



NORTH AMERICA

INDIA 321

Negroes in America, but in that great country I have seen enough of the mortification of German-Jewish families when their daughters married men of Polish-Jewish descent to realize how widespread this feeling of "being something different from the common run of humanity" is in all of us.

But with us the caste system has never developed into a hard and fast rule of social and economic behaviour. The doors leading from one class to another are supposed to be kept carefully closed, but we all know that those who can push hard enough or who have a little golden key or who are merely able to make enough noise banging the windows outside will sooner or later be admitted. The conquering Aryans of the Indies, on the other hand, had the doors leading from one class to another filled up with masonry; and from that moment each group of society was locked up in its own little compartment and it has been forced to stay there ever since.

Now a system like that is never an accident. People don't just suddenly invent it to please themselves or to be nasty to their neighbours. In India it was the result of fear. The priests and the warriors and the farmers and the day-labourers, the original classes of the Aryan conquerors, were of course hopelessly outnumbered by the Dravidians whose country they had just taken away. They were bound to take some desperate measure by which to keep the black man in 'his place' But when they had done this they went one step further, a step which no other race has quite dared to take. They gave their artificial caste system a religious twist and decreed that Brahmanism was to be the exclusive possession of the three upper classes, leaving their humbler brethren to shift for themselves outside the true spiritual pale. And thereupon, in order to keep themselves free from the defiling touch of all people of humbler birth, each individual caste surrounded itself by such a complicated barrier of ritual ceremonies and sacred usages that finally no one but a native was able to find his way into that maze of meaningless verbotens.

If you want to know how such a system works out in practical everyday life, try to imagine what would have happened to our own civilization if nobody during the last three thousand years had been allowed to proceed beyond the status of his father, grand-

father, or great-grandfather. What would have become of the personal initiative of the individual?

There are signs that India is on the eve of a great social and spiritual awakening, but until very recendy such a change was deliberately held back by those who dominated all classes of Indian society, by the Brahmans, the hereditary members of the highest of all castes, that of the priests. The faith of which they were the undisputed leaders was known by the rather vague name of Brahmanism. Brahma, around whose personality this religion was built up, might be called the Zeus or Jupiter of the Hindu Olympus, the divine essence enhancing all creation, the beginning and end of all things. But Brahma, as a mere all-embodying idea, was much too vague, too insubstantial for the average person, and therefore, while he continued to be worshipped in a general way as a venerable old gendeman who had done his duty when he created this world, the actual management of our planet was thought to have been surrendered to certain of Brahma's deputies, a number of gods and devils of not quite such excellent social standing as Brahma himself, but relatives of the All-Highest nevertheless, and as such to be treated with the utmost consideration.

That opened the door wide for the introduction of all sorts of strange, supernatural creatures, like Siva and Vishnu and a whole army of spirits and spooks and ghouls. They introduced the fear element into Brahmanism. People no longer tried to be good because being good was in itself something after which man should strive, but because it was the only way in which he could hope to escape the wrath of all evil ogres.

Buddha, the great reformer who was born six centuries before Christ, and who knew what a noble thing Brahmanism in its purer form could be, tried to make the prevailing creed of his day the spiritual power it had been once upon a time. But although at first he was victorious, his ideas proved too unpractical, too noble, too elevated for the vast majority of his fellow-countrymen. As soon as the first enthusiasm had died down, the old Brahmans returned in full force. It is only during the last fifty years that the leaders of India have come to realize that a religion based (as far as the man in the street is concerned) almost completely upon ritual and

INDIA 323

empty ceremonial acts of devotion must eventually perish, as a hollow tree must perish when it no longer is able to extract its nourishment from the living earth. And Hinduism is no longer that dead and hideous spiritual affliction which it may have been a few generations ago. The doors and windows of the old temples are being opened wide. Strange things are happening along the banks of the Ganges. When strange things happen among 350,000,000 people, they are apt to form a new chapter in the history of the world.

India, although it has several large towns, is still essentially a country of villages, for 71 % of the people continue to live in the country. The rest are spread among the cities of which you should at least know the names. There is Calcutta, at the mouth of the Ganges and Brahmaputra. It began as an insignificant fishing village, but during the eighteenth century it became the centre for the British East India Company's operations against the French and developed into the leading harbour of all India. It lost a great deal of its former importance when the Suez Canal was opened, because steamers found it more convenient to go directly to Bombay or to Karachi than to Calcutta when they happened to have a cargo for the Indus region or the Punjab. Bombay on its little island is also a creation of the East India Company, which intended to use it as a naval base and a harbour of export for the Deccan cotton trade. It was so eminently suited for this purpose that it attracted setders from all over Asia, and became the home of the last remaining group of followers of the Persian prophet, Zoroaster. These Parsees belong to the richest and most intelligent group of natives. Their worship of fire as something holy which must not be defiled makes it impossible for them to burn their dead. Hence Bombay has attracted a sort of lugubrious attention as the city where the Parsec corpses are thrown to the vultures, a form of destruction which is so swift that it seems preferable to the slower method of being eaten by ordinary worms.

On the eastern shores of the Deccan peninsula lies Madras, the main port of the coast of Coromandel. The French city of Pondicherry, a little towards the south, is a reminder of the days when the French were die most serious rivals of the English, and when Dupleix and Clive fought for the possession of India in that war that produced the ghasdy incident of the Black Hole of Calcutta.

But most of the important cities are naturally situated in the valley of the Ganges. In the west there is first Delhi, the old residence of the Mogul emperors who had chosen this city because it commanded the entrance gate from central Asia into the valley of the Ganges so thoroughly that he who was master of Delhi was also master of all India. Further down the river lies Allahabad, a holy city of the Mohammedans, as the name implies. In this same neighbourhood lie Lucknow and Cawnpore, well known for their connexion with the great mutiny of 1857. Further towards the south is Agra, the residence of four members of the Mogul dynasty, one of whom erected the Taj-Mahal in memory of a woman whom he had greatly loved.

Then further down the river we reach Benares, the Rome and Mecca of all good Hindus, who come here not only to bathe in the holy waters of the river but also to die that they may be burned in one of the ghats on its shores and their ashes strewn upon the river of their desire.

But I had better stop here. Whenever you touch upon a subject of India, whether you approach it as an historian, a chemist, a geographer, an engineer, or a mere traveller, you find yourself right in the heart of profound moral and spiritual problems. And we people of the West should proceed carefully when we enter into this labyrinth in which we are both strangers and newcomers.

Two thousand years before the learned councils of holy men in Nicea and Constantinople tried to formulate the creed which afterwards was to conquer the western world, the ancestors of these people about whom I am writing in so familiar a fashion had already setded obscure points of doctrine and faith which to this very day disturb the minds of my own neighbours, and will probably continue to disturb them for another dozen centuries or so. It is easy, far too easy, to condemn things that are strange to us. Most of what I know about India is strange to me and gives me a feeling of discomfort, a bewildered sense of uneasy irritation.

INDIA 325

But then I remember that I used to feel the same way towards my grandfather and grandmother.

And now at last I am beginning to realize that they were right. Or at least that, if they were not always entirely right, neither were they always as absolutely wrong as I used to think them to be. It was a hard lesson. But it tended to teach me a little humility. And Heaven knows I needed it!

### Chapter XXXVI

BURMA, SIAM, ANNAM, AND MALACCA, WHICH OCCUPY THE OTHER GREAT SOUTHERN PENINSULA OF ASIA

1 HE peninsula which contains these four ancient kingdoms, independent, semi-independent, and subject, is four times as large as the Balkan peninsula. Burma, the first of the four when we start from the west, enjoyed complete independence until 1885 when the English, with the general approval of the natives and the world at large, sent the last of the local rulers into exile and annexed the country and made it part of their empire. Nobody objected much except the King himself, but he was a true representative of a type that has no longer any reason to exist, except in films and romances, the proverbial Oriental potentate who as a rule was nothing but an undetected lunatic. Needless to say he was not even a local product but an import from the north. The peninsula as a whole has suffered a good deal from that kind of gentry. The situation of the local mountain-ranges was chiefly responsible. Whereas India is cut off from the north by high mountains which run from east to west and therefore enjoys a certain natural protection, the whole of this unfortunate peninsula is taken up by five independent mountain ridges which run from south to north and thereby offers almost ideal means of access to any one wishing to move from the harsh grassland of central Asia to the rich coast land of the Bay of Bengal and the Gulf of Siam and the South China Sea. And the sort of men bred by central Asia we have already met wherever our maps were dotted by an abundance of ruined cities and pillaged farms.

Lest you should shed unnecessary tears over the fate of the last of the independent Burmese potentates, know ye that in order to celebrate his accession to the throne he had revived the good old Asiatic custom of killing all his relatives. The Turkish sultans had always done that as a mere matter of precaution, like taking out accident insurance when you are elected president of a South American republic. But in the eighties of the last century the story of these hundred-odd brothers and cousins and nephews, slaughtered in cold blood, did not read quite so well, and an English governor took the place of the former monarch. Since then the country, whose population consists of only three per cent. Hindus but ninety per cent. Buddhists, has gready prospered, and the Irrawaddy river, which is navigable all the way from Rangoon to Mandalay, has become an artery of trade such as it had never been before. It has seen more rice boats and oil tankers and ships of all sorts than ever before during its long history.

As for Siam, the country just east of Burma and separated from it by the Dawna range and the Tanen-Taung-gyi mountains, it owes its continued independence to a combination of circumstances of which the mutual jealousy between England in the west and France in the east is most certainly not one of the least important. And furthermore, Siam has been singularly fortunate in its rulers. Old King Chulalongkorn, who reigned for over forty years, was a descendant of a Chinaman who, during the latter half of the eighteenth century, had delivered Siam from the Burmese. cleverly playing his western neighbours against those from the east, and by a few trivial concessions, and, above all, by not surrounding himself with English and French advisers but by choosing his experts from among the much less dangerous smaller nations, this enlightened Siamese reduced the number of illiterates in his domain from 90% to 20%, founded a university, developed railways, made the Menam river navigable for over 400 miles, installed an excellent postal and telegraphic system, and trained his army sufficiently well to make himself not only a desirable ally but also a potentially dangerous enemy.


Bangkok on the Menam delta grew until it finally had almost a million inhabitants, a great many of whom still live on rafts anchored in the river, which gives Bangkok the aspect of a sort of eastern Venice. Instead of closing the country to foreign immigration, the industrious Chinese were liberally encouraged to setde down in the capital, and they now form one-ninth of the total population and have greatly contributed towards making Siam one of the most important rice-exporting nations. The interior is still densely covered with very valuable forests, and teak is an important article of export. And good luck or good sense made the Siamese rulers retain at least a part of the Malacca peninsula, which contains the richest tin deposits of the world.

On the whole, however, the Government of Siam has been opposed to the industrialization of the cduntry. The inhabitants of all tropical lands will have to remain primarily interested in agriculture and other simple pursuits if they wish to survive. Siam seems to be one of the few Asiatic countries where the desirability of such a policy has been understood. Let Europe have its factories and slums, as long as Asia can keep its villages and fields. They may not be the sort of villages the westerling likes, but they suit the eastern temperament, and the factory does not.

By the way, the agricultural riches of Siam are somewhat different from those of most other countries. Besides a million hogs, raised by the Chinese, the country can boast of no less than 4,000,000 tame buffaloes and 9000 elephants, which are in domestic service and are hired out as derricks and trucks.

French Indo-China, the name usually given to all the French possessions in the peninsula, consists of five parts. The first one of these, going from south to north, is Cambodia, which occupies the valley of the big Mekong river as far as the delta. It cultivates cotton and pepper. Nominally it is still a kingdom, but under French supervision. In the interior, in the midst of the dense forests just north of the great lake called Tonle-Sap, lie some of the most interesting ruins that have ever been uncovered. They were built by a mysterious race, the Khmers, of whom we know remarkably little. During the ninth century of our era these Khmers built themselves a capital in northern Cambodia called Angkor. It was no small affair, for the walls formed a square, each side of which was not less than two miles long and thirty feet high. At first, under the influence of Hindu missionaries, the Khmers were Brahmans, but in the tenth century Buddhism was accepted as the official religion of the State. The spiritual explosion caused by this change from Brahmanism to Buddhism found an expression in the





THE MOUNTAIN PA38E9 OF ASIA

construction of a vast number of temples and palaces, all of which were built between the twelfth and fifteenth centuries when Angkor, the capital, was destroyed, leaving behind those most stupendous architectural ruins, compared to which the far-famed efforts of the Maya of Honduras and Guatemala were the work of simple-minded beginners.

There is a theory that Angkor was originally built on the sea, and long before the delta of the Mekong had been formed. But in that case the sea would have retreated more than 300 miles. That would be a record. For in historical times the sea has never retreated much more than five miles in the case of Ravenna and seven miles in the case of Pisa. The why and how and wherefore of Angkor will probably always remain a secret. But here stood a city that was as important in its time as New York is to-day. And it is gone. It has become a subject for picture post cards, sold at a penny apiece to the visitors of the Paris colonial exhibition. And yet, once upon a time, it was a centre of civilization while Paris was still a collection of evil-smelling mud hovels. It is all very strange!

As for the delta of the Mekong, to-day it is part of the French colony of Cochin-China which the French occupied in 1867 when their imperial prestige needed a little boosting after the disastrous failure of the great Mexican expedition. It has one excellent harbour, Saigon, where a few thousand French officials eagerly await the day when they can return to the home country to rest in peace and honour from their difficult labours in administering the affairs of the four million inhabitants of Cochin-China entrusted to their care.

To the east of Cochin-China lies Annam, which also continues to be a kingdom, although since 1886 it has enjoyed the 'protection' of the French. The interior produces timber but the country is mountainous and has no roads and has therefore remained almost completely undeveloped.

Tongking in the north is much more important because it not only has an excellent river, the Song-Koi, but also on account of the presence of coal and cement. It really is a part of China and as such raises and exports cotton, silk, and sugar. Its capital is Hanoi

which since 1902 replaced Saigon as the chief seat of government for all the French possessions in Indo-China. These include, besides the four countries just mentioned, a narrow strip of land in the interior, called Laos, annexed in 1893, and which I set down here merely for the sake of vital statistics. The southernmost part of this big peninsula is divided into two parts. The so-called Federated Malay States consist of four small semi-independent principalities under British protection, and the rest is a crown colony known administratively as the Straits Setdements. It was exceedingly important for England to get hold of the Malay peninsula, for the mountains, which sometimes rise to a height of 8000 feet, contain some very rich tin deposits, and the climate allows a vast variety of tropical products to be grown here at practically no cost. Rubber, coffee, pepper, tapioca, and gambier (necessary in the dyer's trade) are exported in large quantities from Penang, on the Straits of Malacca, and from Singapore, a city of over half a million inhabitants, situated on a small island which controls all the great sea routes between north and south and east and west.

Singapore, the Lion City, was built by that famous Sir Stamford Raffles who foresaw the strategic importance of this point. It was Raffles who urged upon the governments of England and India the importance of taking Java from the French, who had seized it in 1811—part of the Napoleonic policy of 'grab where you can.' In 1819 Singapore was a jungle. To-day it has more than 500,000 inhabitants, the strangest variety and hodge-podge of races and languages to be found almost anywhere in the Orient. It is as strongly fortified as Gibraltar, and is the terminal station of a rail-way line which connects it with Bangkok in Siam, but not as yet with Rangoon in Burma. It will play a great part when the inevitable clash between the East and West finally takes place. In anticipation of that event, it maintains a set of bar-rooms, the splendour of which is famous all over the Orient, and loses almost as much money on the annual races as the city of Dublin.

## Chapter XXXVII

# THE REPUBLIC OF CHINA, THE GREAT PENINSULA OF EASTERN ASIA

CHINA is a very large country. It has a circumference of 8000 miles, a distance of about equal to the diameter of the globe, and it is larger than the whole European continent.

The Chinese people form fully one-fifth of the total population of our planet, and they knew how to use gunpowder and how to write letters at a time when our ancestors still painted their faces a pale blue and hunted the wild boar with a stone axe. To give an adequate description of such a country in a few pages is out of the question. All I can give you is a sketch, an outline. The details (if you are interested) you can afterwards fill in for yourself, for there is enough literature on China to furnish two or three libraries.

China, like India, is a peninsula, but a semicircular peninsula, not a triangular one. In another very important way it is different from India. There is no great mountain barrier on the north to act as a protection. On the contrary, the mountains of China resemble the fingers of a hand stretching out westward. In consequence thereof, the rich Chinese plains bordering upon the Yellow Sea have at all times been wide open to the hardy pioneers of central Asia.

In order to overcome this handicap, the Chinese emperors of the third century before our era (the period during which Rome and Carthage fought for the mastery of the Mediterranean) constructed a gigantic wall, over 1500 miles long and 20 feet wide and, in places, 30 feet high, which ran all the way from the Gulf of Liao-tung to Kia-jii-kwan, just west of Su-chow on the borders of the Gobi desert.

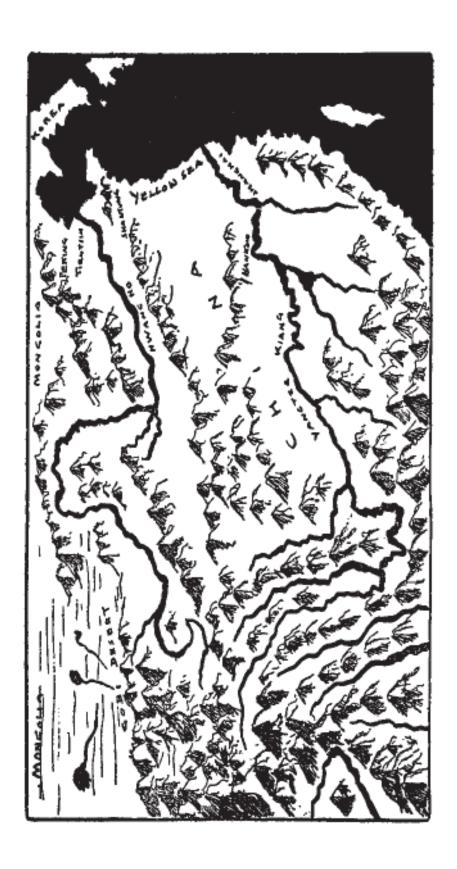
This brick and granite barrier has done its duty well and honourably. In the seventeenth century it fell before the onslaughts of the

Manchus. All the same, a fortification which has held its own for almost twenty centuries is no mere trifle. Those we build nowadays are useless after ten years and have got to be renewed at enormous cost.

As for China proper, not counting Mongolia and Manchuria' and Tibet and Turkestan, it is a vast circle neatly divided into three almost equal parts by the Yang-tze-Kiang in the south and the Hwang-Ho in the north. The northern part, in which Peking is situated, has very cold winters and moderately hot summers, as a result of which the people eat millet and no rice. The central part, protected against the winds from the north by the Tsing-ling-shan range, has a much warmer climate and a much denser population which eats rice and does not know the sight or taste of grain. The third part, south China, has warm winters and very hot and moist summers, and cultivates everything that will grow in the tropics.

Northern China is again divided into two parts, the mountain regions of the west and the plains of the east. These mountain regions of the west are the famous loess country. Loess is a very fine sort of loam, looking a yellowish grey, and it is very porous, as a result of which the rain of Heaven disappears as fast as it touches the earth, while rivers and brooks cut themselves deep ravines which make travel from one part of the country to the other as difficult as it is in Spain.

The plain of the east is situated on the Gulf of Chih-li which is so rapidly being filled up with the deposits carried down by the Hwang-Ho that it is almost unnavigable and has no good harbour. A little further towards the north there is another river, much smaller than the Hwang-Ho but quite as useless from the point of view of navigation. This is the Pei-Ho, which has the distinction of being the great drainage canal which looks after the sewage disposal of the former Chinese capital, Peking. As conditions in China change from hour to hour, I will merely say that Peking has been the capital of the Celestial Empire for nine centuries, or ever since the days when William of Normandy conquered England, but that I have no idea whether at the time this book goes to press it will be the Chinese capital, a mere Chinese city, or the temporary or definite residence of a Japanese general.



It is however a very ancient town and it has seen a great many ups and downs. In 986 it was conquered by the Tartars. In the twelfth century the Chinese recaptured it but did not care to retain it as their capital, and made it a second-rate provincial centre called Yen-shan Fu. Half a century later it was once more taken by another Tartar tribe who now called it Chung-tu, or the 'central capital.' Another century later it was occupied by Genghis Khan, who however refused to come and live there in fatuous ease but remained faithful to his tent in the heart of the Mongolian Desert. One of his successors, the famous Kublai Khan, felt differently. He rebuilt the ruins of Peking and baptized them Yenking, or 'the great court,' although at that time they were better known by their Mongolian name of Camaluc, or the 'city of the Khan.'


Finally these Tartars were expelled too, and a king of Chinese origin, the first of the famous Ming dynasty, mounted the throne. Yenking then became Peking, or the 'north Court.' As Peking it remained the centre of the Chinese government, but so far removed from the rest of the world that it was not until i860 that a European ambassador was allowed to visit the capital in his official capacity and with all the pomp and circumstance befitting a man whose father had given the British Museum the Elgin marbles.

The city in the heyday of its power must have been tremendously strong. The walls were sixty feet thick and almost fifty feet high and defended by square towers and gateways which were fortresses in themselves. On the inside the city was like a Chinese puzzle, containing a number of smaller cities, one inside the other, an imperial city, and a Manchu city, and a Chinese city, and, after the middle of the nineteenth century, a foreign city.

Until the Boxer outbreak of 1900 the foreign diplomatic representatives lived in a small square of their own just between the Manchu city and the Chinese city. After the siege, this diplomatic ghetto was strongly fortified and heavily garrisoned with troops of the different countries to prevent a recurrence of this most unfortunate incident. Peking, of course, contains a number of palaces and temples. But here I should draw attention to a very interesting difference between the temperaments of the people of China and those of India, which explains to a certain degree why

these two countries have practically nothing in common except that they are both of them hopelessly overpopulated.

The Hindus have always taken their gods very seriously, and when they built them a temple it must be the biggest, the most expensive and the showiest temple the money of the poor sweating peasants could buy. "Not a penny for public improvements, but



THE CHINESE WALL IS THE ONLY STRUCTURE MADE BY HUMAN HANDS THAT WOULD BE VISIBLE TO AN ASTRONOMER OF THE MOON

millions for the gods!" was the slogan of the Brahmans. The Chinese are nominally Buddhists, but every Chinaman from the humblest laundry-man to the most powerful of the old Mandarins had fallen under the influence of that shrewd old sage Kung-fiitsze or Confucius, who, during the second half of the sixth century, had preached his gospel of common, everyday horse-sense without wasting much time upon vague discussions about the Life Hereafter. And it was completely in keeping with the Confucian

notions about the 'sensible thing to do' that the Chinese rulers spent the greater part of their revenue upon public improvements, upon canals and irrigation dams and Chinese walls and river improvements, but just enough upon their temples and shrines not to make the gods feel that they were in any way being slighted.

As the ancient Chinese were a people of tremendous artistic ability, they could achieve much more satisfactory results and at a much smaller cost than the natives of the Ganges valley. It is true that nowhere in China does the traveller find anything at all comparable to the vast structures of India. A few gigantic statues of animals guarding the gardens of the Ming rulers, some sixty miles north of Peking, and here and there a large Buddha—that is all. The rest is of modest dimensions, albeit of excellent proportions. But curiously enough, the art of China appeals to the people of the West much more than does the art of India. Chinese paintings and sculptures and pottery and lacquer-work fit into a European or .American home, whereas their Indian counterparts disturb the harmony and are slightly upsetting, even when seen in a museum.

To the modern business world China is important because it has very large coal deposits and the second largest iron deposits in the world. When the English and German and American mines get exhausted, we can still go to the province of Shan-si to keep warm.

To the south-east of the province of Chih-li lies the province of Shan-tung with the peninsula of that name which separates the Gulf of Chih-li from the Yellow Sea. This part of China is very mountainous, except for the valley of the Hwang-Ho, which formerly ran due south into the Yellow Sea. But it changed its course suddenly in 1852, and that little affair showed us that a flood in China really meant a flood. Again in 1887 a million Chinese perished in the floods when the river once more broke its banks. In order to find a parallel for the Hwang-Ho's behaviour we should have to imagine the Rhine suddenly making up its mind to flow into the Baltic, or the Seine deciding to run into the Bay of Biscay instead of into the English Channel. As the Hwang-Ho has changed its mouth at least ten times in twenty centuries we are by no means certain that the present channel will be definite. Dikes and dams which in other parts of the world are apt to keep a river

within bounds are of no avail against such rivers as the Hwang-Ho and the Yang-tze, for the dikes through which the river broke in 1853 Were fiftyhigh, and they were rent like tissue paper.

And then there is something else that makes these rivers such a nuisance. You must have heard the Chinese referred to as 'the Yellow Race,' and you must have seen articles in the newspapers about the Yellow peril, etc., etc. As a rule we associate the idea of yellow and Chinese with the colour of a Chinaman's face. But when the emperors of China called themselves Hwang-ti, which meant Lord of the Yellow Earth, they were not thinking of their subjects but of the land inhabited by these subjects. The yellow loess mud carried down by the Hwang-Ho turns everything in northern China yellow—the water of the river, the water of the sea, the roads, the houses, the fields, the clothes of the men and women. And it is that yellow dust which has given its name to a race which for the rest is really not much more yellow than the average city dweller of the West.

In order to permit his subjects to proceed from northern China to central and southern China without running the risk of a long sea voyage, one of the Chinese emperors ordered a canal to be built. Constructed early in the seventh century, it runs for 700 miles from Hang-chow in the south to Tientsin in the north, crossing both the Yang-tze and Hwang-Ho in its course, and fulfilled its purpose faithfully until 1852 when the Hwang-Ho moved from the Yellow Sea to the Gulf of Chih-li and seriously damaged the northern section of the canal. But this Grand Canal, the longest in the world, shows that the ancient rulers of the land were men of enlightened views.

But to return to the peninsula of Shan-tung. Its hard rocky coast has been responsible for the formation of several very important harbours. One of those, Wei-hai-wei, just east of Chi-fu, was until 1930 in English hands. The British had leased it from China when Russia occupied Port Arthur on the other side of the Gulf of Chih-li for use as a naval base and a station of their Trans-Siberian railway. The lease stipulated that England should withdraw as soon as the Russians had disappeared from the Liao-tung peninsula. But when Japan took Port Arthur in 1905, the English remained.

The Germans, not to be outdone, then occupied the bay of Kiao-Chow, further towards the south, and the city of Tsing-tao, both of them also parts of the Shan-tung peninsula. This meant that the Great War also had its reverberations in the Far East. Germans and Britons fought for the possession of something which belonged to neither of them and, as usually happens in such cases, a third party, the Japanese, got away with the stolen goods.

In order to regain a little of the goodwill of the Chinese, Weihai-wei and Kiao-Chow have since been returned to China. But as Japan has taken Manchuria, the old game will probably begin all over again. Look for the details in the next edition.

The east of central China consists of a wide and fertile plain which is really the continuation of the plain of northern China, but the interior is mountainous. Through these mountains the Yang-tze wends its tortuous way until at last it reaches the East China Sea. It takes its origin in the mountains of Tibet, to the west of the province of Szechwan, a region almost as large as France, but supporting a much larger population, as the red soil is exceedingly fertile. Several mountain-ranges running from south to north cut it almost completely off from the rest of the world. As a result it has suffered but little from the visitation of the white man, and is distincely more Chinese than the rest of China.

Continuing its course towards the sea, the Yang-tze next traverses the province of Hu-peh, where the famous city of Hankow is situated. This was the centre of the revolution of 1911 which upset the last emperor of the Manchu dynasty and turned the oldest monarchy in the world into a republic. Up to Hankow the Yang-tze is navigable for ocean-going vessels with a displacement of over 1000 tons. The way in which the waterways of western China converge at Hankow makes this river-port second to none in importance. Hankow is but one of the three adjacent towns separated by the converging rivers. With the other two, Hanyang and Wuchang, the population approaches 2,000,000 and they handle the trade of Hunan, Szechwan, Kweichow, Hu-peh, and southern Shensi. Below Hankow, the river is the main artery of commerce for central China until it reaches the sea near Shanghai, the centre of China's foreign trade, and one of the first

Chinese harbours which was open to foreign commerce at the conclusion of the so-called 'Opium War' between England and China in 1840-42.

To the south of the Yang-tze delta lies Hang-chow, which Marco Polo knew as Kinsai, and in the east Su-chow, the name of which suggests tea. The suggestion is correct. The lower part of the Yang-tze valley is very fertile, and it was for this reason that Nanking, which is situated where the Yang-tze begins its delta, was for a long time not only the most important city of central China but also the residence of its emperor.

Partly on account of its historical past and partly on account of its strategic position, half-way between Canton and Peking, and partly because it is not directly menaced by the guns of foreign warships, the city of Nanking was chosen as the centre of that government which at the moment of writing seems to be the 'official government' of China.

As for southern China, it is a mountainous country and, although it cultivates tea and silk and cotton, it has always been a comparatively poor region. Once upon a time it was covered with forests, but the forests were cut down and the soil was washed away by the rain, and the bare rocks remained. Hence wholesale emigration to all parts of the world which have not yet passed laws restricting the number of Chinese immigrants.

The most important city in southern China is Canton, which is the main harbour of import into China, just as Shanghai is the most important centre for exporting to Europe. At the mouth of the Canton river (the city itself is a few miles inland) lie two foreign possessions. On the right bank, Macao, all that remains of the Portuguese possessions in China and now merely a sort of Oriental Monte Carlo, and Hong-Kong, an island which the English took during the Opium War and have kept ever since.

Of the two islands off the coast of southern China, Hai-nan is still Chinese, but Formosa, an old Dutch colony, has belonged to Japan since the Chinese-Japanese war of 1894-95.


Ninety per cent, of the Chinese are, always have been, and probably always will be farmers who live on their own products and starve when there is a bad season. But forty-eight harbours

have been opened up for foreign trade and their main exports are silk and tea and cottoti. Curiously enough, there is no export of opium. Chinese empfcrors have tried to protect their people against this unfortunate habit-forming drug which began to be used in the seventeenth century. Their objection to its importation from India led to the war with Great Britain in 1840. After a second war fifteen years later China was compelled to legalize the importation of opium, and the cultivation of the poppy was permitted. In 1907 she entered into an agreement with India whereby she undertook that within ten years the cultivation of the poppy and the consumption of opium should cease diroughout China, and India agreed to forbid the export of opium to China within the same period. As a result, China had almost freed herself from die noxious habit by 1917, but unfortunately as a result of political laxity in recent years the production of opium in China has again become a national and international problem.

As for railways, the Chinese fought the idea longer than any other nation because, with their respect for the memory of their parents and ancestors, they feared to upset the peaceful slumbers of these departed worthies when the engines should come thundering down the roads of iron. The few miles built in 1875 between Shanghai and Wu Sung, its harbour, caused such a storm of protest that they were immediately discontinued. And even to-day the Chinese railways describe wide circles round all cemeteries. Still, there are now over 7000 miles of railway in actual use, and the bridge across the Hwang-Ho near Tsi-nan is one of the biggest railway bridges in the world.

As for China's foreign trade, almost 30 per cent, is still in the hands of England and her colonies.

When the earliest ancestors of the Chinese dimly emerged from the nebulous realm of the past, they were already living on the yellow earth along the banks of the Hwang-Ho, north-west from the heart of the present China. The fertile loess fields must have been very desirable in the eyes of an agricultural people. Furthermore it also setded the housing problem, for it allowed a man to dig himself a comfortable little home in the side of a convenient hill and not bother about draughty wails or a roof that leaked. According to reliable accounts of travellers who are familiar with that part of the world, there are spots which are known to be densely populated but where one fails to see a single vestige of human habitation until the first rays of light tell of the coming of another day. Then, like so many rabbits who swarm out of their



THE GRAND CANAL IN CHINA

holes to enjoy the sun, those men, women, and children begin their endless tasks of gathering food until eventide, when they disappear once more into the bowels of the earth.

Having occupied the mountains, the Chinese then spread eastward. The turbulent Hwang-Ho carried millions of tons of mountain loess into the plains and thereby fertilized them until they were able to support further millions of human beings. The Chinese followed in the wake of the river, and twenty centuries before the beginning of our era (1500 years before the founding

of Rome) they had wandered as far as the Yang-tze, and the centre of their empire had been moved from the Hwang-Ho region to the great plain of central China.

During the fifth and fourth centuries before the birth of Christ three great moral teachers arose among them, Kung-fii-tsze or Confucius, Mang-tsze or Mencius, and Lao-tsze, whose name has not been latinized. What the religious conceptions of the Chinaman were at the time these three prophets made their appearance we do not know. Nature apparently was worshipped as the forces of Nature will always be worshipped by those who depend upon them for their living, and not Confucius nor Mencius nor Lao-tsze was a religious founder in the sense of the word as applied to Christ or Buddha or Mohammed.

They merely taught a code of morals based upon the acceptance of man as an inferior and not very brilliant product of creation, but capable of great development provided he fell into good hands and was willing to listen to the precepts of his elders and betters. From our own Christian point of view, these three can of course be accused of preaching a very worldly and decidedly materialistic doctrine. None of them preached that we must return good for evil. They did not believe that the average man was capable of such noble and elevated deeds, and furthermore they seem to have doubted whether such a rule of conduct was really for the ultimate good of the community at large. Wherefore they suggested such things as that evil should be answered with justice, and that one should pay one's bills and keep contracts, and honour the memory of honourable ancestors.

These three Chinese philosophers spread their morality pretty thin but every one got at least a smear of it. I don't say that this was a better system than ours, or a worse one. But it was a system not devoid of certain very definite advantages. It gave a people consisting of 400,000,000 different individuals, speaking a couple of dozen different dialects (a Chinaman from the north finds as much difficulty in understanding a brother Chinaman from the south as a Swede does in trying to make conversation with an Italian) and living under entirely different circumstances, at least one thing in common—a decidedly Chinese attitude towards the

ups and downs of life, a practical philosophy of existence which will pull the humblest of coolies through hardships that would either kill the average European or American or drive him to commit suicide.

And these ideas were sufficiently simple to be understood by almost every one. As a proof whereof I refer you to the miracles of assimilation performed by the Chinese during the 4000 years of their history. They are preposterous and at the same time fabulous. During the tenth century China became part of the greatest empire that ever existed, that Mongolian commonwealth that reached from the Baltic to the Pacific. But all those Mongolian rulers were like Kublai Khan. They ended by becoming Chinamen. After the Mongolians came the Mings (1368-1644), the last purely Chinese dynasty to rule the country. They were succeeded by a Tartar prince who came from Manchuria and who was the founder of the Manchu dynasty. But although the Chinese, as a token of submission to their Manchu masters, were forced to grow their hair long and wear a pig-tail and shave the rest of their heads, the Manchus soon became even more Chinese than the Chinamen themselves.

After the last Manchu invasion the Chinese were left completely to themselves, and by merely guarding their harbours against all foreign visitors from the West the civilization of China had a chance to settle down for a little rest. But the moment it did this it petrified more completely than any other country of which we have ever heard. Its political system became even more rigid than that of the old Russia of pre-revolutionary days. Literature froze, even their incomparable art became as stereotyped as that of the Byzantine mosaic makers of ancient Constantinople. Science no longer made any progress. If nevertheless by chance some one happened to invent something new it was at once discarded as foolish and undesirable, just as many medical men in the West tried to discourage the use of chloroform because it was both new and foolish. Because they were cut off so completely from the rest of the world and never had a chance of finding out what other nations were doing, it was easy for the Chinese to convince themselves that their own methods were best, that their own army was

invincible, that their own art was the most sublime art ever wrought by the hands of human beings, and that their own customs and habits were so superior to those of all other nations that it was ridiculous to compare the two. Many other countries have in a mild way tried such a policy of exclusion but it has always ended in disaster.

Since the early half of the sixteenth century the Chinese had allowed a few' foreign devils,' hailing from Portugal and England and Holland, to settle in two or three of their Pacific ports for the sake of the profits that were to be derived from the trade with Europe. But the social status of those unfortunate foreigners had been most unsatisfactory. They were treated like a respectable coloured doctor who by chance is obliged to travel on the same boat on the Potomac river with a delegation of the descendants of Virginia's first settlers.

When England in 1816 sent Lord Amherst to ask the Son of Heaven to mitigate the hardships from which the English merchants suffered in Canton, he was told that an interview with the Celestial Majesty depended upon his willingness to kow-tow before the imperial throne. The kow-tow, which literally meant 'knocking the head nine times upon the ground before the sacred throne,' was something which a Dutch sea-captain could afford to do, for once he had kow-towed himself out of the reception room he knew that he could take home enough tea or spices to be comfortable for the rest of his life. But the representative of his Britannic Majesty was somewhat differently placed. Lord Amherst curtly refused, and as a result was not even allowed to enter the gates of Peking.

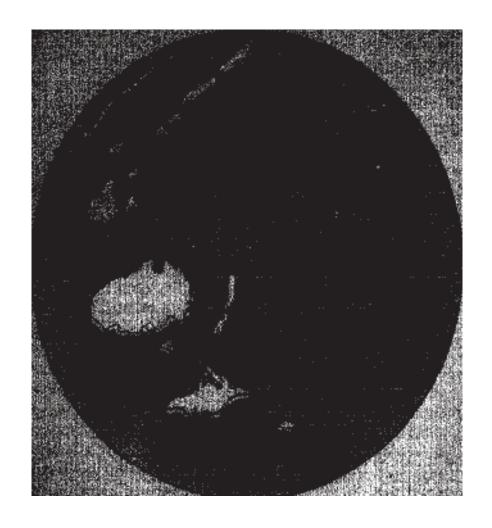
Meanwhile Europe, growing rich in consequence of the invention of James Watt and the application of steam for the purpose of exploiting our little planet, was clamouring for new worlds to conquer. China of course was No. I on the list. The direct excuse for the outbreak of hostilities was not exactly flattering to the pride of the white race, least of all for that part of it which since 1807, when Dr Morrison had reached Canton as the first Protestant missionary, had been telling the Chinese what a fine thing Chiistianity really was and why they should give it a chance. Even



IF THE ATLANTIC OCEAN SHOULD RUN DRY

344

\*



IF THE PACIFIC OCEAN SHOULD RUN DRY

those pedantic and narrow-minded Mandarins (merely a Chinese title for administrator) who then ruled China were still sufficiently steeped in the teachings of Confucius to refuse to let their people be exposed to the unlimited importation of opium. But the British East India Company was making millions of pounds out of the sale of poppy-seed to the people of the Yang-tze and the Hwang-Ho. The British East India Company insisted "upon importing opium into China and the Chinese authorities refused to let the stuff be landed. Opium and hurt feelings then led to the war of 1839-42 in which the Chinese, to their dumbfounded surprise, discovered that they were absolutely no match for the despised foreigners, and that during the centuries of voluntary seclusion they had dropped so far behind the rest of humanity that it was doubtful whether they would ever be able to catch up.

This fear bids fair to come true. Ever since the disastrous days of the Opium War China has been completely at the mercy of the West. The Chinese people, who are apt to go on ploughing and harvesting, no matter who is fighting in the adjacent fields, have at times shown signs that they are beginning to realize that something is wrong with their country. The first outbreak of discontent occurred eight years after the British treaty which ended the Opium War when a fanatical revolt against the Manchu dynasty, known as the Taiping rebellion, broke out in the south. Three years later, in 1853, die rebels captured Nanking and threatened Shanghai. The citizens hastened to raise a mixed force, largely of Europeans, for the defence of their city, and an American engineer called Frederick Ward took command. Ward, however, was killed in an engagement, and Charles George Gordon, who had been assisting Ward, was appointed Generalissimo of the now grandiloquently termed "Ever-victorious Army."

The rebels were eventually broken and their leader, dubbed by his followers "The Heavenly King," committed suicide in 1863, Nanking was retaken, and the Emperor gave Gordon the Yellow Jacket, die most coveted decoration in his gift. He offered also a large sum of money, but this Gordon refused.

In 1875 there was a slight difference of opinion between the

Manchus and Germany, and Germany sent a squadron to purify the Chinese coast of pirates. During 1884 and 1885 there was a war with France, which cost the Chinese Annam and Tongking, and in 1894 there was a war with Japan, now thoroughly Europeanized, which ended with the cession of the island of Formosa.

Then began the great European rush for armaments and strategic points. The Russians took Port Arthur, the English took Wei-hai-wei, the Germans took Kiao-Chow, and the French took Kiang Hung on the left bank of the Mekong river. America, which has thus far always mixed sentiment (and often, alas, sentimentality) with its foreign policies, talked vaguely about "maintaining the open door," and the European nations were turning the territory they had stolen into impregnable fortresses and closing the door whenever their uncle from across the ocean was not looking.

The Chinese people, patient and plodding though they are by nature, began to grasp the fact that they were being cheated right and left. Once more holding the foreign Manchu dynasty responsible for all their humiliations and misery, they started the unfortunate Boxer rebellion of 1900. They began their operations by murdering the German ambassador (their plausible excuse was that he had first struck a Chinaman) and then besieged the foreign legations in Peking. As a result, an army of Russians, Japanese, Englishmen, Austrians, Germans, Italians, French, and Americans marched to the relief of the sorely beset foreign quarter, saved the ministers and their families from an untimely end, and then by way of retribution plundered Peking as that rich city had never been looted before. The Forbidden City, the heart of the imperial residence, was broken into. Nothing was spared, no matter how holy it might be to the Chinese, and the German commander-inchief, who arrived with an extra 20,000 men (when the shooting was already over but the plundering still in full swing), had been instructed by his imperial master to "follow in the footsteps of the Huns "—an unfortunate expression which came home to roost a little over a dozen years later.

Condemned to pay enormous indemnities and humiliated in

every possible way by their ever more aggressive European neighbours, the Chinese people once more rose in rebellion in 1911, and this time they were successful, for the Manchu dynasty was abolished, and China became a republic.

By this time, however, the Chinese had learned the lesson that the nations of the West are not primarily interested in chapters from the writings of Confucius, but care much more for coal concessions and iron concessions and oil concessions, and that therefore those possessed of these valuable raw materials must either know how to defend their property or sink it to the bottom of the ocean if they want it to be absolutely safe. In short, China began to recognize the necessity of following the example of Japan by taking a short course in 'Westernization.' Foreign teachers were engaged from all over the world, but principally from Japan, which was nearby and handy.

In the meantime Russia had started upon its ambitious plan to convert one-sixth of the world into an industrial State, administered according to the gospel of Saint Marx; and Russia, being a very close neighbour of China, could whisper strange words into the ears of the long-suffering coolies who had been born to sweat and work, no matter who ruled them or whether they were being exploited by the English or the French or the Japanese.

The result of all these conflicting ideas, plans, and emotions is the chaos which has descended upon China since the end of the Great War, during which it was forced to take the side of the Allies in a quarrel in which, as usual, it had nothing to gain and a great deal to lose.

I am no prophet. I don't know what will happen during the next ten or fifteen years. Conditions probably won't change very much, for poor China tried too late to catch up with the procession. But may the good Lord have mercy upon us if she ever does, for, oh, what a bill we Shall then have to pay!

## Chapter XXXVIII

## KOREA, MONGOLIA, AND MANCHUKUO, WHICH MANY WILL CONTINUE TO CALL 'MANCHURIA'

JLET US begin with a short and elementary lesson in practical economics.

The Japanese, cooped up on their little island, and as prolific as Italians, need more land. All the pretty words in the world and all the treaties in the world and all the well-meant speeches of all the well-meaning old ladies and gentlemen in the world won't change this fact. For it is really a law of Nature which states that when I am strong but hungry and find myself on a raft somewhere in mid-ocean in the company of somebody else who is weak but who has a pocket full of ham sandwiches, I will in the end get my share of those ham sandwiches, or I shall have died in the attempt. Being a decent sort of person, carefully brought up by God-fearing parents, I may resist the temptation for one day or for two days or even three days. But the hour will come when I will say: "Give me some of those sandwiches or I will throw you overboard—and be quick about it!"

My early training may assert itself sufficiently to let me treat the owner of the sandwiches more or less generously and allow him to keep part of the supplies, but I am going to still that terrible gnawing feeling in my entrails if I have to commit murder to do so. Multiply the case of the man on the raft by a millionfold or ten million-fold, and you will begin to appreciate the problem that faces the Japanese people.

They live in a country that is only a little larger than the British Isles (120,879 square miles for the British Isles and 145,024 square miles for Japan), and only 16,000,000 acres can be used for agriculture, whereas the cultivated area in the British Isles is 43,000,000 acres. And yet there are sixty-five million people to

feed in Japan, compared with forty-nine millions in the British Isles. You will see at a glance what sort of problem it is that faces these poor island folk. Living so near the sea-shore they would of course fish; but although they have now reached the point where they are breeding certain sorts of fish in the muddy water of their rice fields, the difficulty remains unsolved and unsolvable in view of the fact that the population increases by more than 650,000 people a year.

It was inevitable therefore that Japan should look for more territory; and it was only natural that first she should think of the badly administered and sadly neglected lands that lay just across the China Sea. America would have suited her better, but it is too far away, and besides is much too strong. Australia is not so far away, but nine-tenths of that continent is a desert and of no possible use to anybody. But Manchuria (or Manchukuo, as it is now to be called) is within easy reach, and the road to Manchuria was indicated by the land bridge of the Korean peninsula from which the mainland of Japan is separated by the narrow Strait of Korea. This strait is only 120 miles wide and is conveniently divided into halves by the Tsushima islands, those islands near which the Japanese fleet destroyed the Russian squadron in 1905, and removed Russia as a possible rival in eastern Asia.

As for the Korean peninsula, which is situated in the same latitude as southern Italy and Sicily, although it has a much colder climate, it was in no position to defend itself. The Koreans, who called their country Ch'ao Hsien or "the chosen land of the morning quiet," were descendants of Chinese immigrants who had occupied the country in the twelfth century before the birth of Christ. They had easily conquered the natives, a very primitive race who had lived in caves and subterranean holes in the mountains of the interior. These immigrants from the west had then established a kingdom of their own, which, however, was never able to gain complete independence from the mother country of China and which was for ever being harassed by Japanese pirates.

In 1592 Japan made her first attempt to get hold of Korea.

Japan never would have dared to start upon so ambitious a campaign unless she had been folly prepared. The preparations consisted of several hundred blunderbusses which Portugal had sold them. Relying upon her superior armament, Japan sent 300,000 men round the Strait of Korea, engaged in a war which lasted five years, and was then defeated only by the superior numbers of the Chinese who came to the assistance of the Koreans.

But it was this invasion, during which Seoul, the capital of Korea, was destroyed, and during which all sorts of horrible atrocities were committed, which accounts for the hereditary hatred of the Korean people for everything Japanese. But what will you? The Koreans were weak and the Japanese were strong; and when, during the last quarter of the nineteenth century, the Koreans were forced to grant all sorts of economic and political concessions to the Russians, the Japanese had an excellent excuse for a fresh campaign.

The immediate causes for a war are rarely interesting. It is the real underlying motives that count. In this case, as in the case of the expedition of 1592, they were to be found directly and absolutely in die necessity of the Japanese Government to provide its rapidly increasing population with food.

As soon as Japan had defeated Russia and had driven the Muscovite troops back from the Yalu River, the river that separates Korea from Manchuria, Korea became a Japanese protectorate. In 1910 it became a part of the Japanese Empire quite as much as Formosa, which the Japanese had taken from the Chinese in 1895, or the southern half of the island of Sakhalin, which they had taken from the Russians in 1905 in lieu of a war indemnity. To-day already half a million Japanese have moved in among the twenty million Koreans. The rest will follow in due course of time.

As for Manchuria, it had long been a bone of contention between the two nations that fought for supremacy in the northern half of the Pacifitf After the Peace of Portsmouth, which made an end to the Russo-japanese war, the fate of the country was sealed. Who was there left to orotect Manchuria against Taoan?

Nominally the country still belonged to China, but China, after the Boxer Rebellion, was much too weak to protect anybody, even herself. Why didn't the Manchus put up a fight? A people energetic enough to conquer all of China and to establish themselves as the rulers of one-fifth of the total papulation of the earth must surely know how to fight. But the Manchus had long since moved southward into China. The six per cent, that remained of the original population were mainly little farmers with an interest only in the land. The other sixteen million people, spread over a territory four times as large as England and Scotland, lived as they had always lived, which meant that they had just enough to eat not to die, but as for fighting, why should they?

And now Manchuria is gone it will be the turn of Mongolia. For Mongolia is a very big country, almost 1,400,000 square miles, or about eleven times as large as the British Isles, and it has a population of less than 2,000,000 people. The southern regions are uninhabitable because they form part of the Gobi Desert, but the rest consists of grass lands, eminendy suited for the purposes of catde-breeding. Otherwise the Mongolians, who depended for their success upon their cavalry, would never have been able to breed those tough ponies which carried them triumphantly from the Pacific to the Adantic.

Many people seem to experience a profound indignation at what they are inclined to denounce as a brutal expression of 'Japanese ambition.' I would rather call them 'Japanese necessities.' In matters of international policy a certain healthy egoism is rather a desirable quality. Japan has got to find an outlet for the extra people at home. It is finding such an outlet in northern Asia, in a part of the world that is very lightly populated, and that has been accustomed to such outrageous forms of government that the inhabitants cannot possibly be worse off now than they were before.

If this northern Asiatic safety-valve did not exist, the Philippines, the Dutch East Indies, Australia, New Zealand, and the western coast of America would be for ever exposed to threats of a Japanese invasion, and it would be necessary to station a batde-

ship in front of every Polynesian island lest it be towed away overnight by a Japanese cruiser.

On the whole the present arrangement seems much more practical. Those who feel inclined to shed tears at these callous and selfish utterances are politely requested to weep on the shoulders of our own Negroes,

## Chapter XXXIX

## THE JAPANESE EMPIRE

J APAN, before she started upon her career of world conquest at the expense of her neighbours, consisted of more than 500 islands which follow a semicircle reaching all the way from the peninsula of Kamchatka in the north to the coast of the Chinese province of Kwang-tung in the south, a distance of some 3000 miles, equivalent to that between the North Cape of Europe and the centre of the Sahara Desert in Africa.

Of these islands, which vary in size between the whole of England, Scodand, and Wales, 518 arc inhabited by some 60,000,000 people. The total number of Japanese, according to the latest statistics, approaches 90,000,000, but that takes in 20,000,000 Koreans and several Polynesian islands which have been Japanese territory since the Great War.

For all practical purposes, however, it is sufficient to remember the names of Honshu, the main island in the centre, Hokkaido, the next biggest island in the north, and Shikoku and Kyushu, the two big islands immediately south of Honshu. The capital is Tokyo, with over 2,000,000 inhabitants, situated in a fertile plain in the centre of Honshu. The harbour of Tokyo is Yokohama.

The largest city is Osaka, in the southern part of the same island, the centre of the important Japanese textile industry. North of Osaka lies Kyoto (Tokyo is merely Kyoto turned round), the ancient capital of the Empire. Other cities, whose names you will occasionally encounter in the newspapers, arc Kobe, the port of Osaka, and Nagasaki, on the southern island of Kyushu, the most convenient port for all vessels coming from Europe.

As for the word 'Yedo' which you will often find in your

history books, if is merely the ancient name of the city during the period when Tokyo was the residence of the Shoguns. When die Shoguns lost their power in 1866 the Emperor moved from Kyoto to Yedo, the city was re-baptized Tokyo, and it began that extraordinary development which has made it one of the biggest cities of the modern world.

But all these towns live in constant peril of being wiped out. The Japanese islands, which are merely the outer, edges of the great Asiatic mountains (the Japanese Sea, the shallow Yellow Sea, and the East China Sea are of very recent date, like the North Sea, which turned England into an island), form part of the volcanic ridge that stretches from the island of Sakhalin to Java in the Dutch East Indies, and they are in almost constant motion. The seismograph observation statistics of Japan reported 27,485 earthquakes between 1885 and 1903. That gives an average of 1477 per year, or four per day. Of course, most of these are of no particular importance. A slight shiver in a teacup, a ratding of a chair against the wall and that would be all. But one gets some idea of the danger to which this island region is exposed when you realize that Kyoto, the ancient capital, was shaken 1318 times during the ten centuries of its existence. Of these 1318 shakings 194 were classified as 'strong' and 34 as absolutely 'destructive.' The earthquake of September 1923, which partially destroyed the city of Tokyo and which killed nearly 100,000 people and lifted certain small islands a couple of feet in the air while sinking others below sea-level, is of such recent date as still to be remembered by all of us.

People often associate earthquakes with volcanic disturbances. Some of them are undoubtedly the result of volcanic eruptions. But most earthquakes are caused by a sudden sliding among those layers of rock which lie beneath the soil on which we live. When such layers move only an inch or so the result is a commotion which may merely upset a few trees and shrubs but which if it takes place in exacdy the right spot (the 'wrong spot' would be better) may cause a catastrophe like that of Lisbon in 1755, when 20,000 people were killed, or Canton in 1920, when the number may have been as high as 200,000. According to the conservative

estimate of *one of* the greatest seismological experts, the earth-quakes of the last forty centuries, the so-called 'historical period' of man, have cosf the lives of 13,000,000 people, which, when all is said and,done, is,quite a considerable number.

Earthquakes, of bourse, may happen almost anywhere. Only a year ago the bottom of the North Sea was severely shaken by an earthquake, and the mud flats of the islands at the mouth of the Scheldt and the Rhine trembled sufficiently to give the clamdiggers a moment of great uneasiness. Yet the North Sea region is as flat as a pancake. The Japanese islands, on the other hand, are situated on the top of a high ridge which on the eastern side descends into one of the deepest holes in the bottom of the ocean our scientists have so far been able to discover. The famous Tuscarora Deep descends to nearly 28,000 feet, which is only 7000 feet less than the record depth between the Philippines and the Marianas or Ladroncs. It is surely no mere accident that more than half of all the disastrous earthquakes of Japan have taken place along the eastern shores where the coast makes a sheer drop of about six miles.

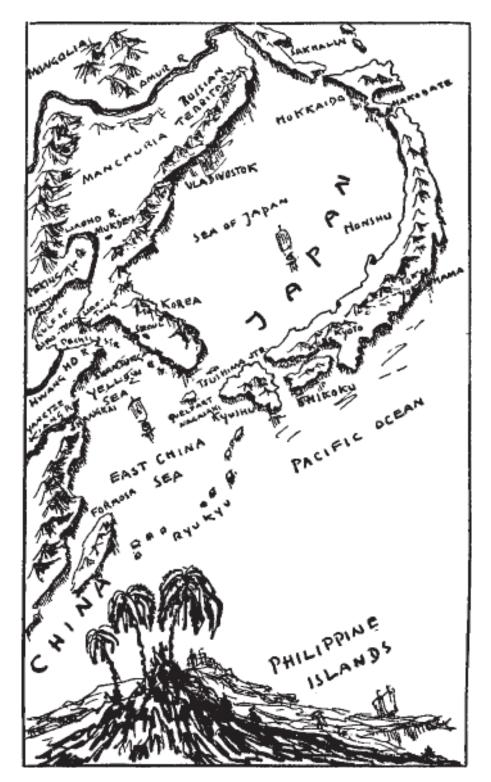
The Japanese, however, like most people who live in earthquake belts, lose little sleep on account of this eternal menace to their safety. They till their fields and play with their children and eat their meals and laugh at Charlie Chaplin just like the rest of us. The experience of ages has taught them to build a kind of cardboard house which is perhaps a little draughty in winter but which causes the minimum of danger when it comes tumbling down about its owner's ears. Of course, when they want to imitate the West and build skyscrapers, as they did in Tokyo, then the damage runs into the hundreds of millions. But, generally speaking, Japan has adapted itself better than any other country to this inevitable geological handicap. Just as, generally speaking, they seem to have succeeded in making life a much more harmonious and agreeable adventure than most of the nations of the West. I am not thinking of the pretty post cards with little geisha girls drinking tea underneath a cherry tree, or the toy gardens of Madame Butterfly. I am merely repeating what all travellers have told us who visited Japan before it gave up its ancestral customs

and habits and manners (the manners especially seem to have been exquisite) and tried to turn its islands into suburbs of Birmingham or Chicago. As that incredible change from the old Japan unto the new will more and more influence the safety and happiness of other nations, we ought to know at least a few things about these people.

Japanese history is of much more recent date than Chinese. The Chinese calendar goes back to 2637 B.C. (about the time Cheops was building his little pyramid) but the oldest Japanese chronicle dates back only to A.D. 400. At that time the present so-called Japanese race was already in existence. Strictly speaking, however, there is no 'Japanese race,' for, like the English, the Japanese are a mixture. The original inhabitants were the Ainos, who were gradually driven to the more remote northern islands by three successive waves of invaders from southern China and the Malayan peninsula, from Central China, and from Manchuria and Korea. As a result the original civilization of Japan was really an extension of Chinese civilization, and whatever the Japanese knew they had learned from the Chinese.

Their relations with China grew even more intimate when Japan followed the Chinese example and allowed herself to be converted to Buddhism. But when a new creed replaces an older one, the new creed cannot help being influenced to a certain extent at least by the older one. That is a lesson all missionaries have been obliged to learn, whether they preached Christianity, Mohammedanism, or Buddhism.

The first Buddhist aposdes who reached Japan in the sixth century of our era found that the Japanese had developed a religious system which had grown out of their own soil, so to speak, and which was very well suited to their needs. It was called Shintoism, from the word *Shinto*, which seems to be the equivalent of our expression 'the divine pathway.' It was a much nobler creed than the spook and devil worship so prevalent over the rest of Asia. It accepted the world as a unit of indestructible force, and taught that we are responsible for whatever use we make of that force, because, no matter how insignificant the



JAPAN

result may be, it will be a permanent result. The present official creed of Japan is a mixture of Buddhism and Shintoism. It lays great stress upon one's duty towards the community at large. Like the Englishman, the Japanese, who is also essentially an island-dweller (without necessarily being an insular person), has a very sincere and deep-seated conviction that he owes his country certain very definite duties. Shintoism also lays stress upon the respect due to ancestors. But it does not carry this veneration to the point of absurdity which turns so much of China into a vast cemetery where the dead rule the living and where the grave-yards occupy the space that should be used to cultivate food for the living.

But the great cleavage between Chinese and Japanese civilization did not take place until much later, not until the latter half of the sixteenth century when, after an endless period of quarrelling and fighting between little independent potentates who paid no more attention to their Emperor than a knight of the Holy Roman Empire did to his, the government fell at last into the hands of a man of power.

Eight hundred years before, in far-away Europe, the majordomos or house-stewards of the old Frankish kings had pushed their masters into a monastery and had then taken it upon themselves to rule the country. As they were much better fitted for the job than the men they replaced, nobody had objected. The Japanese people, having endured civil war for almost four centuries, did not care who ruled them as long as they got peace. And so they did not object or rush to the defence of their hereditary rulers when the highest official of the Imperial Court, the head of the rich and influential Tokugawa family, made himself the dictator of the country. This Japanese major-domo promoted the Emperor to a sort of godship on earth; he was to be the spiritual father of all the Japanese, but of such remote spiritual perfection that, like the Lamas of Tibet, he must for ever remain invisible to the mass of his subjects.

This arrangement lasted almost two entire centuries. The Shoguns (the tide by which these dictators or commanders-inchief were known) ruled in Tokyo, and the Emperors idled their

time away behind their costly screens in the silent palace of Kyoto. It was during the Shogun era that Japan adopted that strict feudal system which was to influence the character of her people in so profound a way that even to-day, after almost eighty years of industrialism, the Japanese are still feudalists at heart, and contemplate the problems of life from an angle that is totally different from that of their European and American competitors. It took some time to perfect the details of this new arrangement, but after 1600 Japanese society was divided definitely into three different groups. The highest of these castes consisted of the Daimyos, members of the feudal nobility, the big landowners. The second consisted of the Samurai, hereditary warriors corresponding to the knights of medieval Europe. All other people belonged to the third caste, that of the Heimin or commoners.

This system was not ideal, but history has quite convincingly taught us that the mass of the population is never deeply interested in any theory of government. All the average citizen asks is "Does it work? Does it guarantee me peace and quiet and give me the assurance that whatever I have gained through my own efforts and in the sweat of my brow will actually belong to me and that no one can take it away from me without due process of law?"

And for more than two centuries the system did work. The Shogun was recognized as the political leader of the State. The Mikado was worshipped as the spiritual head of the nation. The Daimyos and the Samurai, forced to adhere to a very strict code of *noblesse oblige*, either did what was expected of them or were politely requested to disembowel themselves according to the most solemn rites of hara-kiri. And the subjects laboured at their different trades and professions.

Even then the country was getting to be slightly overcrowded. Often the people were obliged to subsist on very little. But they had always been very sober and frugal in their tastes and did not ask for much. And Nature appeared to be a faithful friend. The Kuro Siwo (which means the Blue Salt Current, a sort of second cousin to the Gulf Stream) which started in the equatorial region just north of the Dutch East Indies, flowed past the Philippines


and then crossed the Pacific to bestow its blessings upon the west coast of America, provided the south-cast of the country with an even climate. But north of Yokohama, where the trend of the islands is due north, the cold Kuvile Current washes the eastern shore. Fogs are frequent off the coasts of Honshu and Hokkaido where the two currents meet, and harbours arc frozen in winter. The moderating effect of the winds, which are southeast only in summer and north-westerly in winter, is confined to the summer months, and to the south coasts, for the winter winds from the continent are cold. But even so Japan is much better off than continental China.

Everything, so it seemed, was in favour of a normal and rational development of those blessed islands when a certain Mendcs Pinto, a Portuguese navigator who had lost his bearings, appeared upon the scene and upset the entire future course of Japanese history. For the Portuguese not only visited distant countries to trade with them, but also to bring them the enlightened blessings of their own religious system.

At first, unless all chronicles have agreed to lie upon this one point, the Christian missionaries, whose headquarters were in Goa, in India, and in Macao, near Canton in China, were received with great courtesy and were given every opportunity to explain the advantages of their own creed over that which for so long had ruled supreme among the Japanese. They preached their gospel and they made many converts. Then other missionaries, belonging to a different religious order, arrived from the adjacent Philippine Islands, which belonged to Spain. They too were welcomed, but the Shogun began to feel uneasy about their presence when he discovered (what native prince has ever failed to make that discovery sooner or later?) that these holy men were invariably accompanied by less holy men, clad in armour and carrying strange iron rods that would send heavy leaden bullets through as many as three common Japanese soldiers at the same time.

It is only during the last fifty years that we have begun to understand the Japanese point of view about the very painful incidents which thereupon happened. These incidents have given the

Japanese a reputation for cold-blooded cruelty which did not seem in the least in keeping with what we had learned about them from other sources. The decision of the Shogun to close Japan against all further activities on the part of the Christian missionaries was not the result of any sudden dislike on his part for the people from the West. It was caused by fear, by fear lest the



THE OLD JAPAN

whole country be rent asunder by religious strife and its riches be despoiled by the captains of those same merchantmen that carried the messengers of peace and goodwill to the shores of Japan and then departed without paying for the goods that had been ordered to provide a return cargo.

The Jesuit influence had been strongest in the island of Kyushu, nearest to the Portuguese settlements in China. At first the Fathers had humbly spoken of the Prince of Peace. As soon as they had gained the upper hand they began to destroy Japanese temples, demolish Japanese images, and force thousands of peasant? and nobles to accept the Cross at the point of the gun.

Toyotomi Hideyoshi, then the strong man of Japan, saw all this and realized what the inevitable end must be. "These priests/' so he announced, "came here preaching virtue, but their virtue is only a means of concealing their pernicious designs against our Empire."


On July 25, 1587, five years after a first Japanese embassy had paid its respects to the Pope and to the Kings of Spain and Portugal, an edict was published ordering all Christian priests to leave Japanese territory. This edict was not enforced rigorously, and ten years later there were 137 Jesuit priests in Japan. In 1593 a party of Spanish Franciscans arrived and were well received, but the rival missionaries stirred up trouble and Hideyoshi issued another edict, which again was evaded.

And so it went on through the reigns of various Shoguns until at last persecution became severe; in 1638 some 37,000 Christians were massacred, and a few years later the country was closed against all foreigners. Christian missionaries and foreign merchants who disregarded the edicts were summarily executed.

During well nigh a century and a half Japan remained in a state of voluntary exile from the rest of the world. Almost, but not completely. One little window remained open through which a great deal of Japanese gold flowed westward, and through which at least a few scraps of Western science penetrated into the interior of that strange country. The Dutch East India Company had been a rival of the Portuguese for Japan's commercial favours. But the Dutch were traders, pure and simple, and had but little interest in other people's souls.

After the execution of the last of a series of Portuguese diplomatic missions sent to Japan, an inexcusable official murder, the Dutch too were deprived of many of their former privileges. But as long as their Japanese venture paid an annual dividend of almost eighty per cent, they decided to hang on. They were forced to reside on the little island of Deshima, a square rock 300 yards long and 80 yards wide, situated in the harbour of Nagasaki, and hardly big enough to exercise the dogs they brought with them to keep them company. They were not allowed to bring their wives, and were never permitted to set foot on the mainland.

They must for once have been possessed of the patience of the angels (not usually a national characteristic), for the slightest infringement of any of the hundreds of regulations laid down by the Japanese authorities brought immediate reprisals. One day the East India Company decided to build a new storehouse. The date, according to the custom of the times, was painted on the



THE NEW JAPAN

facade with the usual prefix A.D., or *Anno Domini*. As this was a direct reference to the *Dominus* of those Christians whom the Japanese had come to regard as we ourselves regard Bolshevist agitators fresh from Moscow, the Shogun gave orders not only to remove the offensive letters but to tear the entire building down and to remind the Dutch of that terrible edict of expulsion of the Portuguese which had ended with the words:

"As long as the sun warms the earth, let no Christian be so bold as to come to Japan, and let all people know that if King Philip himself or even the very God of the Christians break this commandment, they shall pay for it with their heads,"

The officials of the Dutch East India Company seem to have taken the lesson to heart, because Deshima remained in Dutch hands for 217 years. During those 217 years there was a steady drain of Japanese gold and silver, for the Dutch were cash traders, and whatever the Japanese ordered from abroad had to be paid for on delivery.

In this way, too, Europe got an occasional bit of news from these hermits of the Pacific. These stories agree that conditions in the Empire were far from satisfactory. Japan was rapidly becoming an object lesson of the doctrine that no nation can ever hope to be completely sufficient unto itself. Towards the end, too, the youth of Japan were beginning to grow increasingly restive. They had heard vague stories about the wonderful science of western Europe. They began to smuggle in scientific and medical works by way of Deshima. They spelled out queer Dutch words, and learned that the world at large had been moving at a terrific pace while Japan alone had stood still.

Then in 1847 the King of Holland sent a trunkful of scientific books to the Court of Yedo as a present, together with a map of the world, warning the Japanese against the further folly of isolation. All this time commercial relations between China and Europe and America were rapidly developing. Vessels bound from San Francisco for Canton sometimes suffered shipwreck on the Japanese coast, and the sailors, being without consular or diplomatic protection, fared rather badly. In 1849 the c apt ain of an American man-of-war threatened to bombard Nagasaki unless eighteen American seamen were returned to him at once. Once more the King of Holland warned Japan against the dangers of continuing a policy that could only lead to disaster. These letters from The Hague merely expressed what all the world had long since known. Sooner or later Japan would have to open her doors to Western commerce, and if she refused to do so peaceably she would be obliged to do so by force.

Russia, which was slowly pushing farther and farther down the coast of Alaska, was slowly making plans to increase its hold upon the western Pacific. The only country that could act without being suspected of having territorial ambitions was America. In

1853 Commodore Perry, with four warships and 560 men, entered Uraga harbour. This first visit caused a panic such as Japan had never experienced. The Emperor officially invoked the aid of Heaven, and as soon as Perry was gone (he remained only ten days to deliver a letter from the President to the Emperor) the Dutch were requested to furnish a warship, forts were manned, old Portuguese guns were mounted, and everything was done to prepare for a second visit of these steam-propelled monsters from the east.

All over the country the people took sides. Most of them were in favour of isolation at all costs, but others declared for the policy of the open door. The Shogun, belonging to the latter, lost much of his power and was denounced as a "friend of the foreigners." But in the end it was the Emperor who benefited most from that ever-famous visit of Admiral Perry.

The Shogunate, as the undisputed head of an absolutely feudal system of government, had long since oudived its own usefulness, as had those Daimyos and Samurai who still insisted upon carrying their swords as if they lived in 1653 instead of 1853, and were still actually engaged in the laudable task of suppressing civil war. It was time for a change all along the line.

By mere chance it so happened that the Emperor, who was then the nominal head of the nation, was also a young man of extraordinary ability and great intelligence. He prevailed upon the Shogun to resign and once more took hold of the reins of government. He let himself be persuaded that further isolation meant suicide, and now welcomed all foreigners as cordially as before that he had repelled them. And the Meiji, or era of enlightenment, which he inaugurated changed Japan from a sixteenth-century feudal state into a modern, industrialized nation.

To ask whether such a complete reversion of feelings on such a tremendous scale is ever a good and desirable thing for any people is to pose a useless question. Factories and large armies and large navies and coal mines and steel foundries may make for happiness or they may not. I don't know. Some say yes and others say no. It will always depend a great deal upon the individuals in question. The Russians ten years ago nursed their

souls and loved their saints. To-day they burn their saints in the kitchen stove and their souls now dwell with perfect contentment in the exhaust pipe of an engine.

Personally I believe that such developments are absolutely inevitable. In themselves they are neither absolutely good nor absolutely bad, because they are necessary and are part of that development by which we hope to set ourselves free from the worries of hunger and the fear of economic uncertainty. That the machine, who is both the father and the mother of such a change, also destroys a great deal that is desirable and beautiful no one will dare to deny. That the Japan of Hokusai and Utamaro would have been a much more interesting country to visit than the Japan of the Japanese standard oil and the Tokyo gasworks is undeniably true. But Hokusai and Utamaro are dead and gone, and the Tokyo housewives prefer cooking with gas to cooking over a slow charcoal fire, and that is the answer.

Fujiyama, the venerable, white-haired volcano which has not spoken a word since 1707, now looks down upon cigarette posters where formerly little children offered flowers at a wayside shrine. The holy deer in the temple park hurt their feet on tin cans thrown away by careless picnic parties.

But Fuji knows—some day this too will come to an end.

## Chapter XL

# THE PHILIPPINES, AN OLD ADMINISTRATIVE PART OF MEXICO

1 HE Philippines belong to that row of islands which runs in a semicircle from Kamchatka to Java. These bits of dry land are remnants of the outer edge of the old continent. They were high enough to remain above sea-level when the waters of the Pacific covered the bottom of those valleys since then known as the Sea of Japan, the East China sea, and the South China sea.

There are more than 7000 islands in the Philippine group, but only 462 of these are bigger than a square mile. The others are merely large cliffs or little bits of marshland, so insignificant that only one-quarter of them have even been given a name. All of them together are about as large as England and Scodand, and they have a population of 11,000,000 natives, with a very large number of Chinese and Japanese and about 100,000 whites. This whole group at one time must have been highly volcanic, although to-day we can only distinguish twenty-five real volcanoes. Even those, with two or three exceptions, seem to have stopped working at their trade.

For this we ought to be duly grateful, as the Philippines are very dangerously situated from a geological point of view. The deepest hole in the ocean which we have so far been able to locate lies just east of the Philippines. That is die spot of which I told you and which is so deep that if we used it as a burial ground for the Himalayas the top of Mount Everest, the highest mountain of our planet, would still be over 6000 feet under water. If things should ever begin to slide in that little corner of the world there would be few left to tell the tale.

The most important of the Philippine islands is Luzon. It has the shape of a polliwog, and in the centre rises to a height of 9000 feet. The most important city and the capital of the whole group *is* situated on the west coast of Luzon, and its name is Manila. The Spaniards founded it in 1571, on the ruins of an old Mohammedan sctdement, and it is called after a weed, the *nilady* which grew abundandy all over the place. In the year 1590 it was given those walls which were to prove more endurable than the rule of those who built them.

But even under the bad Spanish management Manila soon developed into the most important commercial centre of the Far East. The harbour was full of boats from China and Japan and India, and even from faraway Arabia. They came to this port to exchange their merchandise for the European products which the Spaniards had brought to the Philippines by way of their Mexican possessions in Central America. For, rather than risk the voyage across the Indian Ocean and by way of the Cape, which would have exposed them to the attacks of the British and the Dutch, the Spaniards sent their vessels directly from Manila to the Gulf of Tehuantepec, then carried the goods across the American isthmus, and on the other side reloaded them into vessels that sailed for home by way of Cuba and Porto Rico.

To the south of Luzon lie a dozen fairly large islands, of which Samar and Panay (with the city of Iloilo, the second largest city of the Philippines) and Negros and Cebu are the best known. To the south of these lies Mindanao, only a little smaller than Luzon, and famous for the stubborn resistance with which the natives, the Mohammedan Moros, have fought both Spaniard and American to retain their independence. The biggest city of Mindanao is Zamboanga, which faces the Sulu Sea, for, generally speaking, the Philippines have always turned their back upon the Pacific. Their real interests lay in the west, they traded with the West, and it was from the West that they got their religion and their first concepts of civilization. That they were discovered by people who approached them from the east was pure accident.

Magellan, who landed here in 1521, had merely taken this unusual route to settle a point of law that was threatening difficulties between his employer, the King of Spain, and the Pope. In 1494 the Pope, in order to make an end to all further strife between his

beloved children of the Iberian peninsula, had taken a ruler and had divided the whole world into two equal parts by drawing a line from the north to the south just west of the Azores and the Cape Verde Islands (roughly corresponding to our fiftieth degree of longitude west of Greenwich). He had given the Spaniards everything to the west of that line, and the Portuguese everything to the east. That was the famous treaty of Tordesillas upon which the Spaniards based their right to execute all those who dared to pass 'beyond the line,' and which made the first English and Dutch expeditions to the American mainland such very hazardous enterprises, for whoever was caught 'beyond the line' was immediately hanged like a common pirate.

The Pope, however, who had made this venture in applied geography, the notorious Alexander VI, the father of Cesare and Lucrezia Borgia, was himself a Spaniard, and the Portuguese claimed that the treaty had not been quite fair to their interests. Hence a century of wrangling and fighting as to who owned what. In connexion with this quarrel Magellan, although a Portuguese, had been employed by the King of Spain to proceed to the Indian Ocean by way of the eastern route "and to decide whether the rich spice islands of the Moluccas lay within that part of the Indies which the Pope had given to the Portuguese or to the Spaniards. The Portuguese proved to be right. They got the Moluccas, which shordy afterwards they lost to the Dutch; but the Spaniards, who had come upon the Philippines in this accidental way, kept them for their own benefit and administered them from Mexico. This meant a wholesale exodus of friars from the New Castile to a territory that promised more profitable results than would ever be obtained among the fast dwindling races of Central America.

The friars, it must be confessed, did a thorough job among their Filipino charges. Indeed, if they had only been a little less successful the task of the United States in the Philippines would have been a good deal easier. For when the United States acquired those ancient Spanish possessions in 1898 the Americans were for the first time in their political existence called upon to deal with a people who were almost 100% Catholic.

The United States may not be a Protestant nation in the official sense of the word, but their general philosophy of life is decidedly Protestant and very decidedly un-Catholic. They may be inspired by the best of intentions towards the Philippines, give them endless good roads, thousands of schools, three universities, hospitals, doctors, nurses, incubators, meat and fish inspection, hygiene, and a thousand and one benefits of progress of which the Spaniards had never even heard. But all these generous expressions of goodwill mean comparatively little to people who from their earliest childhood have been taught to regard such worldly comforts and advantages as something very nice and pleasant but not to be compared to the chance of gaining salvation in another world, where hygiene and hospitals and good roads and schools shall no longer be of any interest to anybody.

## Chapter XL1

# THE DUTCH EAST INDIES, THE TAIL THAT WAGS THE DOG

1 HAVE already told you how Japan and Formosa and the Philippines are merely the outer mountainous edges of the old Asiatic continent which in the course of millions of years got separated from the mainland by the waters of the Pacific Ocean.

The Malay Islands on the other hand (Malaysia, Insulinde, Indian Archipelago, the Dutch East Indies—they are known by so many different names) are not merely part of the old outer edge of Asia. They are the remnants of an enormous peninsula as large as that of China, which reached from Burma and Siam and Cochin-China eastward to Australia. During the earliest ages of our geographical history this peninsula may have been directly connected with the Asiatic continent (then enormously larger than to-day) and afterwards, during a period about which we are a little better informed, it was separated from Australia only by a narrow strip of water not much wider than the present Torres Strait between Queensland and New Guinea.

The reason for the cataclysmic changes which have turned so vast a piece of dry land into a group of oddly shaped islands, running all the way from Borneo, which is as large as the whole of the Scandinavian peninsula, down to thousands of tiny bits of rock situated wherever they happen to be most inconvenient to navigation, is not hard to discover. This part of the world was among the most volcanic regions of the earth. Even to-day Java retains the blue ribbon for volcanic activities. During the last three centuries, however, the hundred and twenty-odd volcanoes of Java have on the whole been very well-behaved, as have those of Sumatra, a little towards the west.

When Brahmanism, the old religion of India, was prevalent

among the Javanese, the priests used to placate the spirits that dwelt in the bowels of the earth by an occasional offering of human beings, who were pitched bodily into the boiling cauldron of the craters—apparently with success, for although the volcanoes continue to puff and roar and occasionally go on the rampage, there has been no major catastrophe for several centuries.

But the remnants of Krakatoa lie there as a dreadful warning of something that may happen again at any moment. On the morning of August 26, 1883, the island of Krakatoa, situated in the Sunda Strait between Sumatra and Java, was very much as it had always been since a prehistoric eruption had blown away the top of its crater and had cut the island up into several small pieces. Two days later the whole northern part of the island was gone. Where there had been hills 1500 feet high there now was a deep hollow, lying more than a thousand feet below the surface of the Indian Ocean. The noise of that explosion was hear-d 3000 miles away. Ashes were blown seventeen miles up in the air. The volcanic dust spread all over Africa, Europe, Asia, and America, and even as far north as the North Cape. The sky for six weeks afterwards was strangely coloured in localities far distant from Krakatoa as if from forest fires.

But the disturbance caused on the ocean was much more disastrous than that caused on land, for Krakatoa was uninhabited. A tidal wave more than fifty feet high swept along the coast of Java and killed 36,000 people. It wiped out harbours and villages, and destroyed large vessels as if they had been firewood. Ceylon and Mauritius were affected by these waves. They made themselves noticeable near Cape Horn, which is almost 8000 miles away, and they were faintly observed in the English Channel, which is 11,000 miles distant from the Strait of Sunda.

A year ago the remnant of the Krakatoa volcano was once more beginning to show signs of activity. And no one can foretell when or where the subterranean lightning will strike next. As for the people who live there, they are like all others who live under similar circumstances. They pay less attention to the volcanoes than the average pedestrian pays to passing motor traffic.

This fatalistic attitude may be due to the Mohammedan faith.

It may also be the result of just plain ordinary contentment with life and the conviction that volcanic eruptions, like foreign dominations or floods or fires, are all of them negligible incidents in life and of small importance to the man who tills his fields, whose ancestors ever since the beginning of the world have tilled these same fields, whose children will till these same fields, and who



THE DUTCH EAST INDIES COMPARED TO EUROPE

none of them have feared or are likely to fear that they may go short of food.

This sounds as if I were trying to describe Java as a sort of earthly Paradise. It is hardly that, but it has been so supremely favoured by Nature as to deserve a page to itself.

There is the soil, 28% of which is of volcanic origin. That soil, if treated at all kindly and understandingly, will yield three complete harvests every twelve months.

There is the climate, which although hot enough to favour the cultivation of every known tropical plant, is not excessive and which in the mountainous regions is much more agreeable than that of New York or Washington during the summer. For Java and the other islands of Insulinde, although so near the equator that the days and nights are almost equally long, is on all sides surrounded by the sea. It therefore has moisture enough for all purposes, and the temperature never goes much above or below the F. mean annual temperature of 79°. Thus it is always hot and also always wet, though two seasons are wetter than the others. The seasons follow each other with regularity. The rainy season, or monsoon (an Arabic word meaning 'season' and the name of these seasonal winds that blow regularly in this part of the world), lasts from November to March south of the equator. Then it rains every day at certain hours in Sumatra, which is cut by the equator; the season in the north of the island is always the opposite of that in the south.

As a result of these favourable climatic conditions Java, which is a little larger than England, forms a sort of rectangular breakwater 600 miles long and 120 miles wide, protecting the islands of the inner archipelago against the violence of the southern Indian Ocean, and is able to support nearly 40,000,000 people, while Sumatra, and Borneo, although much larger, have only one-tenth of that population. And because of its great fertility the island has from early times attracted the attention of the white man.

The Portuguese were the first to appear upon the scene. Then came the English and the Dutch, but the English gradually concentrated all their forces upon the exploitation of British India and left Java and the other Malaysian islands to the Dutch. Having committed every possible mistake of which the European was capable in dealing with a native populace during the first three centuries of their rule the Dutch seem at last to have learned a few primary lessons of colonial management. They interfere just as little as possible with the native, and are gradually drawing him more aftd more into the administration of his own country, knowing that the time will come when for good or evil these people will insist upon being given their liberty. With an army of 30,000 men,

of which only one-fifth are white, it must prove impossible to rule a territory fifty times as large as the mother country if the inhabitants have really made up their minds that the foreigner must go. The old days, therefore, of 'forced labour' and 'government plantations' are gone for ever. Schools and railways and hospitals are taking the place of the old punitive expeditions. If eventually one will have to give up these regions as the sovereign master, one may hope to remain behind as an indispensable part of the economic fabric. The old guard, which was firmly convinced that "a native was all right as long as he knew his place," is slowly giving ground to a younger generation which knows that facts are mightier than slogans and that this universe of ours was created on the principle of eternal change.

As for the other islands that belong to the Dutch group, none is as highly cultivated as Java. Celebes, that queerly shaped, spidery island just west of the Moluccas, the original spice-islands for which the English and the Portuguese and the Spaniards and the Dutch fought each other so bitterly throughout the seventeenth century, is being slowly developed by the Dutch to become a second Java. To-day Macassar, the town whence came the oil from which our Victorian grandfathers adorned their locks and which made our Victorian grandmothers knit their endless 'antimacassars,' is one of the most important cities of the Java sea, doing a regular business with Surabaya and Semarang, the main ports on the northern coast of Java, and being in regular communication with Tandjong Priok, which is the harbour of Batavia, the capital, just as Weltevreden is the residential quarter and Buitenzorg the seat of government.

The Molucca islands themselves are not as rich as they used to be, but their inhabitants, the Amboincse, are still renowned for their ability as sailors. Four hundred years ago these same Amboinese were dreaded far and wide as the most voracious cannibals of the Pacific Ocean. To-day they are exemplary Christians\* although, curiously enough, they have given the Dutch East Indian army its best fighting regiments.

Borneo, the main remnant of the submerged Asiatic peninsula,

suffers from under-population due to the strange native belief that head-hunting makes for holiness. The Dutch have been trying to kill this popular pastime by the most drastic forms of punishment. But in the interior no young man, even to-day, is allowed to marry until he has at least one head to his credit. This prolonged process of mutual extermination (the Borneo people will exhibit their gruesome conquests as proudly and as unconcernedly as an



JAVA

expert golfer will show you his cups) has kept the number of the inhabitants far below par. But now at last the rivers are being opened up, and oil and coal and diamond companies are constructing roads, and the savages are gradually being persuaded to turn to the more peaceful pursuits of agriculture. Thus the island, in due course of time, may be able to support twenty times its present population without noticing the difference.

The northern part of Borneo belongs to the English. The north-western corner is an independent state, called Sarawak, and ruled by the descendants of an Englishman, the famous Rajah Brooke, who arrived in the island to suppress a local rebellion and remained to become an independent sovereign.

Another island of great importance in the East is Sunmara which

runs parallel with the Malay peninsula. It is highly volcanic and will grow almost anything, but unfortunately it is cut into two distinct halves by a high mountain-range which has gready retarded its development until the introduction of railways. The motor car and the aeroplane will do more to open up this territory to Western commerce than any other mechanical agency would ever have been able to do.

Between Sumatra and Borneo lie the islands of Banka and Billiton which, being a continuation of the Malay peninsula, arc also exceedingly rich in tin. East of Java lies the famous island of Bali, where the ancient native form of life has been best preserved, and then come Flores and Timor, just north of Australia, and finally New Guinea, which is really part of the Australian mainland and of which only the western half is in Dutch hands. The island, which would cover the greater part of France and Germany, has hardly been touched. There are no rivers leading to the interior and the population is very small, due in part to cannibalism and in part to the backwardness of the natives, for ever decimated by disease and man-hunting. Here and there in the interior there are remnants of pygmy tribes, indicating that the island must have been settled at a very early age.

But then, this whole part of the world is very old, and according to one theory at least it is in this region that man first bade farewell to his anthropoid cousins, the apes. Hence the skull of the man-like creature, the famous *Pithecanthropus erectus*, which was found in the island of Java, and the presence in Borneo and Sumatra of those big, man-like apes which are known as the orang-utan.

It is indeed a curious world, this world of ours. One branch of the family progressed until it was able to build zoos provided with tropical heat. And the other half went to live in them.

# Qhapter XLll

#### **AUSTRALIA**

OPEAKING of the wasteful methods of Nature and the lack of an apparent purpose in creation, Hermann Ludwig von Helmholtz, the famous German scientist, a specialist in the field of physiological optics, is said to have made the remark that if any instrument-maker should have dared to favour him with a contraption as clumsy as the human eye he would have denounced the man as an incompetent bungler who did not know his business.

I am glad Helmholtz did not extend his investigations beyond the realms of physiology and electricity, for I would hate to repeat what he would have said about the geographical arrangement of oiir planet.

Take a country like Greenland. There it lies, almost buried beneath thousands of feet of snow and ice. If those 47,000 square miles could be moved to the middle of the ocean they might support a population of millions of people. Now they offer a scant living to a few thousand polar bears and a handful of half-starved Eskimos. At a first glance Australia must have seemed to offer an even worse example, for there were tremendous obstacles in the way of its development, and it is not surprising that the first white men who saw its shores got an entirely wrong idea of the possibilities of this new country.

Its situation was certainly very much against it. To the north were the Malay Islands. These might appear to be convenient stepping-stones leading from Asia to Australia, but in reality they constituted a very formidable barrier cutting off the one effectually from the other. This was because the islands were inhabited by fierce pirates whose reputation gave no encouragement to wanderers to venture that way. And travellers who were brave and pertinacious enough to reach Australian shores by that route

found no welcome awaiting them when they arrived, for the north-west consists chiefly of an arid and inhospitable tableland. As for the east, that was adequately protected by the south-west trade winds, which drove seafarers steadily north-west, and so prevented them from sighting the shores of the elusive continent.

Thus, although the existence of a great southern continent had been suspected by the Portuguese, the Spaniards, and the Dutch for over a hundred years, nothing definite was known until Abel Tasman undertook his two voyages, and even he saw comparatively little of it. On his first voyage in 1642 he saw only the southern coast of Tasmania, and in 1644, flying the flag of the Dutch East India Company, he sailed from Java along the north and north-western coast of Australia, taking possession of the land in the name of the United Netherlands.

Tasman's visit had no practical result, however, for the Dutch were not interested in what they deemed a wilderness, and so allowed their title to lapse. When James Cook was sent to the Pacific to observe the transit of Venus in 1769 (a century and a quarter after Tasman's voyage) the map-makers of Amsterdam and London were still quite uncertain where exactly they must place this *Terra Australis incognita* in the vast expanse of water that went by the name of the Great Peaceful Ocean. And the bounds of this vast territory of almost 3,000,000 square miles (nearly as large, therefore, as the United States) were not fully explored until Flinders circumnavigated Australia in 1803.

If Australia suffered from its situation its climate must also have seemed little attractive to those early visitors, for the coastal districts are, generally speaking, less comfortable than the areas which lie just behind them, and in the north the damp heat makes the coastal strip not only uncomfortable, but positively unhealthy. This is in contrast to the great mass of the western tableland, which is almost waterless. Such a description, of course, gives an entirely false impression of the Australian climate, which ranges from tropical heat in some parts to a cool, temperate variety as healthy and invigorating as that of Scotland in others, but we have to remember that the most immediately attractive portions of the continent were also the farthest removed from the likely

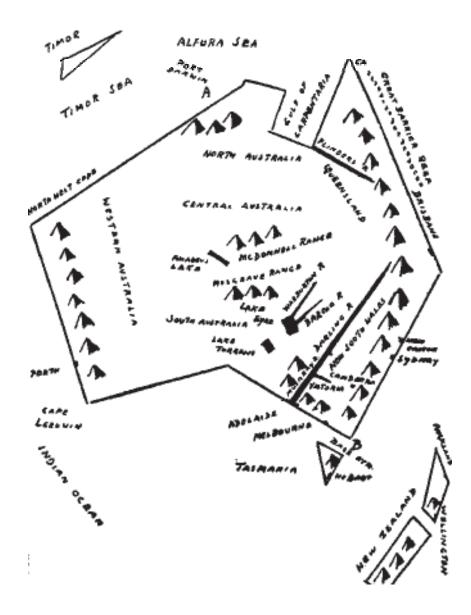
routes in those early days, and that explorers could judge only by what they themselves saw and felt.

Dampier described Australia as having "a dry sandy soil, destitute of water, except you make wells." It is true that there are artesian basins of vast extent where subterranean water-supplies make up to some extent for the lack of surface-water, but this obviously could not serve as any great mitigation of the lot of the first settlers, and even to-day the alkaline nature of much of this water renders it useless for irrigation, though it serves for watering stock.

The highest parts of Australia arc practically everywhere along or near the outer edges of the continent. The interior, therefore, roughly resembles a hollow bowl, and since water does not flow uphill Australia has singularly few rivers for so vast an area. The Murray, the largest of all Australian rivers, is, with its tributary the Darling, 2310 miles long. The Darling rises among the mountains of Queensland, not so many miles away from the Coral Sea, a part of the Pacific Ocean. But instead of running eastward into the Pacific it flows about 2000 miles in a direction mainly south-west to join the lower Murray. For a considerable part of the year (remember that it is winter in the southern hemisphere when it is summer in the northern, and *vice versa*) the Darling for much of its course dwindles to a scries of pools, and so is useless for navigation, though even the pools are invaluable to the sheep-farmers whose lands border upon them.

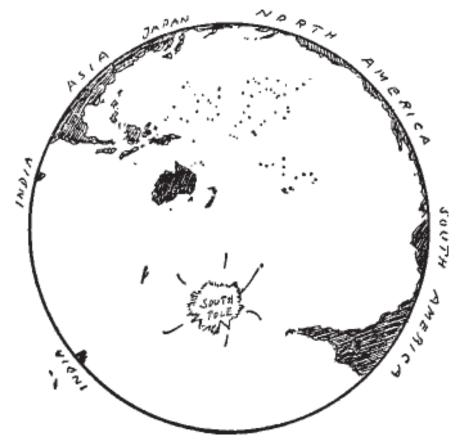
Australia offers a unique example of a great land-mass which at some time in the remote past was cut off from the rest of the world. Thus people, plants, and animals have developed for thousands of years stricdy along their own lines, being neither helped nor hindered by any outside influences.

One result of the prolonged isolation of Australia was that the natives were entirely cut off from the main stream of human progress. So the early setters found in possession aboriginals who were, physically, in a very primitive condition, and they formed, accordingly, a very low opinion of these natives. To quote Dampier once more, they seemed "the miscrablest people of the world." Greater knowledge and a wider sympathy have caused



AUSTRALIA

us to revise that hasty and superficial judgment. The aboriginal had certainly adapted himself to his surroundings in a manner that revealed some intelligence, and his store of myth and legend 'shows him to be possessed of a tradition and civilization of his own. His mode of life was based upon hunting, and hunters the



AUSTRALIA'S ISOLATION

aboriginals have remained, for they date from a time when nobody ever thought of securing food-supplies either by domesticating animals or by growing crops.

The early isolation of Australia affected not only the natives, but also the plants and animals. The continent, thus cut off, developed a specific dry-climate flora of its own, which in time spread from the dry and barren west over all but the coastal regions of the tropical north. There are the acacias, or 'wattles,'

which have since been introduced very successfully into South Africa. Some of these furnish a bark which is valuable for tanning. There are also the eucalyptus-trees, or 'gums,' which vary from dwarfs to giants, rivalling the sequoias of California. Certain trees, like the jarrah, karri, and ironbarks, produce hard woods that are invaluable for furniture, parquetry, and constructional work. Native grasses, like the kangaroo grass, are excellent for pasture, and the saltbush provides abundant fodder in times of drought. On the other hand, the spinifex, which covers so much of the inland desert regions, is too tough a morsel even for the hard-mouthed camel.

The primitive animals of Australia also show peculiarities due to their isolation. We are all familiar with the strange animal called the kangaroo. It belongs to the family of the marsupials—*i. e.*, to the animals which have a pouch in which they carry their young. The marsupials originally came from America, where only two varieties—the opossum and the yapook—remain, but Australia has a considerable number of them.

Another prehistoric remnant is found in the so-called *monotremata*, the lowest sub-class of the mammals, consisting of creatures that have but a single oudet for all the excretory channels of the body. The best-known among these is the grotesque *Ornithorhynchus*, or duck-billed platypus, a brownish creature some twenty inches long, with short fur and the bill of a duck (which in the young has even got teeth) and web feet with long nails and a poisonous horny spur on the heels of the males. This animal, which lays eggs and yet suckles its young like a mammal, is a walking museum of everything that Nature has invented or discarded during the millions of years of her evolutions forward and backward. Another creature of this class is the echidna, or spiny ant-eater, which has five clawed toes on each foot and a long, slender snout like a beak.

As for the rest of the Australian fauna, it contains a most formidable museum of animal curiosities: birds with feathers that are forced like hair; birds that can only walk and are unable to fly; birds that have a strange gurgling note resembling a laugh; cuckoo birds which look like pheasants, nad pigeons as large as chickens; rats with web feet, and rats with tails that enable them to climb trees; lizards able to walk on two legs; fishes with gills and lungs dating back to the days of the ichthyosaurus, which are really a mixture of fish and amphibian; wild dogs that resemble both a jackal and a wolf, and may be the descendants of pariah dogs imported into Australia by some of the earliest immigrants from the Asiatic mainland; and a whole menagerie of other peculiarities.

But that is not all. Australia also has an assortment of insects of its own, including the well-known termites, or white ants, which have an inordinate appetite for wood, and destroy not only trees and plants, but furniture, fences, and houses. There are mosquitoes, too, but these fortunately do not carry yellow fever or malaria. The bees have no sting, and some of the ants both bite and sting.

The worst plague, however, is not of Australian origin at all, but an import from Europe. I refer to Brer Rabbit, a harmless enough creature in his usual haunts, but a terrific nuisance among the sandy wastes of a continent where the creatures can breed ad libitum. The first rabbits were introduced from England in 1862 for the purpose of a little sport. The colonists were bored. Hunting rabbits would be a pleasant diversion to break the monotony of life in the bush. A few of these rabbits escaped, and they set up housekeeping in the well-known rabbit fashion. Astronomers, accustomed to deal with large figures, have tried to compute the number of rabbits that must be at large at the present moment in Australia. They have come to the conclusion that there must be almost 4,000,000,000 of them, and it is said that if the rabbits could be exterminated Australia would be able to increase its live stock by 25 per cent. Entire regions have been devastated by these rodents. An effort was made to save Western Australia from the invasion of rabbits from the east by erecting a rabbit-proof fence of chicken-wire over three feet high and three feet below the ground, to prevent the vermin from digging underneath. But it was too late: the rabbits were there already. Poison was then tried, but also in vain. The wild animals which regulate the rabbit supply in the rest of the world were





HOW JAPAN WAS MADE




AUSTRALIA AND NEW ZEALAND

385

not to be found in Australia, or refused to adapt themselves to this strange land, and died as soon as they were imported. And in spite of all the white man has done the rabbits continue to multiply as merrily as the sparrow, another European importation which is now the dread of all garden-lovers, and as rapidly as the prickly pear, which has taken to the sandy Australian soil as a seal takes to water.

Nevertheless, and in spite of these terrific handicaps, the immi-



AUSTRALIA IS FOUND

grants have succeeded in making Australia the most important wool-growing country of the world. To-day Australia, with over 100,000,000 sheep, looks after one-quarter of all the wool we wear, and wool accounts for fully two-fifths of the country's exports.

As the Australian mainland is the oldest land in the world, it is self-evident that it must contain a great variety of minerals. The gold rush of the early fifties drew attention to the Australian goldfields. Since then lead, copper, tin, iron, and coal have also been mined, but oil has not yet been found. Diamonds occur, but they are rare. Precious and semi-precious stones, on the other hand, such as sapphires and opals, occur in large quantities. Lack of capital and adequate transport have prevented a thorough exploitation of these treasures, but that will come when Australia has recovered from the years of financial stress through which, like all other nations of the world, she has been passing. Then she will be able to take advantage of her vast stores of hidden treasures.

Meanwhile Australia enjoys the distinction of having been, next to Africa, the most difficult continent to explore. By the beginning of the nineteenth century her three main divisions were fairly well understood. There was the tableland of the west, which had an average altitude of 2000 feet, although in some spots it rose\* as high as 4000 feet. This tableland was also the



THE PEARL DIVER

gold land of the west, but it had no harbours and only one city of any importance, Perth. Then there were the eastern highlands, very ancient mountain-ranges, which rain and wind had gradually worn away, until the highest peak, Mount Kosciusco, was only 7328 feet above sea-level. This was the part of the continent with good harbours, and therefore it attracted the first colonists.

Between these two elevated plateaux lay a wide plain which never rose above 600 feet, and which, in the region of Lake Eyre, actually sank below sca-level. This plain was cut in halves by two mountain-ranges, the Flinders range and the Grey range, which latter connected in the north with the mountains of Queensland.

The first immigrants were people who, according to the laws of England in the latter half of the eighteenth century, were considered 'criminals,' but who often were guilty of no worse crime than that poverty or misery which drives men and women to commit some petty offence such as the theft of a loaf of bread or a few apples. The intention was to form the first penal setdement on the shores of Botany Bay, so called because the naturalist who accompanied Captain Cook found a large number of new botanical specimens there. Actually, however, it was formed at Port Jackson, farther north. The colony itself was called New South Wales, and Sydney was the capital. The island of Tasmania, then part of New South Wales, was converted into a penal station in 1803, and the convicts were gathered together in the neighbourhood of the present city of Hobart. In 1825 the city of Brisbane, the capital of Queensland, was founded. During the thirties a setdement at the head of the bay called Port Phillip was named after Lord Melbourne, and it became the capital of the province of Victoria. Adelaide, the capital of South Australia, dates back to the same period, but Perth, the capital of Western Australia, remained an insignificant village until the days of the great western gold rush of the nineties. As for the northern territory, administered by the Commonwealth, although it has an area of half a million square miles, it has only 5000 inhabitants, of whom less than 2000 live in Port Darwin, on the Timor Sea, one of the finest natural harbours in the world, but without a vestige of trade.

In 1901 these six states, with 6,000,000 inhabitants, of whom three-quarters lived in the east, formed the Commonwealth of Australia, and seven years later they decided to build themselves a new capital called Canberra, situated 200 miles south-west of Sydney and not far away from Mount Kosciusco, the highest mountain of Australia.

In 1927 the Dominion took possession of its new headquarters, and this has coincided with a time of great stress and difficulty. The development of the country has been a cosdy affair, and it

may be that those responsible for the government of Australia were trying to go too fast. All the countries of the world were feeling the financial strain very severely, and it is not a matter for surprise that a new country like Australia should have found it difficult to weather the storm. In 1931 the Commonwealth was no longer able to get the credit to enable it to carry on its work, and drastic measures became necessary. These were taken heroically, and signs are not wanting to show that the worst of the storm has passed.

Australia is very thinly populated, and this does not lessen its problems. Tasmania and New South Wales have eight people to the square mile. Victoria has twenty. But Queensland and South Australia have only one, and Western Australia only one-half per square mile. Who is to carry on the work of developing this great land and of exploiting its vast resources? The question is not easy to answer, for though Australia needs men sorely she wants only those who will be able to do the work required of them, and will enable the Government to build up a solid and enduring state. Newcomers often prefer the amenities of the towns to the hardships involved in breaking new ground, and those who uphold the 'White Australia' policy dread the problems which would inevitably arise from a great coloured incursion. The future will bring its own solution, but the study of the problem brings the uneasy reflection that so great a part of Australia is unsettled and uncultivated, while close by are countries which need colonies for their teeming multitudes of surplus population.

# Chapter XLIII NEW ZEALAND

N EW ZEALAND, together with her newly acquired possessions among the Samoan Islands, is nearly twice as large as England and Wales together. The population is nearly 1,500,000, of whom 138,000 live in Wellington, the capital, which is situated on the North Island.

It was first seen by Abel Tasman in 1642, and was called by him after that southern island province of his native land, in which the first part of this geography was written. Some three centuries before it had been discovered by the Polynesian canoemen, those marvellous mariners of the Pacific whose curiously shaped straw maps were so dependable that they could sail thousands of miles from home and always be sure of finding their way back.

These Polynesian conquerors became the ancestors of the war-like and handsome race of the Maoris, of whom there were some 50,000 left in 1906, and who now number about 67,000. The Maoris are evidently one of the few examples of a native stock which has been able to maintain itself against the white man and to adopt some of the more agreeable virtues of Western civilization without at the same time drinking itself to death. They have given up several of their ancient habits and customs, such as eating their enemies and tattooing their faces, and they send representatives to the New Zealand parliament and build churches which are in every way as unattractive as the chapels constructed by their white masters, all of which bids well for the future, as far as the racial problem is concerned.

During the first quarter of the nineteenth century both the French and the English tried to get hold of these islands by means of their respective missionaries. But in 1833 the Maoris placed

themselves under the protection of the English, and in 1839 the English formally took possession of all New Zealand territory.

If the French squadron had been three days earlier, New Zealand would to-day be a French colony like New Caledonia and the Marquesas and so many other islands of the Pacific. In 1840 the islands became a dependency of the Australian colony of New South Wales, and in 1847 an English Crown Colony. In 1901 New Zealand was given a chance to join the Australian Commonwealth, but it declined the honour. Since 1907 it has been an independent dominion with an English governor-general but a representative government of its own.


As for the geological aspect of these two big islands, they have probably never been part of the Australian mainland, for the Tasman Sea which separates them is more than 15,000 feet deep and 1200 miles wide. They are probably the remnants of a high mountain-range which once upon a time formed the western shores of the Pacific. But the changes have been so numerous that it is difficult to state precisely how the present islands came into being. What makes their case even more difficult is the fact that they have so little in common with each other. Whereas the North Island is a tremendously volcanic region (a sort of Yellowstone Park of the Pacific), the South Island, separated from the North Island by the Cook Strait, which is only 20 miles wide, is a replica of Switzerland with a few Norwegian fjords thrown in for good measure.

New Zealand is not in any way tropical. It is as far removed from the Equator as Italy, and enjoys the same sort of climate. This means that it is much more likely to become a permanent European establishment than Australia. All sorts of European fruits, such as peaches and apricots and apples and grapes and oranges, can be cultivated in the valleys, while the mountain sides provide excellent grazing for catde. A native flax, which must not be confused with the flax grown in Europe, is used for making clothes and mats, and the slow growing trees of the North Island, exported chiefly from Auckland, make excellent timber.

In 1901 New Zealand annexed a number of islands of the Pacific. Among them were the Cook Islands and the Island of

Rarotonga, from where, according to Maori belief New Zealand got its first Polynesian settlers. The Cook Islands are of volcanic origin, but thereupon we leave the volcanic belt and get into the midst of the coral islands.

These arc formed by little marine organisms, the *Anthozoa*, or 'flower-animals,' whose assembled skeletons are responsible for



NEW ZEALAND LOOKS VERY MUCH LIKE NORWAY

the thousands of reefs and islets which dot this part of the Pacific Ocean. These polyps are fussy creatures. They can only live in fresh salt water of a certain temperature. A single frost will kill them. They cannot descend lower than about 600 feet. Whenever we find coral deposits lower than that we know that the bottom of the ocean must have sunk from its original level. But they have been building their little islands for millions of years, and their work is more enduring than that of the best masons. As they depend upon a constant supply of water-in-motion, the polyps who live in the centre of the edifice arc apt to die off first.

The edges then continue to grow and finally they form a socalled atoll, an island consisting of a narrow ring of solid material with a circular lagoon in the centre. There is usually a single entrance to such a lagoon, and it is always away from the prevailing winds as the waves on the other side provide the polyps with a more abundant food supply and therefore make them grow faster.

A number of such atolls which grow coconuts and produce copra now belong to New Zealand, and the German share of Samoa was given to the Dominion as a mandate in recognition of the excellent services of the New Zealand troops during the Great War. What they are going to do with it I do not know.

## Chapter XL1V

THE ISLANDS OF THE PACIFIC, WHERE PEOPLE NEITHER TOIL NOR SPIN, BUT LIVE ALL THE SAME

1 HE Adantic has hardly any islands at all. The Pacific has far too many. The Caroline islands, the Marshall islands, and the Hawaiian islands lie north of the Equator. The others lie south of the Equator. They usually make their appearance in groups. Easter Island, where we hare found those mysterious, gigantic stone statues, is an exception. It lies by itself, but it is much nearer to South America than to Australia.

The Pacific islands can be divided into three distinct groups. There are the islands which are undoubtedly the remnants of the vast Australian continent of prehistoric geological times. New Caledonia, the French penal setdement, is an example of this sort of island. Then there are others like the Fiji islands, Samoa, the Hawaiian or Sandwich islands, and the Marquesas, which are of distinct volcanic origin, with high, cone-shaped mountains. Finally there are the 'low' coral islands like the New Hebrides.

Of all these thousands of islands (many coral islands are only a few feet above water) the most important are the Hawaiian islands, where Captain Cook was murdered by the natives on his way home in 1779. In 1810 they became the centre of a large South Sea Empire which continued to exist until 1893, when they were annexed by the United States. Apart from their great fertility, they are of tremendous importance as half-way stations between America and Asia.

They are a bit shaky. Kilauca, a volcano with the unusual height of 4100 feet, continues to be active. The volcano on Maui, another island of the group, has the biggest crater of the world. But the marvellous climate easily makes up for an occasional worried glance at the smoke plumes of these old but none too

trustworthy friends. Honolulu, on the island of Oahu, is the capital.

The most important city of the Fiji islands is Suva, a port of call for steamers from America to Australia and New Zealand.

The capital of Samoa is Apia.

Another island of which you sometimes hear is Guam, in the Ladrones, half way between Japan and New Guinea and an important American cable station.



THE CORAL ISLAND

Then there is Tahiti, a French possession among the Society islands, where the South Sea film stories are supposed to come from.

Finally there are dozens and dozens of other islands belonging to the three general groups of Melanesia (islands with black inhabitants), and Micronesia (small islands), and Polynesia (many islands). They seem to form regular barriers across the Pacific, running in three parallel belts from north-west to south-east, and making navigation in the Pacific something very different from that in the Adantic, where Rockall is the only danger spot between Ireland and the American coast.

It is said that these islands offer a most agreeable home to all those who find our modern machine-made civilization too complicated for their simple tastes and who prefer peace and quiet and agreeable companions to noise and hurry and the angry looks of jealous competitors. I suppose they are more restful than, let us say, Piccadilly Circus. But they are so dreadfully far away—and do they really grow a herb that will allow the average man to escape from himself?

## Chapter XLV

# AFRICA, THE CONTINENT OF CONTRADICTIONS AND CONTRASTS

AFRICA, like Australia, is the remnant of a much older continent, the greater part of which disappeared beneath the sea a great many millions of years ago. Until comparatively recent geological times it was still connected with Europe. Arabia, geographically speaking a continuation of the Sahara, and Madagascar, which has the fauna and flora of Africa, Asia, and Australia, seem to indicate that there may have been a land connexion between these three continents as recendy as the era during which life first appeared upon our planet.

It is all very complicated, and we shall have to discover a great many more data before we shall be able to say: "It was thus and thus and not otherwise." In the meanwhile it is not a bad idea to mention these theories. They show us that the surface of our planet is constandy changing—that nothing is to-day quite as it was yesterday, and that our ancestors a million years hence will look at our maps (if they are still interested in our funny little globe, having long since learned to fly to other and bigger planets) with ill-concealed surprise, just as we contemplate a hypothetical map of the Tertian or Silurian age, and ask ourselves: "Can such things ever have been?"

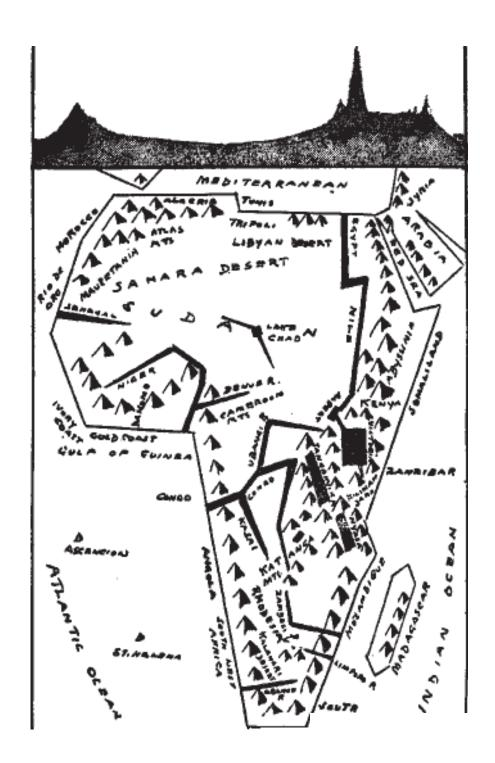
What finally remained of all this ancient territory and what has not changed since the beginning of our so-called 'historical times' consists of two parts, a large square of land north of the Equator and a smaller triangle south of the Equator. But both the square and the triangle suffer from the same geographical disadvantage. Their outer rims are higher than the interior, and as a result the interior resembles a gigantic saucer. Such a condition, as we have already seen in the case of Australia, is very

bad for the country at large. The high edges of the saucer prevent the sea winds from penetrating into the interior, which is therefore apt to turn into a desert, and furthermore they deprive that interior of its natural oudets to the sea. For when the African rivers finally reach the ocean, after having wandered all over the landscape, they must break their way through the rim of the saucer. That means that they suffer from waterfalls and cataracts where they are least wanted. It means that ships cannot use these rivers to reach the interior of the country. It means that trade must wait until artificial harbours have been constructed, and until railways have been built that circumnavigate the waterfalls. In short, it means isolation.

To most of us Africa is merely the 'black continent,' and we usually associate it with tropical forests and Negroes. As a matter of fact much of it, perhaps one-third of the 11,300,000 square miles which the continent occupies (it is therefore three times as large as Europe), is desert and of little value. The population of 140,000,000 is divided into three groups of which one, that of the Negroes, is black, while the other two, the Hamites and the Semites, vary all the way from a dark chocolate to the whiteness of polished ivory.

It is natural, however, that the Negro should have forced himself more upon our attention than his lighter-coloured neighbours. Not only does he impress us as something strange when we first see him, but the mistaken economic conceptions of our ancestors uprooted him from his primitive forests to use him as a cheap and docile form of labour, and it is not always pleasant to be reminded of this disgraceful error of judgment. For Negro slavery has been one of the worst misfortunes that could possibly have overtaken both races, that of the white man as well as that of the black. We shall return to it a little later, but we must first talk of Africa as it was before the invention of Negro slavery.

The Greeks were familiar with Egypt and with the Hamitic race which inhabited the valley of the Nile. The Hamitic races had occupied northern Africa at a very early date and had pushed the original, darker-skinned inhabitants southward in the general



AFRICA

direction of the Sudan while keeping the northern border of the Mediterranean for their own exclusive use. The term 'Hamitic' is a very vague one. There are no typical Hamites as there are typical Swedes or Chinamen. The Hamites are a mixture of Aryans and Semites with a heavy sprinkling of Negro and a number of older races that were already on the premises when these invaders from the east made their first entry.

When they reached Africa they were probably still in the nomadic stage of development, and as a result they spread up the valley of the Nile and went farther southward into Abyssinia and westward as far as the Adantic seaboard. The Berbers of the Atlas Mountains are pure Hamites—or as pure as any Hamite can possibly be—and several of the wandering tribes of the Sahara are of Hamitic origin. The Abyssinians, on the other hand, are now so hopelessly mixed with Semites as to have lost a great many of their Hamitic traits. While the Fellahin, the small-boned farmers of the Nile valley, are also of Hamitic stock, although mixed beyond recognition by thousands of years of intermarriage with other races.

As a rule when we try to classify different races language comes to our rescue. But in northern Africa the spoken tongue is of very little help. There are Semitic tribes which speak only Hamitic, and Hamitic tribes which speak only Arabic, while the Copts, who are Christian and probably the descendants of the ancient ruling caste of Egypt, are the only people who have retained a knowledge of the ancient Hamitic tongue. The Greeks and Romans were apparendy just as much puzzled as we are. They solved the difficulty by calling all the people who came from this neck of the woods' Ethiopians,' or 'burnt faces.' They wondered at their pyramids and at the negroid lips of their Sphinx (or are the lips Hamitic? ask the professors) and admired the patience of their long-suffering peasants and the wisdom of their mathematicians and the learning of their physicians, but they never seemed to have bothered to ask where these people might have come from. They spoke of them as Ethiopians.

One word of warning! If you should go to North Africa, be careful not to call all these people 'Niggers' just because they are

AFRICA 399

often rather dark-skinned. They might resent it, and some of them are among the best fighters in the world. They have got the blood in them of those Egyptian warriors who conquered the whole of western Asia. They may even be the descendants of those Semitic Carthaginians who almost deprived Rome of the mastery of the Mediterranean. They may be the great-grand-children of those Arab conquerors who not so very long ago overran the whole of southern Europe, or the children of those Algerian chieftains who put up such a terrific struggle when France tried to conquer Algeria and when Italy tried to get a foothold in Tunisia. Even if their hair be a little kinky, be careful and remember the fatal day in 1896 when the fuzzy-haired Ethiopians pushed the white-skinned Italians into the Red Sea.

So much for the Hamites, the first people the Europeans saw after they had sailed successfully across the Mediterranean. And little need be added about the Semites, with whom the Europeans came into very painful contact when Hannibal introduced the domesticated elephant to the plains of the Po. But once Carthage had been destroyed the road to Africa lay open; and it is a curious fact that so few Europeans availed themselves of the opportunity to find out what lay beyond that vast sandy region to which the Romans had given the name of Numidia.

Nero, of all emperors, was the first to take a serious interest in African exploration. His expeditions apparently got as far as that village of Fashoda which some thirty years ago was almost the cause of a war between France and England. But the Nero-Nile expedition does not seem to have been the white man's farthest south even in those long ago days. It now seems likely that the Carthaginians several' centuries before had already crossed the Sahara and had visited the Gulf of Guinea. But Carthage had been destroyed, and all knowledge about that central part of Africa was definitely lost. For the Sahara was a barrier which frightened even the hardiest explorers. They might, of course, have followed the coast regions. Europe has a coastline of 23,000 miles, while Africa, three times its size, has a coastline of only 19,000 miles. And these were so completely lacking in harbours that the problem of getting a fresh water supply became an almost

insurmountable obstacle. As a result, navigators who wanted to land anywhere on the African coast were obliged to drop anchor several miles away from land and must then cross the surf in an open boat, a procedure so uncomfortable and so dangerous that few tried it.


And so we had to wait until the beginning of the nineteenth century to learn a few definite facts about the geography of Africa. Even then these sources of information were merely incidental, for the Portuguese, the first explorers of the African west coast, were on their way to the Indies and had very little interest in the land of the naked blackamoors. Since they could not reach India and China without circumnavigating that big barrier of the south, they felt their way along the African coast as carefully as a blind man trying to get out of a dark room. Without in any way looking for them, they stumbled upon several islands, the Azores and the Canary islands and Cape Verde islands. Finally in 1471 they reached the Equator. Then in 1488 Bartholomew Diaz spotted the Storm Cape, now the Cape of Good Hope, or briefly the Cape. In 1498 Vasco da Gama rounded that cape and definitely located the shortest route from Europe to the Indies.

When that had been done, Africa once more dropped out of mind. It was a hindrance to navigation. It was too hot and too dry, or too hot and too damp. The people were savages. The skippers of the sixteenth and seventeenth centuries, on their way to the Orient, called at the different islands, the Azores, Ascension, St Helena, whenever scurvy and a high death-rate among their sailors forced them to buy a few fresh vegetables. But African land to them was bad land. Give it a wide berth. And the poor heathen of that vast continent might have continued to dwell in peace if it had not been for the kindheartedness of the first man ordained a priest in the New World.

Bartolome dc las Casas was the son of a man who had accompanied Columbus on his original voyage to America. The son, appointed Bishop of Chiapa in Mexico, received as compensation for his services a piece of land with the Indian occupants attached to it. In other words, he became a plain, ordinary slave-holder. Every Spaniard then living in the New World had a certain num-

ber of Indians who worked for him. It was a bad system but, like so many bad systems, it was tolerated because, being everybody's business, it was nobody's business. It just happened that las Casas one day clearly realized just how bad the system was and how unfair to the original owners of the land, who were now forced to work in the mines and perform all sorts of menial tasks which they never would have touched had they remained free.

He went to Spain to do something about it. The all-powerful Cardinal Ximencs, confessor of Queen Isabella, thought that he was right, appointed him 'Protector of the Indians' and sent him



ON THE WAY TO THE SLAVERY COAST

back to America to write a report. Las Casas returned to Mexico but found his superiors completely cold on the subject. The Indians had been given unto the Christians to do their bidding, just Uke the animals of the field and the birds of the air and the fishes of the sea. (Sec Genesis i, 28.) Why start something that would upset the entire economic fabric of the New World and furthermore would very seriously interfere with profits?

Then las Casas, who took his God-given task very seriously, had a bright idea. The Indian preferred death to captivity, as had been proved in Haiti where the number of natives had dropped from 1,000,000 to 60,000 in less than fifteen years. But the Negro of Africa did not seem to mind being a slave. In 1516 (direful date

in the history of the New World) las Casas published die details of his famous humanitarian scheme for the complete liberation of his Indian charges. Each Spaniard living in die New Spain was to be granted the right to import twelve African Negroes, and the Indians were to be allowed to return to what remained of their own farms after the immigrants had deprived them of the better parts.

Poor las Casas lived long enough to come to a true realization of what he had done. His shame (for he was an honest man) was such that he retired to a monastery in Haiti. Afterwards he returned to public life and tried once more to fight the batdes of the unfortunate heathen. But nobody listened to him, and when he died in 1556 new plans were under way to bind the Indians even more fully to the soil, and the African slave trade too was in full swing.

What this trade meant to Africa during the 300 years of its existence we can only guess from the few reliable figures that have come down to us. The actual slave-hunting was not done by white men. The Arabs, who could wander at will over the entire northern part which had gradually been converted to Mohammedanism, held a monopoly of that trade. They had sold an occasional shipload of blackamoors to the Portuguese since 1434, but their business did not assume the gigantic proportions of the later days until 1517. There was big money in it. The Emperor Charles V (he of the famous Habsburg chin) bestowed upon one of his Flemish friends a grant which allowed him to carry 4000 African slaves each year to Haiti, Cuba, and Porto Rico. The Fleming at once sold his imperial patent to a Genoese speculator who paid him 25,000 ducats for it. The Genoese in turn sold it to a combination of Portuguese, and these Portuguese went to Africa and got in touch with the Arab dealers and the Arab dealers raided a number of Sudanese villages until they had about 10,000 slaves together (one must count on a heavy percentage of loss during the voyage) who were then packed into the hold of some evil-smelling carack and despatched across the ocean.

Rumours of this new and easy way#to get rich spread far and wide. The Papal Bull which had divided the whole world into



THE DELTA OF THE NILE

two halves, one of which belonged to Spain and one to Portugal, made it impossible for the Spaniards to visit the 'slave coast' themselves. The actual business of buying and transporting this black merchandise was therefore left to the Portuguese. But as soon as the power of the Portuguese had been broken by the English and the Dutch, slave-running became a monopoly of these two Christian nations. They continued to provide all the world with their 'black ivory' (as the Bristol and London merchants playfully called it) until 1807, when Parliament finally passed a Bill making the traffic in slaves a felony punishable with a fine and deportation. But it was a long time from 1517 until 1807 and until even afterwards, for slave-smuggling continued in spite of all the English warships until 1833, when the British Parliament voted ^20,000,000 to compensate the slave owners in British colonies for emancipating their slaves. It did not fully come to an end until the early sixties of the nineteenth century, when practically all European and American nations had abolished slavery definitely (the Argentine abolished it in 1813, Mexico in 1829, U.S.A. in 1863, Brazil in 1888).

How important the trade was in the eyes of Europe's rulers and statesmen is proved by the efforts they made to gain a monopoly of the slave traffic for the sole benefit of their own country. The refusal of Spain to continue a slave contract, thus far held by a few English merchants, even led to a war between England and Spain; and one of the stipulations of the famous peace treaty of Utrecht definitely transferred the West India slave monopoly from the Dutch to the English. Not to be outdone, the Dutch, who in 1620 had landed the first African slaves on Virginian soil, hastened to avail themselves of a law passed during the reign of William and Mary which had opened up the slave trade with the colonies to all the nations of the world. Indeed the Dutch West India Company, which through its scandalous neglect was responsible for the loss of Nieuw Amsterdam, only escaped bankruptcy because it made so much money out of its traffic in slaves.

We have very few statistics upon the subject, for the slavers were usually not the sort of men who took a scientific interest in their business; but those we have are appalling. The French

Cardinal Lavigerie, archbishop of Carthage and founder of the famous Peres Blancs (the missionaries who have done so much good in northern Africa) and a man therefore thoroughly conversant with African affairs, estimated that at least 2,000,000 people per year had been lost to Africa on account of the slave trade, including those who were killed by the hardships of the march to the coast, the children who died because they were too young to be of any value and were therefore left to the mercies of the wild animals, and those who were actually shipped away to foreign shores.

Dr Livingstone, another highly competent judge, put the actual number of slaves taken away from their homes every twelve months (regardless of those who died because they were left behind without any protection) at 350,000, of whom only 70,000 ever reached the other side of the ocean.

Between 1700 and 1786 not less than 600,000 slaves were brought to Jamaica alive, and during the same period more than 2,000,000 slaves were carried from Africa to the West Indies by two of the smaller English slave companies. By the end of the eighteenth century Liverpool, London, and Bristol maintained a fleet of 200 vessels with a total capacity of 47,000 Negroes, which plied regularly between the Gulf of Guinea and the New World. In 1791 when the Quakers and the enemies of slavery in general began their agitation against this outrage, a survey of the slave stations along the Bight of Benin showed 14 English, 15 Dutch, 4 Portuguese, 4 Danish, and 3 French. But the British were better equipped and handled one-half of the whole trade, the rest being divided among the other four nations.

Of the horrible things that happened on the mainland we learned very little until much later, when the British, in order to stamp this business out by the roots, went on shore in search of further violators. It then appeared that native chieftains had been among the chief offenders, selling their own subjects as unceremoniously as those German rulers of the eighteenth century sold their regiments of recruits to the English for the purpose of quelling the rebellion in Virginia and Massachusetts. But the general organization of the business had always been in the hands

of the Arabs. This is rather curious. The Koran highly disapproves of such pursuits, and Mohammedan law in general is much more lenient towards the slaves than the Christian edicts used to be. According to the laws of the white man, the child of a slave by her master was in turn held to be a slave, whereas accord-



THE WATER-HOLE

ing to the Koran, such a child must follow the status of the father, and must therefore be considered as free.

The opening up of the Congo by the unspeakable Leopold II of Belgium and the demand for cheap labour to work his Majesty's concessions started a temporary revival of the slave trade between the Portuguese colony of Angola and the interior of the Congo basin. But fortunately when that miserable old man (a medieval scoundrel on a constitutional throne in a modern democratic

**country—as** strange a contradiction in terms as had been seen for a long time) died, the Congo Free State had already been taken over by the Belgian State, and that meant the end of large-scale attempts to make money out of buying and selling human beings. But even now watch has to be kept against revivals of the nefarious trade in remote parts.

The beginning of the relation between the white man and the black was therefore as unfortunate as it possibly could be. But what followed was just as bad. The reasons for this unfortunate state of affairs I will describe in as few words as possible.

In Asia the white man came face to face with races that were either as civilized as he was himself or more so. Which meant that they were able to fight back, and that the white man must mind his p's and q's or suffer the consequences.

The great Sepoy rebellion in India of the fifties of the last century, the terrible insurrection of Diepo Negoro, which twenty years before had almost deprived Holland of Java, the expulsion of all foreigners from Japan, the Boxer Rebellion of only a few years ago in China, the present unrest in India, and the open defiance of Europe's and America's notes in regard to Manchukuo by Japan are lessons which the white man cannot afford to ignore.

In Australia the white man came in contact with the poor, savage remnants of the early Stone Age, whom he killed at will and with as few pangs of conscience as he destroyed the wild dingoes that ate up his sheep.

The greater part of America was practically uninhabited when the white man arrived. The high and healthy plateaux of Central America and the north-western part of the Andes (Mexico and Peru) had a dense population, but the rest was almost empty. The few wandering nomads could be easily pushed aside and disease and degeneration then did the rest.

But in Africa conditions were different, for in Africa, regardless of slavery, regardless of sickness, regardless of bad gin, regardless of bad treatment, the population refused to die out. What the white man destroyed in the morning was replaced overnight. Yet the white man insisted upon taking the black man's property. The result has been a holocaust of blood, the like of which the world

has rarely seen; and the end is not yet. It is a struggle between the white man's gunpowder and the black man's tropical fertility.

Let us look at the map and give you a general oudinc of where things stand at the present moment.

Roughly speaking, Africa can be divided into seven parts, and these I shall now take up, one by one. We begin in the left upper corner, in the north-west, the infamous coast of Barbary which made our ancestors tremble with fear whenever they had to sail past it on their way from northern Europe to the ports of Italy and the Levant. For it was the land of the terrible Barbary pirates, and capture by them meant years of slavery until the family at home had borrowed enough money to set their poor cousin free.

This whole territory consists of mountains, and quite high mountains, too. And these mountains explain why that country had to develop as it did and why even to-day it has not yet actually been conquered by the white man. They are very treacherous mountains, full of ambushes and deep ravines, allowing a marauding party to make their attack and disappear without giving their victims a chance.

Aeroplanes and long-distance guns are of comparatively little value here. It was only a few years ago that the Spaniards met with a number of terrible defeats at the hands of the Riff people. Our ancestors preferred to pay an annual tribute to the different Sultans ruling this part of the African coast rather than risk their navies and their reputations on dangerous expeditions against harbours which no white man had been allowed to visit. They maintained special consuls in Algiers and Tunis whose business it was to arrange for the ransom of their captured subjects, and they supported religious organizations which had no other purpose than to look after the fate of the sailors who had been unfortunate enough to fall into the hands of the Moors.

Politically speaking, this north-western corner of the African continent is now divided into four separate parts, all of which, however, take their orders from Paris. This process of infiltration and occupation began in 1830. A common, ordinary fly-swatter was the immediate cause of the outbreak of hostilities, but the

real reason was that old public scandal of the north-western Mediterranean, piracy.

At the Congress of Vienna the European powers had decided that 'something must be done' to suppress piracy in the Mediterranean. But of course the different powers could not decide who was to undertake the job, for the hero might keep some territory for himself and that would be unfair to the others—the usual story of all diplomatic conferences.

Now there were two Algerian Jews (all business in northern Africa had been in the hands of Jews for centuries) who had a claim against the French for grain delivered to the French Government in the days before Napoleon—one of those old claims that arc for ever cropping up in the chancellories of the Old and New World, and that have been the cause of so many misunderstandings during the last two centuries. If nations, like individuals, would only pay their bills as they go along, we surely should all be much happier and certainly much safer.

In the course of the negotiations about this little grain bill the Dey of Algiers one day lost his temper and hit the French consul with his fly-swatter. Then there was a blockade and a shot was fired (probably by accident, but such things are always happening when there are warships about), and an expeditionary force sailed across the Mediterranean, and on the fifth of July 1830 the French marched into Algiers and the Dey was taken prisoner and sent into exile, and the war was on in all seriousness.

The mountain people founded a leader, a certain Abd-el-Kader, a pious Mohammedan and a man of great intelligence and courage, who held out against the invaders for fifteen years and who did not surrender until 1847. He *had* previously received the promise that he would be allowed to remain in his own country, but this promise was broken and he was taken to France. Napoleon III, however, set him free on condition that he would never again disturb the peace of his fatherland, and Abd-el-Kader retired to Damascus, where he spent the rest of his days in philosophic meditations and pious deeds, and where he died in 1883.

Long before his demise the last revolt in Algeria had been suppressed. To-day Algeria is merely a Department of France. Its

people have the right to choose their own representatives and protect their interests in the French Parliament in Paris. Its young men have the honour to serve as conscripts in the French army, but that is not entirely a matter of choice. But from an economic point of view, the French have done a great deal of excellent work to improve the living conditions of their new subjects.

Grain is cultivated on the plain between the Adas Mountains and the sea called the Tell. The Shott plateau, so called after many small salt lakes, is a grazing country, and the mountain slopes are more and more being used for wine-growing, while large irrigation works are under construction to allow the raising of tropical fruit for the European market. Iron and copper deposits have been discovered, and railways connect them with Algiers (the capital) and with Oran and Bizcrta, the three main harbours on the Mediterranean.

Tunis, immediately to the cast of the Department of Algiers, is still nominally an independent state with a king of its own, but since 1881 it has been practically a French protectorate. But as France has no surplus population, most of the immigrants are Italians. The latter have a hard time competing with the Jews who moved to this part of the world centuries ago when it was still a Turkish possession, where they had a better chance to survive than under Christian rule.

Next to Tunis, the capital, the city of Sfax is the most important town. Two thousand years ago the land of Tunis was of more importance than it is to-day, for then it formed part of the territory of Kart-hadshat, which the Romans called Carthage. The harbour, which had room for 220 vessels, may still be seen. Otherwise very little remains, for when the Romans really wanted to do a job they did it thoroughly, and their hatred of Carthage (inspired of course by fear and jealousy) was such that they did not leave a single house standing when they finally took the city in 146 B.C. They burned it to the ground, and the charred ruins, lying sixteen feet below the level of the present soil, are all that remains of a city that once upon a time had almost a million inhabitants.

The north-western corner of Africa is officially known as the



THE NILE

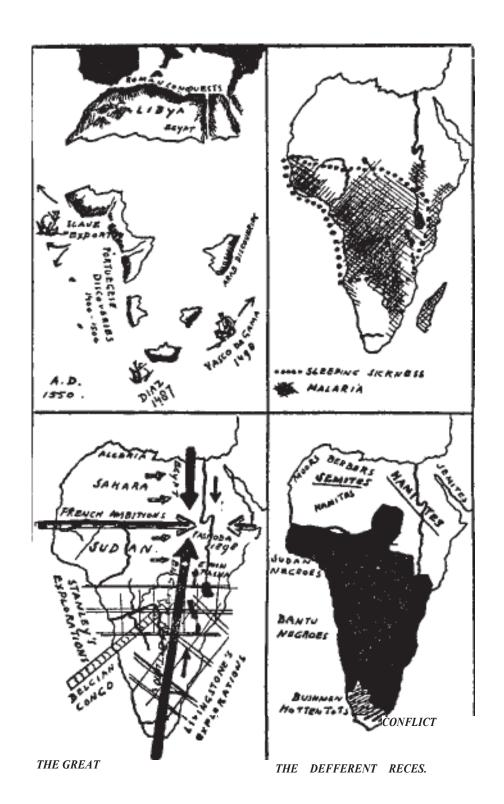
independent sultanate of Morocco. There is still a sultan, but since 1912 he too is merely a puppet of France. Not that he ever amounted to much. The Kabylcs, the mountain folk of the Anti-Adas, were too strongly entrenched to bother much about this distant majesty who for safety's sake varied constandy between his two capitals, Morocco in the south and the holy city of Fez in the north. These handy mountains were such a menace that the valley people never troubled to cultivate their fields. Their harvests would be stolen if they did!

One can say a great deal against French rule in these parts of Africa, but when it comes to the safety of the public highroads, the French have performed wonders. They moved the centre of government to Rabat, a city on the Adantic, where the French navy can lend a helping hand in case of need. Rabat is several hundred miles north of Agadir, another Adantic port which unexpectedly got into the limelight four years before the outbreak of the Great War when the Germans sent a gunboat there to remind France that Morocco must not become another Algiers, an incident which helped a great deal to bring about the final disastrous conflict of 1914-18.

A small corner of Morocco just opposite Gibraltar is a Spanish colony. It was given to Spain as a peace-offering when France took possession of Morocco. The two cities of Ccuta and Mclilla came into the limelight a few years ago in connexion with the defeats which the Spanish troops suffered at the hands of the natives, the so-called Riff-Kabyles.

At the northern end of the Riff Mountains lies Tangier, the internationalist city where during the eighteenth and nineteenth centuries the European ambassadors accredited to the Court of the Sultan of Morocco used to reside, The Sultan did not want them too near his own Court, and Tangier was therefore chosen as their place of residence.

The future of this entire mountainous triangle is no longer a matter of doubt. In another fifty years that whole region will be French, together with the second natural division of Africa which we shall discuss now—that of the great brown desert, the *As-Sahrd* of the Arabs, the Sahara of our modern maps.



AFRICA

The Sahara, which is almost as large as the continent of Europe, runs all the way from the Adantic to the Nile Valley. In the north, except for the Atlas triangle of Morocco, Algiers, and Tunis, the Sahara is bordered by the Mediterranean and in the south by the Sudan. The Sahara is a plateau, but not a very high one, for most of it lies at an altitude of only 1200 feet. Here and there are the remnants of old mountain ridges, worn away by wind and sand. There are a fair number of oases where the subterranean water allows a few thrifty Arabs to lead a not over-opulent existence. The density of population is 0.04 per square mile, which means that the Sahara is practically uninhabited. The best known among the wandering desert tribes are the Tuaregs, excellent fighters. The other Saharians are a mixture of Semite (or Arab) and Hamite (or Egyptian) and Sudanese Negro.

The French Foreign Legion looks after the safety of travellers, and does this exceedingly well. These French Legionnaires (who, by the way, arc never allowed on French soil) may be a bit rough at times, but they have a tough problem on their hands. To police a region as large as Europe with a mere handful of men is no job for saints. Therefore, if we can believe common rumour, very few saints have been encouraged to enlist. The old caravan roads are beginning to lose their importance. The tractor-wheeled motor lorry has taken the place of the smelly camel. It is much less cosdy and infinitely more dependable for very long distances. The days when tens of thousands of camels would forgather in Timbuktu to bring salt to the people of the western Sahara are gone for ever.

Until 1911 that part of the Sahara which borders on the Mediterranean was ruled by a Pasha of its own who recognised the Sultan of Turkey as his overlord. In that year the Italians, knowing that the French were going to take Morocco as soon as they could do so without provoking a war with Germany, suddenly remembered that Libya (the Latin name for Tripoli) had once upon a time been a very prosperous Roman colony. They crossed the Mediterranean and took 400,000 square miles of African territory and hoisted the Italian flag over it and asked the world politely what it was going to do about it. As nobody was particularly interested in Tripoli (sand without iron or oil) the

AFRICA 4\*5

descendants of Caesar were allowed to keep their new colony, and they are now busy building roads and trying to cultivate a little cotton for the textile factories of Lombardy.

On the east, this Italian experiment in the difficult art of colonizing is bordered by Egypt. This country owed most of its prosperity to the fact that it was really a sort of island cut off from the west by the Libyan desert and protected against the south by the Nubian desert, while the Red Sea and the Mediterranean took care of the boundaries in the north and in the east. The actual Egypt, the Egypt of history, the ancient land of the Pharaohs, which was the great storehouse of art and learning and science of the ancient world, consisted of a very narrow strip situated along the shore of a river almost as long as the Mississippi. The real Egypt, not counting the desert, is smaller than the kingdom of the Netherlands. But whereas Holland can feed only 7,000,000 people, the Nile valley is so fertile that it is able to support double that number. When the great irrigation works, begun by the English, shall have been finished, there will be room for many more. But the Fellahin (the tillers of the soil, who are almost without exception Mohammedans) will have to stick to their farms, for industrial activities are not easy in a country which has neither coal nor waterpower.

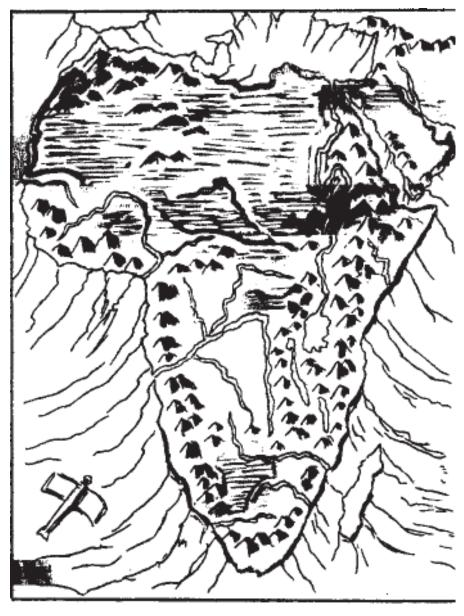
In the seventh century Egypt was invaded and conquered by the armies of that doughty follower of the Prophet, the Caliph Omar I. All through the Middle Ages—which includes the period of the Crusades—these Saracens ruled the ancient realm of the Pharaohs. Within ten years of the capture of Constantinople by the Ottoman Turks a great struggle began between Turkey and Egypt, which ended in the subjugation of Egypt. The country then became a Pashalik, and fell gradually into decay, as the provinces of the Turkish Empire were always wont to fall. But early in the nineteenth century a progressive Pasha, Mohammed Ali, opened Egypt to up-to-date European ideas. His sons and grandsons and great-grandsons squandered the wealth he had piled up (it was one of them who sold the Suez Canal shares to Disraeli), and presendy Egyptian finances got into such a mess that England and France stepped in and assumed what was called the' Dual Control' of the

administration. England took over the undivided responsibility in 1884 and managed Egyptian affairs to the great advantage of the Egyptians for something like thirty years. But the cry: "Egypt for the Egyptians "became so insistent after the Great War that the English renounced their claims and Egypt was once more recognized as an independent kingdom with the right to conclude treaties with other foreign powers, except commercial treaties, which must first be submitted to England. The British troops were withdrawn from all Egyptian cities except Port Said, but Alexandria, which had become the main commercial port on the Mediterranean since Damietta and Rosetta on thexlelta had lost their importance, remained an English naval base.


It was a generous agreement and a perfeedy safe one, for meanwhile England had definitely occupied that eastern part of the Sudan through which the Nile happens to flow. By retaining control over the water of this river, upon which 12,000,000 little brown Egyptians depend for their living, England is certain that she can always make her wants more or less understood in distant Cairo.

No one at all familiar with political conditions in the Near East will blame England for trying to maintain a strong hold upon this part of the world. The Suez Canal, the short cut to India, runs entirely through Egyptian territory, and it would be suicidal for England to let some other power get hold of that salty artery of trade.

The canal, of course, is not of England's making. As a matter of fact, the British Government tried to prevent de Lesseps from beginning to dig it. There were two reasons for this. In the first place, England had not the slightest confidence in the oft-repeated assertions of Napoleon III that the canal, built by French engineers and with French money, was to be merely a commercial venture. Queen Victoria might love her dear brother in the Tuileries, who once upon a time had done service as a London special constable when her beloved subjects were on the verge of rioting for bread, but the average Englishman did not care to hear mention of a name which reminded him too much of a certain nightmare of half a century before. And in the second place, England feared



## THE ATLAHTIC



THE PACIFIC

that this short cut to the Indies and China and Japan would seriously interfere with the prosperity of her own good city on the Cape of Good Hope.

Nevertheless the canal was built, and Signor Verdi composed his noble opera *Aida* in honour of the occasion, and the Khedive ruined himself by providing free board and lodging and free tickets to *Aida* to all his foreign visitors, who filled not less than sixty-



## OASIS

nine vessels when they went a-picnicking from Port Said to Suez, the terminus of the canal on the Red Sea.

Then England changed her tactics, and her Prime Minister, Benjamin Disraeli, bought a majority of the shares in the canal which the Khedive was compelled by his necessities to sell. The canal proved to be a godsend for the trade between Asia and Europe, and produced almost &8,000,000 a year in revenue alone (28,000,000 tons passed through it in 1930).

By the way, Ac famous antiquities of Egypt are scattered over the land. The pyramids you will find in the neighbourhood of Cairo where once stood Memphis. But Thebes, the old capital of upper Egypt, was situated several hundred miles further up the river. Unfortunately the tremendous irrigation works of Assuan have turned the temple of Philae into a group of little islands which are entirely submerged by the muddy waters of the Nile during part of the year, and which are therefore doomed to ultimate destruction. The grave of King Tutankhamen, who died fourteen centuries before the beginning of our era, is to be found in that part of Egypt, as are the graves of many other kings whose former household possessions and whose mummies are gadiered together in the museum of Cairo which is fast becoming a cemetery as well as one of the world's most interesting collections of antiquities.

The third part of Africa, geographically different from all other sections, is the Sudan. The Sudan runs almost parallel with and south of the Sahara until it is brought to a sudden halt by the high plateaux of Abyssinia which separate it from the Red Sea.

Now in the great international bridge game played with Africa as a stake, when one nation calls" three spades" the others at once answer " four diamonds." England had taken the Cape from the Dutch during the beginning of the nineteenth century. The Boers or original Dutch colonists disliked English rule, and in particular they thought that the British Government treated the natives too kindly. They therefore inspanhed their oxen and trekked northward to what is now Natal. But they were not allowed to found an independent state, and so the ox-wagons rolled westward beyond the Vaal river. This time the Boers were left in peace and the independence of the Transvaal was recognized by the British Government in 1852. All, however, was not to be clear sailing for the new colony. The Boers were faced by the fierce and powerful Zulus who would doubtless have proved too much for them without British help. In 1877 their perilous position caused the British Government to annex the Transvaal, an unwise step, for though two years later the British fought and broke the power of the Zulus, in 1880 the Boers took up arms against their protectors and inflicted a severe defeat upon a British army at Majuba Hill. This, however, would not have been conclusive but that Mr Gladstone, who was emineney fair in this matter, on that occasion gave a lesson in forbearance which all statesmen might well copy: "Just because

we were defeated last night and our pride is hurt is no reason why we should insist on the shedding of more blood!" said he, and gave back their independence to the Boers.

But all the world knew what the end would be of this struggle between the British Empire and a handful of farmers. English land companies, acquiring enormous tracts of land from native chiefs, were creeping up further and further northward. Meanwhile British troops, in order to protect Egypt, were slowly but steadily working their way southward along both banks of the Nile. A famous English missionary was exploring the central region of Africa. Plainly the English were digging themselves a tunnel through the heart of the Dark Continent. They had started building operations simultaneously in Cairo and the Cape (the usual way for tunnels to be constructed). Sooner or later the two ends would meet in the region of the great lakes where both the Nile and the Congo came from, and then England could run her trains from Alexandria to Table Bay (so called after the Table Mountain, that curiously shaped mesa that forms a natural background for Capetown) without a change of cars.

What England was so evidency trying to do along a line running from north to south France now planned to do along a line running from west to east, from the Adantic to the Red Sea, let us say from Dakar in the Senegal to Jibouti in French Somaliland, which was also the port of entry for the whole of Abyssinia and which even then was connected by railway with the Abyssinian capital of Addis Ababa.

Such gigantic projects take time, but not quite as much time as we sometimes feel inclined to expect when we look at the map and contemplate the terrific difficulties that are to be overcome. The French were faced with difficulties enough ere they could carry their line to such a hard-to-gct-at spot as Lake Chad, just north of Nigeria—but from there the hardest part of the route began, for the eastern Sudan (now the Anglo-Egyptian Sudan) was as inhospitable a region as the Sahara.

Capital, however, in the hands of an energetic modern power, especially if it sees a chance of making twenty shillings on the pound, will dynamite its way through time and space as lightly

and easily, and usually as ruthlessly, as a war tank rolls through a flock of *gccsc*. The Third French Republic, trying to regain the prestige the Second Empire had lost, was energetic enough, and the stockings and the hidden old cigar boxes of the French peasants produced the necessary capital. The struggle for the right-of-way from west to east in competition with the right-of-way from north to south was on in all seriousness, and the French, who since the beginning of the seventeenth century had been fighting with the English and the Dutch for the possession of the land situated between the Senegal and Gambia rivers, now used that territory as a political tin-opener with which to get at the contents of the unlimited area of the whole of the Sudan.

I can't go into the details of all the operations and machinations and the diplomatic steps and the commercial steps and the lying and cheating and horse-dealing and cajoling that took place before the French could claim the greater part of the western Sudan as part of their African Empire. Even to-day they keep up die pretence of being merely the temporary administrators of a number of protectorates and mandates, but everybody knows what that means. The gangsters who have acquired exclusive control over the New York milk trade will probably call their band of cutthroats "The Milk Dealers' Protection Association." European nations have coined the word 'mandates.' But the results are about the same.

Geographically speaking, the French have made a wise choice. Most of the Sudan is very fertile, which of course explains why the natives are by far the most intelligent and industrious of all the different Negro tribes that inhabit Africa. Part of the soil is the same sort of loess as that found in northern China, and as Senegambia (merely another name for Senegal) is not cut off from the sea by a mountain ridge, the interior has sufficient rainfall to allow the people to breed cattle and grow maize and millet, the staple food of the natives. They are also remarkable artists, whose curious bits of sculpture and pottery look for all the world like the masterpieces of our own futurist painters.

The Sudanese, however, have one great disadvantage from the white man's point of view. They are ardent followers of the

Prophet whose missionaries overran and converted the whole of northern Africa. In the Sudan one race especially, the Fula or Fellatah, a mixture of Negroes and Berbers, who are to be found everywhere south and east of the Senegal river as the dominating class of society, have long been a menace to French authority. But railways and roads and aeroplanes and tanks and caterpillar tractors are more powerful than all the Sudras or verses of the Koran. The Fellatah are learning to drive motor cars. Romance is rapidly making its exit by way of the petrol pump.

Before the French and the English and the Germans setded down in the Sudan, the greater part of this territory belonged to those charming native princes who had grown rich stealing each other's subjects and selling them into slavery. Some of these potentates have gained a certain sad fame as among the most picturesque but also the most brutal of bygone despots. No matter how greedy the new white master might be, he was always a great improvement on the black tyrant who had just been deposed.

The greater part of the southern Sudan is cut off from the ocean by the high steep-faced terraces of the plateau which follows the coastline of the Gulf of Guinea. This prevents rivers such as the Niger from playing a really important part in the development of the interior, for, like the Congo, die Niger is obliged to take a very roundabout way to avoid the main mass of these highlands and, just before it reaches the coast, it must dig a channel through them, with the result that there are a number of cataracts where diey are least wanted (that is, near the sea). The upper part of the great African river is often navigable, but there is nobody there to navigate it. In the case of the Niger this does not hold true. It is more a succession of long lakes and small pools than a regular river, as Mungo Park discovered in 1805 when he gave his life to find the river of which he had dreamed since he was a small boy in Scodand. The formation of the river may have been the reason why the Sudanese, deprived of all waterways, were able to make such a success of their overland trade-routes, and why Timbuktu, on the left bank of the upper Niger, could become such a very important centre of trade, the Nijni-Novgorod of Africa, where the north and the south and the east and the west came together to do business.

Timbuktu owes a great deal of its popularity to its curious name which sounds like the magic formula of some mysterious African witch-doctor. In 1353 it had been visited by the Ibn Batuta, the Marco Polo of the Arab world. Twenty years later it made its first appearance on Spanish maps as a great market for gold and salt, commodities which were of almost equal value in medieval days. When Major Gordon Laing reached it in 1826, after having crossed the Sahara from Tripoli, it was merely die ruins of its former self, having been repeatedly attacked and destroyed by Tuareg and Fellatah marauders. On his way to\* the coast Major Laing was murdered by the Fellatah of Senegambia, but from that time Timbuktu was no longer anodier mysterious Mecca or Khiva or Tibet, but became a plain, ordinary 'objective' of die French forces operating in the western Sudan.

In 1893 it was taken by a French 'army,' consisting of one French naval ensign and six white men, accompanied by twelve Senegalese. The power of the desert tribes was not broken, for soon afterwards they killed most of the white invaders and almost completely destroyed a relief corps of two hundred men which was coming up from the coast to avenge the naval contingent.

But of course it was then merely a matter of time before all of the western Sudan would be in French hands. The same held true of the region round Lake Chad in the central part of the Sudan, which was easier of access, because the Benue river, a tributary of the Niger which runs almost due east and west, is much more navigable than the Niger itself.

Lake Chad, which lies about 700 feet high, is very shallow and rarely deeper than about twenty feet. In contrast to most other inland seas, the water is fresh and not salt. It varies in size with the rainy season, but on the whole seems to be growing smaller and smaller, and in another century it will be merely a marsh. One river loses itself in this lake. It is called the Shari, and the fact that it is merely an inland river which starts a thousand miles from the sea and ends a thousand miles from the sea, yet is as long as the



CONGO AND NIGER

Rhine, will give you a better idea of the proportions of central Africa than almost anything else I can think of.

The mountainous Wadai region east of Lake Chad acts as the great divide between the Nile, the Congo, and the Chad region. Politically it belongs to the French and is supposed to be an administrative part of the French Congo. It also marks the end of the Prench sphere of influence, for on the east of it begins the Anglo-Egyptian Sudan, a country which the ancients knew as the land of the White Nile.

When the English began to survey their road from the Cape to Cairo and decided that they must occupy this most valuable strategic point or run the risk of losing it to some other nation, the eastern Sudan was a desert, plain, simple, and fancy. The Nile was unnavigable, and there were no roads. The people, at the mercy of all the scum from the adjacent deserts, were poor and wretched beyond belief. Geographically it was without any value, but politically its possibilities were enormous. In 1874, therefore, the Khedive of Egypt entrusted the administration of these hundreds of thousands of square miles of " nominal Egyptian territory " to that same " Chinese Gordon " whom we have already met. Gordon remained in the Sudan for six years, and with the help of a very clever Italian assistant, one Romolo Gessi, he accomplished the one thing most needed: he broke up the last of the slave rings, shot the leaders, and set more than 10,000 men and women free and allowed them to return to their homes.

As soon, however, as this humanitarian crusader had turned his back upon the Sudan, the old terrible conditions of misgovernment and oppression returned. The result was the outbreak of a movement for complete independence, a sort of "Sudan for the Sudanese and all the slave-trading we want." The leader of this rebellion was a certain Mohammed Ahmed, who called himself *Mahdi* or guide who would show the faithful the road of the true Moslem faith. In 1883 the Mahdi conquered El Obeid in Kordofan, and later in the same year he destroyed an Egyptian army of 10,000 men under Hicks Pasha, an English colonel in the service of the Khedive. Meanwhile, in 1882, England had assumed a,

protectorate over Egypt, and the Mahdi now had to contend with a more dangerous enemy.

But England was too experienced in colonial affairs and knew the difficulties too well to rush into any rash expeditions. For the moment she counselled the Egyptian Government to withdraw its troops from the Sudan. General Gordon was once more sent to Khartum to arrange for the withdrawal of the remaining Egyptian garrisons. But no sooner had he reached Khartum than the forces of the Mahdi swept northward and left Gordon and his companions marooned in Khartum. He sent urgent messages for relief. Gladstone sent a relief expedition, much too late, for when it was still several days away from Khartum the town was taken by the forces of the Mahdi, and Gordon was murdered. That happened in January of 1885. In June of the same year the Mahdi died. His successor maintained himself as ruler of the Sudan until 1898 when an Anglo-Egyptian army under Kitchener wiped his followers from the face of the desert and recaptured the entire territory as far south as Uganda, which is on the equator.

The English have done an enormous amount of good in improving the condition of the natives by giving them roads, railways, safety, by stamping out all sorts of hideous and unnecessary forms of disease, the usual things which the white man does for the black man and for which the white man expects the black man to say thank you, if he is foolish enough, but for which the black man will shoot the white man in the back just as soon as he can, as the white man knows if he has had a couple of centuries of colonial experience.

The railway southward from Wady Haifa now runs as far as El Obeid in the west and Port Sudan on the Red Sea in the east. If in the years to come an enemy should suddenly destroy the Suez Canal England can still transport her troops from east to west *via* this line that crosses the Nubian desert.

But now we have got to go back a few years and see how the Mahdi revolt was to have the most far-reaching influence upon the development of Africa in a way which had nothing at all to do with the Mahdi himself or his ambitions to become the independent ruler of the land of his fathers.

When the Mahdi uprising began, the Egyptian forces furthest towards the south were forced to find a refuge in a part of central Africa which was then practically unknown. Speke had crossed it in 1858 when he discovered Lake Victoria, the mother lake, so to speak, of the river Nile, But most of the land between Lake Albert and Lake Victoria was still *terra incognita*. This Egyptian force, under command of a German physician, a certain Dr Eduard Schnitzer, better known by his Turkish tide of Emin Pasha, had disappeared from sight after the fall of Khartum, and the world was curious to know what had become of him.

The job of finding him was entrusted to an American newspaper man by the name of Stanley. His name was really Rowlands, but he had adopted that of a New Orleans merchant who had been very good to him when he had first landed in America, a poor English boy who had run away from the workhouse. Stanley was already famous as an African explorer for the voyage which he had undertaken in 1871 to find Dr Livingstone. Since then England had begun to realize the importance of keeping at least a few fingers in the African pie, and the Daily Telegraph co-operated with the New Yor\ Herald in defraying the cost of the voyage. This expedition, which lasted three years, and which was undertaken from east to west, proved that the Lualaba which Livingstone had suspected of being part of the Congo was in reality the beginning of that river. It also showed the vastness of the territory traversed by the Congo river on its circuitous route to the sea, and it brought home tales of strange native tribes, the presence of which no one so far had suspected.

It was this second voyage of Stanley's which drew the attention of the world to the commercial possibilities of the Congo, and which made it possible for Leopold of Belgium to found his Congo Free State.

When at last the fate of Emin Pasha became a subject of world-wide concern, it was only natural that Stanley should be selected as the man best fitted to find him. He began his search in 1887 and the next year he found Emin in Wadelai just north of Lake Albert. Stanley tried to persuade this German, who seems to have exercised a tremendous power over the natives, to enter the service of the

King of the Belgians, which would probably have meant that the great lake region of Africa would also have been added to the territory of the Congo colony. But Emin seems to have had plans of his own. As soon as he reached Zanzibar (he really was not anxious to be' saved ') he got in touch with the German authorities and it was finally decided to send him back, well provided with men and money, to try to establish a German protectorate over the high plateau between the three great lakes of Victoria, Albert, and Tanganyika. Along the coast of Zanzibar the German East Africa Company had acquired large interests as early as 1885. If the lake region were added, Germany would be able to frustrate the English plan for dividing Africa into two parts by a broad strip of English territory running from Egypt to the Cape. But in 1892 Emin was murdered near Stanley Falls on the Congo by Arab slave-dealers who wanted to avenge some of their colleagues deservedly hanged by the stern German in his younger days. Notfiing therefore came of the Emin's dream of the new Germany on the high plateau of Tanganvika. As a result of his disappearance, however, the greater part of central Africa had now been definitely put upon the map. And that brings us to the fifth natural division of Africa, the high mountainous regions of the east.

These stretch all the way from Abyssinia in the north to the Zambesi river in the south, where the territory known as South Africa begins. The northern part of this region is inhabited by Hamites, for the Abyssinians and the Somalis, although they have kinky hair, are not Negroes. The southern part consists of Negroes and a great many Europeans.

The Abyssinians are Christians of a very old vintage, having been converted as early as the fourth century. Their Christian sentiments, however, did not prevent them from making perpetual war upon their neighbours. In 525 they even crossed the Red Sea and conquered the southern part of Arabia, the *Arabia Felix* of the Romans (in contrast to the *Arabia Deserta* of the interior). It was this expedition which had made the young Mohammed realize the necessity for a strong and united Arab fatherland, and which had started him upon his career as **the** founder of a religion and a world-empire.

One of the first things his followers did was to drive the Ethiopians away from the coast towns of the Red Sea and to destroy their business relations with Ceylon and India and far-away Constantinople. After that Ethiopia became a sort of Japan which took no further interest in outside affairs until the middle of the last century when the different European powers began to cast longing glances in the general direction of the peninsula of Somaliland, not because Somaliland was of any possible value, but because it was situated on the Red Sea which soon would be merely an extension of the Suez Canal. France was the first to arrive upon the scene and to occupy the harbour of Jibouti. The English after a punitive expedition against the Emperor Theodore of Abyssinia, during which that extraordinary monarch killed himself rather than fall into the hands of his enemies, took British Somaliland which, situated just opposite Aden, gave them command of the gulf of that name. The Italians took a slice north of the French and British possessions with the intention of using the coastal region as a base of supplies from where to conduct a glorious expedition against Abyssinia.

This glorious expedition took place in 1896, and on that occasion the Italians lost 4500 white and 2000 native troops, with a slightly smaller amount of prisoners. After that the Italians left their Abyssinian neighbours alone for a long while, although they secured another part of Somaliland, south of the British settlement.

In the end, of course, Abyssinia will go the way of Uganda and Zanzibar. But the difficulties of transport, not overcome by the single railway line from Jibuti to Addis Ababa, and the broken-up nature of the entire Abyssinian plateau which makes it a natural fortress, together with the realization that those black men will under circumstances fight with great bitterness, for long saved that ancient kingdom from the usual annexation.

South of Abyssinia and east of the Congo lie the three great African lakes. Of those the Nyasa sends tributaries to the Zambesi, while Lake Victoria is responsible for the Nile, and the Tanganyika Lake connects with the Congo, suggesting that this region must be the highest part of Africa. The investigations of the last fifty years completely bear this out, Kilima Njaro, south-east of Lake

Victoria, is 19,321 feet high; Kenya rises to 17,000 feet, Mount Ruwenzori (the Mountain of the Moon of Ptolemy, which Stanley rediscovered some twenty centuries later) to 16,800 feet, and Elgon to 14,000 feet.

This whole region was originally volcanic, but the African volcanoes have not been working at, their trade for a good many



KILIMA NJARO

centuries. Politically the entire territory is divided into a number of sub-divisions, all of them, however, under British rule.

Uganda, a cotton-growing country, became a protectorate in 1899.

The former possessions of the British East Africa Company, now Kenya Colony, were made part of the Empire in 1920, while the erstwhile holdings of the German East Africa colony became a British mandate in 1918 and arc now part of Tanganyika territory. The most important town in this district is Zanzibar, die capital of an old slave-trading sultanate over which the English established a protectorate in 1890. The town was a great centre for Arab merchants from all over the Indian Ocean. They were probably responsible for the spread of the Swahili language, the jargon of Zanzibar, which is now spoken all along the east coast of Africa just as Malayan has become the *lingua franca* of the islands of the Dutch East Indies. At the present time a slight knowledge of Swahili is the most valuable asset for anyone wishing to do business along the three thousand miles of the Indian Ocean front and their millions of square miles of hinterland.

That closes the chapter on northern Africa, except for die narrow coastal region that lies between the Adantic and the mountains of the Sudan and the Cameroon mountains. This strip of land has been known these last four hundred years as Upper Guinea and Lower Guinea. I have already mentioned the Guineas when I spoke of slavery, for it was there that the 'black ivory 'was gathered ere it was made ready for shipment to the rest of the world. To-day that coast belongs to a number of nations, which realize the growing value of the plant products of this region, particularly palm products.

Sierra Leone is an old English settiement which, like Liberia just to the west of it, was intended to be a homeland for former slaves. Neither Sierra Leone nor Liberia, with its capital city of Monrovia, amounts to anything except sad disappointments in die hearts of a good many perfecdy honest men and women who had hoped for better things when they generously offered their money to return the black man to the country of his great-grandfather's birth.

The Ivory Coast is French. Accra, in British territory, known as the Gold Coast, has a harbour, but a new harbour has been constructed at Takoradi, further west. Railways run inland from both places. Nigeria is also English. The capital is Lagos. Dahomey was an independent native state until the French took it in 1893.

Cameroon was German until the War. It is now a French protectorate. So was Togo until it was partitioned between the French and the English as mandated territory. So was and is Togo. The rest is part of the French Congo, making the whole of that part of

the world a large French equatorial empire with little foreign enclosures

The Dutch East India Company, in order to shorten the voyage from Batavia to Amsterdam, had maintained an overland route of its own by way of Persia and Syria ahd Alexandria. But every time there was a quarrel between two Mesopotamian potentates the mails and the caravans were so hopelessly delayed that the bulk of the merchandise continued to be sent by way of the Cape.

In order that nothing might interfere with the steady flow of their Indian products, the Dutch thereupon occupied a few harbours along the coast of Guinea which they could also use as slave ports, took St Helena, and fortified the Cape.

In 1671 the Dutch, who like all good merchants preferred to have things in writing, bought the land round the fort of Capetown from the Hottentots. That meant the end of the Hottentots, for, deprived of their land, they were forced to move northward into the region of the Orange River and the Vaal which was occupied by their hereditary enemies, the Bushmen. It seemed a punishment from Heaven that those same Dutch farmers, who had been terribly cruel in their dealings with both Hottentots and Bushmen, should afterwards have suffered a similar fate. For Capetown was occupied by the English in 1806 and then it was the turn of the Boers to move northward. They repeated this manoeuvre a number of times until 1902, when the last of their two independent republics, the Transvaal and Orange Free State, were definitely annexed by the English.

Capetown, however, has remained the most important harbour of the whole triangle. But the coastal region counts for nothing compared to the interior, rich in gold and other minerals. This interior consists of a high plateau dotted with low hills called *lopjes*. On the west this plateau is cut off from the Adantic by highlands. On the east it is separated from the Indian Ocean by the Matoppo hills and other ranges, such as the Drakensberg mountains.

None of these mountains has any glaciers. All the rivers therefore of this entire region depend upon rainfall for their water

supply. As a result they are wild torrents in the winter and dry, hollow roads in the summer, and as they have got to break their way through a mountain ridge ere they reach the sea (with the exception of the rivers in Natal, which therefore is the richest of the different countries that now make up the Union of South Africa) they are of no possible use as roads of commerce to the interior.

In order therefore that the hinterland might have access to the sea, a number of railways have been constructed. Before the war the most important of these was the one between Pretoria and Lourenfo Marques on Delagoa Bay in Portuguese East Africa. Since the War the roads to Swakopmund and Liideritz in the former territory of German South-west Africa (now a mandate of the Union) have been finished; and northward one can now go by rail as far as Lake Tanganyika and then, after having crossed the lake by boat, one can take another train from there for the island of Zanzibar. A regular race in railway development is taking place both here and in Central Africa.

In order to get thus far north the traveller is obliged to spend an uncomfortable day crossing the Kalahari desert, but once this has been left behind he enters into the hilly territory of Rhodesia, so called after Cecil Rhodes, the founder of the old British South Africa Chartered Company, and one of the earliest prophets of a united South Africa under British domination. That dream has partially come true. The different chartered companies and the former Boer republics and the Kaffir and Zulu nations are now all of them part of the Union of South Africa which was proclaimed in 1910. But as the Boer element which lives in the country districts seems to be gaining on the English element which has been chiefly attached to the cities, there is a violent struggle going on to decide which of the two rival elements shall be the dominant factor. By way of compromise, Capetown has been made the place where the Parliament of the Union meets, but Pretoria, the old capital of the Transvaal Republic, has been promoted to act as the seat of the Government.

As for the two unusually large remnants of the ancient Portuguese Empire which continue to separate the Union of South

Africa from the Atlantic and the Indian Ocean, Angola in the west and Mozambique in the east, they are so badly administered that they may possibly in course of time be taken over by one of their more powerful neighbours. Just now, with agricultural products at a lower price tiian ever before and catde-breeding at a complete standstill, the South Africans are not in search of fresh pastures and grain fields. When times return to normal, these Portuguese colonies may be annexed without the firing of a single gun. For South Africa is developing a new race, neither Dutch nor English but purely South African. And it is so rich in mineral wealth, in copper and coal and iron, and the soil is fertile enough that it may well develop into a sort of United States on a slightly smaller scale.

At the other side of the strait of Mozambique lies the island of Madagascar which measures 230,000 square miles and is slightly larger than the Republic of France to which it belongs. The population is not far short of 4,000,000. It is a mountainous island and the eastern part, exposed to the trade-winds, has excellent timber which is exported from the harbour of Tamatave, connected by rail with the capital, Antananarivo. Other exports are hides, rubber, and copal.

The people look more like Malays than like Negroes. But Madagascar must have been separated from Africa at a very early period in our geological history, for none of the usual African animals are to be found on the island.

East of Madagascar lie two little islands which were of great importance when the India trade still followed the route of the Cape. They are Mauritius and Reunion. Mauritius, an old freshwater vegetable station of the Dutch East India Company, is now English, and Reunion is French.

As for the other islands which, geographically speaking, belong to Africa, I have already mentioned St Helena, while Ascension, further to the north in the Adantic, is also a coaling and a cable station. The Cape Verde islands are Portuguese. They lie a few hundred miles west of the coast of Mauretania, now occupied by the insignificant Spanish colony of Rio de Oro. The Canary islands are Spanish. TenerifFe, with Santa Cruz, the capital, and its well-known volcano, Madeira and the Azores are Portuguese.

As for the island of St Brandon, in which all honest skippers of the seventeenth and eighteenth centuries believed as firmly as we ourselves believe in the tables of multiplication, that was situated here too. But no one could ever find out where, because it went to the bottom of the ocean as soon as any vessel came near it, and only reappeared when the visitor was gone. That seems to have been a sensible thing to do on the part of an African island. It was the only way it could escape being occupied by a foreign power.

Most continents can be reduced to a few simple images. We say 'Europe' and we see the dome of St Peter's and ruined castles on the Rhine and the silent fjords of Norway and we hear the troika bells of Russia. Asia calls forth pictures of pagodas and masses of little brown men bathing in a wide river, and strange temples, ten thousand feet up in the air, and the placid symmetry of old Fuji. America means skyscrapers, factory chimneys, an old Indian on a pony going nowhere in particular. Even far-off Australia has its symbols, the Southern Cross, the amiable kangaroo with his inquisitive and intelligent eyes.

But Africa, how shall we reduce that land of contrasts and extremes to a single symbol?

It is a land of torrid heat without any serviceable rivers. Yet the Nile is almost as long as the Amazon, and the Congo is only a litde shorter than the Mississippi, and the Niger longer than the Hwang Ho. It is a land of torrential rains and insufferable moisture. Yet the Sahara alone, the driest of all deserts, is larger than all of Australia, and the Kalahari is as big as the British Isles.

The people are weak and helpless, the black man does not know how to defend himself. Yet the most perfecdy organized military machine the world has ever seen was developed among the Zulus, and the desert Bedouins and other northern tribes have been known to charge successfully against European troops armed with machine-guns.

Africa has no convenient inland seas like the Baltic or the American Great Lakes. Granted, but Lake Victoria is as large as Lake Superior, Tanganyika is as big as the Baikal Sea, Nyasa twice as big as Lake Ontario.

AFRICA 435

Africa has no mountains, in a manner of speaking. But Kilima Njaro is 5000 feet higher than Mount Whitney, the highest peak of the United States, excluding Alaska, and Ruwenzori, just north of the equator, is higher than Mont Blanc.

Then what is wrong with this continent: I don't know. Everything is there, but the whole arrangement seems wrong. Even the Nile, which at least flows into a sea of great commercial importance, is hampered by its many cataracts. As for the Congo and the Niger, they have no comfortable access to the sea, while the Zambesi starts where the Orange River should end, and the Orange River ends where the Zambesi should start.

Modern science may eventually make the desert bear fruit and drain the marshes. Modern science may find ways to cure the dysentery and the sleeping-sickness which have wiped out entire countrysides in the Sudan and the Congo region, as modern science has set us free from yellow fever and malaria. Modern science may turn the high central and southern plateaux into a replica of the French Provence or the Italian Riviera. But the jungle is strong and persistent, and the jungle has a start of millions of years. Let modern science relax but for a moment and the jungle and all its atrocities will be back at the white man's throat and will throtde him, and it will breathe its poisonous breath into his nostrils until he dies and is eaten by the hyenas and the ants.

Perhaps it is the lighdess tropical forest which has put its dreadful stamp upon the whole African civilization. The desert may be frightening but the shimmering dark forest is terrifying. It is so full of life that it has become lifeless. The struggle for existence must proceed quiedy lest the hunter himself become the hunted. And so day and night and night and day creation devours itself beneath the high roof of the lisdess leaves. The most harmlesslooking insect has the most deadly sting. The most beautiful flower carries its secret burden of poison. Every horn and hoof and beak and tooth is against every other horn and hoof and beak and tooth. The pulse-beat of existence is accompanied by the crunching of bones and the tearing asunder of soft brown skins. I have tried to talk of these things with Africans. They laughed at me. Such was life. Life was either stark poverty or overwhelming abundance. There was no golden mean. One either froze or one roasted. One either drank coffee from golden cups with an Arab merchant in Mogador or one took a pot-shot at an old Hottentot woman. She was no good anyway. For this land of contrasts seems to do dreadful things to people. It warps their vision. It kills their susceptibilities to the finer things of life. The ceaseless carnage of the veldt and forest gets into their blood. And a quiet little mousy official, fresh from the stiff respectability of a slumbering Belgian village, has had women flogged to death because they failed to bring an extra pound of rubber; and dien has quiedy smoked his after-dinner cigar while the insects devoured some poor black devil, mutilated because he was in arrears with his ivory.

I am trying very hard not to be unfair. Other continents, too, have gready contributed to the sum total of human cruelty and malevolence. But gender forms walk across the countryside. Jesus preaches, Confucius teaches, Buddha implores, Mohammed sternly points to his harsh virtues. Africa alone has borne us no prophet. Other countries have been greedy and selfish, but at times the spirit has conquered the flesh and they have gone forth upon some mighty pilgrimage, the purpose of which lay hidden far beyond the gates of Heaven.

The only sound of marching feet across the African desert and through the shrubs is that of flint-eyed Arabs in search of dieir human prey, of Dahomeyan Amazons, ready to pounce upon a sleeping village and steal the children of their neighbours to sell them into foreign slavery. In other parts of the world women ever since the beginning of time have tried to make themselves desirable in the eyes of their men that they might attract them and gain their favour. In Africa alone women have deliberately made themselves hideous that they might repel all those who should meet them unaware.

## Chapter XLVl

## AMERICA, THE MOST FORTUNATE OF ALL

1 HE American continent is the most obliging continent of all. I am speaking, of course, of America as a purely geographical unit, not as an economic factor in the development of industry nor as a political laboratory for experiments in divers new forms of government. But from a geographical point of view America is almost everything that possibly could be desired.

It is the only continent on the western hemisphere and therefore has no immediate competitors as Africa, Asia, and Europe have. It is situated between the two largest oceans of the world, and it was setded by white men during a period when the Adantic had just become an important centre of civilization.

It reaches almost from the North Pole to the South Pole, and therefore enjoys every sort of climate. Some of the part which is crossed by the equator is also the highest, and therefore enjoys a temperature which makes it fit for human habitation.

Its deserts are relatively small. It has been blessed with wide plains which are situated in the moderate zone and which are therefore predestined to become the world's granaries.

It has a coasdine which is neither too simple nor too complicated, and which is therefore eminendy fitted for the establishment of deep-sea harbours.

As its chief mountain-ranges run from north to south, its fauna and flora could freely escape the advance of the glaciers of the ice period, and had a better chance to survive than those of Europe.

More than almost any other continent it is blessed with coal and iron and oil and copper and those other raw materials which the machine age needs in ever increasing quantities.

It was practically uninhabited when the white man arrived

(there were only 10,000,000 Indians on the whole continent) and there was therefore no teeming native population to prevent the invaders from doing whatever they pleased to do, or to interfere seriously with the development of the country according to the white man's plans. As a result America has no serious race-problem except the unfortunate ones of its own making.

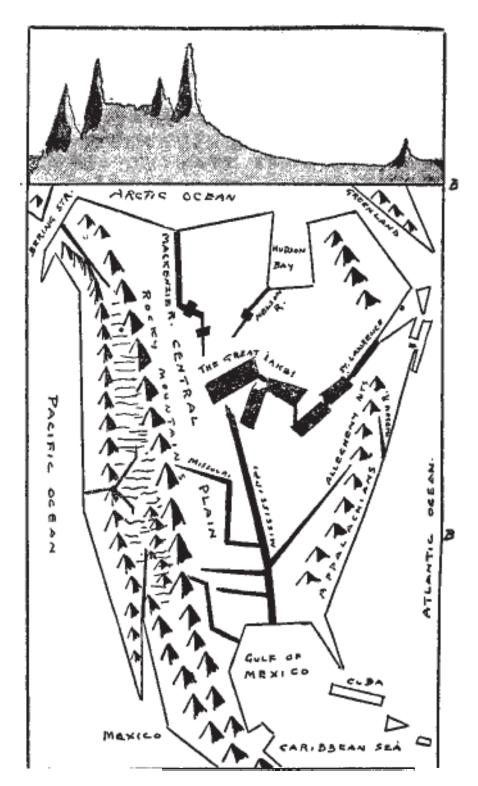
The tremendous economic opportunities of the new and empty continent attracted the most energetic elements from every other nation, and together these were able to develop a mixed race of their own which has adapted itself to its novel and unusual but very simple geographical background in a remarkably short space of time.

And finally, and perhaps most important of all, the people who inhabit that continent to-day have no history of their own that is for ever dragging them back to a past that will never come back. Unencumbered by that unfortunate luggage (which everywhere else has proved itself to be more of a nuisance than a blessing) they can forge ahead much faster than other races which must push the ancestral wheel-barrow ahead of them wherever they go.

As for the actual geographic features of the two American continents, they are not only very simple and much more symmetrical than those of any other continents, but in their main features North and South America resemble each other so closely that we can discuss them at the same time without running any risk of confusing the reader.

Both North and South America resemble triangles, with the sole difference that the South American triangle is situated a little farther towards the east than the northern triangle, which undoubtedly accounts for the fact that South America was discovered long before North America, and was already fairly well known while most of North America still bore the legend of *Terra incognita*.

Both the western sides of the triangles of North and South America consist of a mountain ridge which runs sharply from the north to the south and which occupies approximately one-third of the surface, while the other two-thirds in the east consists of a wide plain, separated from the ocean (in both cases) by two



NORTH AMERICA

shorter mountain-ranges, the hills of Labrador and the Appalachians in North America and the mountains of Guiana and the Brazilian highlands in South America.

In the matter of their rivers, too, the two continents behave similarly. A few of the less important ones run northward, while the St Lawrence and the Amazon run almost parallel with each other, and the Parana and the Paraguay imitate the Mississippi and the Missouri by meeting each other half-way and then running the rest of their course at right angles with the St Lawrence and the Amazon respectively.


As for Central America, the narrow strip of land which runs from east to west, geologically speaking it is really a part of the northern continent. Then suddenly, in Nicaragua, the landscape and the fauna and flora begin to change, and it becomes part of the southern continent. The rest of Central America consists of high mountains, which is one of the reasons why Mexico, although as near die equator as the Sahara, is a densely populated country with an excellent climate.

South America, of course, is much nearer to the equator than North America, and the Amazon practically follows the line of the equator in the course of its magnificent career from the Andes to the Atlantic. But speaking in very general terms (as I am now doing) here we have a magnificent case wherewith to study die influence of the geographical surroundings upon Man and of Man upon his geographical surroundings.

Nature built herself two large States and finished them both in practically the same way. A main entrance on the right, a high wall on the left, and a large open space in the middle provided with a richly-stored larder. Then she gave the northern stage to a company of Germanic strolling actors, who thus far had played the smaller theatres in the provincial towns, a troupe of humble origin, accustomed to long hours and the plain *roles* of butchers and bakers and candlestick makers. But the southern stage she rented out to noble old tragedians of the best Mediterranean school, who were accustomed to perform only in the presence of royalty, and each one of whom could handle a sword or a rapier with a grace entirely unknown to their northern colleagues,

whose arms were stiff from the handling of spade and axe, whose backs were permanently bent by their ceaseless struggle with an unyielding soil.

Then she raised the curtain on both stages at almost exactly the same moment and bade the world come in and watch the entertainment. And behold, ere the first act was half over, neither stage looked quite the same as it had done when the opening



THE SEQUOIA AS HISTORICAL CONTEMPORARY

lines were spoken. And when the second act began, such a change was noticeable among the ladies and gendemen and the children of the cast that the audience gasped and whispered, "Can such things be?"

The vessels of the old Vikings looked very picturesque, but they were exceedingly clumsy craft when it came to the actual business of sailing them across a choppy sea. As a result those hardy Norsemen were continually blown out of their normal course, for they had neither compass nor log, and their sailing rig was as clumsy as that of those Egyptian ships which you may still admire on a roll of papyrus painted in die valley of the Nile three thousand years ago.

Now if you will kindly look at the map of the Gulf Stream (there are several in this book) you will see that the Gulf Stream, after having crossed die ocean from Africa to America, re-crosses the northern part of the Atlantic from the south-west to the northeast in a leisurely fashion, bestows its blessings upon die coast of Norway, visits the Arctic Ocean, and then decides to go home by way of Iceland and Greenland, where it changes its name and its temperature, to travel southward once more, first as the Greenland current and next as the Labrador current, that accursed stream which sprinkles chunks of Greenland's azure glaciers all over the northern part of the Adantic.

The Norsemen, sailing by God and by guess, as my own ancestors used to call this procedure, had reached Iceland as early as the ninth century. Once, however, regular communications had been established between Iceland and Europe, the discovery of Greenland and America became inevitable. Just as a Chinese or Japanese junk, blown out of its course, must inevitably reach the shores of British Columbia or California, being carried thither by the Kuro Siwo, the Gulf Stream of the Pacific, so a Norseman, bound from Trondhjem to Iceland and being prevented by fog from locating his place of destination (and even to-day, with all the instruments in the world, a fog is a terrible thing), would sooner or later find himself on the east coast of Greenland, or, if the fog continued and his luck held out, on the very coasts of the great land-barrier to the east which those early visitors called Vineland, because it raised a kind of grape from which they could make an excellent sort of wine.

Now it is well to remember that there have been a great many discoveries made of which the world at large never heard. The average skipper has an instinctive fear of making a fool of himself before his friends by telling them a yarn which none of them will believe anyway, and which afterwards may prove to have been the result of a hallucination, or of low clouds mistaken for


a mountain-range, or a strip of sunlight, maybe, interpreted as a flat coast. Australia was undoubtedly seen from the distance by a number of French and Spanish sailors long before Abel Tasman set foot on shore. The Azores and Canary Islands were discovered and forgotten and re-discovered so often that our school books have a hard time trying to find out just exacTLy when they should be first mentioned among the world's great discoveries. French



GREENLAND

fishermen had undoubtedly found their way to the Grand Banks of Newfoundland centuries before the days of Columbus. But they merely told their neighbours that the fishing was good and let it go at that. Fish interested them. Another piece of land was just another piece of land. There was enough land in Brittany for everybody. Why worry about something that lay so far away from home?

As in everything I have ever written, I have steadfastly defended the doctrine that humanity comes before nationality. I shall not lose myself in acrimonious disputes concerning the desirability of celebrating Columbus Day or Leif Day or a day in honour of some French sailor who eventually may be dug out of the archives of Normandy. Suffice it to say that we have evidence that the Norsemen visited America during the first ten years of the eleventh century, and that a small group of sailors, preponderantly Spanish but with certain foreign admixtures, and more or less obeying the commands of an Italian captain, visited those shores during the last ten years of the fifteenth century, and that



NEWFOUNDLAND

when they arrived there they found that they could not possibly be the original discoverers because the country was already inhabited by people who were of unmistakable Asiatic origin, wherefore, if the honour of 'having been there first' must go to any specific group of people, the Mongolians are obviously entided to all future commemorative tablets.

There are memorials to the Unknown Soldier. Another and slighdy larger pile of marble erected to the Unknown Discoverer would not be out of place in America. But as the relatives of that poor man are now forbidden by law to set foot on the continent, I fear me that nothing will come of this suggestion.

Concerning the descendants of those first intrepid explorers who undoubtedly hailed from the Far East, we know a great deal, but the one thing that would really interest us will probably remain a mystery until the end of time. And that one thing is this —how did the people of Asia actually reach the American continent? Did they sail across the narrow northern part of the Pacific Ocean, or did they walk across the ice of the Bering Strait, or did they come at a time when America and Asia were still connected by a narrow bridge of land? Well, we just don't happen to know. Nor can I see that it matters very much. When the white man reached these distant shores he came in contact with a race which, except in a few isolated spots, had barely passed out of the late Stone Age, and which had not yet reached that stage of development when the wheel was used to relieve the human back of its manifold burdens, or when the domesticated animals had set their owners free from the everlasting drudgery of gaining a meagre daily livelihood by means of hunting and fishing. Even with his bows and arrows the copper-coloured man was no match for the white man, who was able to kill his enemies at a distance by means of a gun.

The red man, reduced from the rank of a host to that of a guest, will continue to exist for a few centuries longer. Then he will be completely absorbed by his former enemies and will only survive as a vague historical memory. That is too bad, for the red man had many very excellent qualities, both of body and mind.

But that is THe way things happen, and I don't see what we can do about it.

And now let us for the last time look at a map.


From the Bering Strait to the Isthmus of Panama the west coast of America is protected against the Pacific Ocean by a barrier of high mountains. This barrier is not everywhere of the same width, and parts of it consist of parallel ridges, all of which, however, run in the same direction, that is to say, from north to south.

In Alaska this mpuntain-chain is clearly a continuation of the mountains of eastern Asia. It is divided into two sections by the wide basin of the Yukon river, the main river of this northern territory, which was part of the Russian Empire until 1867, when the United States acquired 590,000 square miles of wilderness in consideration of 7,000,000 American dollars.

The reason Russia was satisfied with so little was probably due to her ignorance about the country's potential riches. Seven million dollars for a few fishing villages and a chaos of snow-covered mountains seemed quite a good bargain at that time. But in 1896 gold was discovered in die Klondyke, and Alaska got on the map, as the popular saying has it. The trip of a thousand miles from Vancouver to Juneau and then *via* Skagway and the Chilkoot and Chilkat passes to Dawson, the centre of the Klondyke territory (carrying one's pack on one's own back, as animals were very expensive and could hardly wade through the dense snow at the elevation of 3500 feet just south of the Polar Circle), was about as inconvenient as any trip ever undertaken by mankind in search of material wealth. But a pot of gold at the end of the trail awaited the early arrivals, and on such occasions every man is always certain that he will be the first on the spot.

Since then, however, it has been found that Alaska is not merely a gold land (as well as the country most densely covered by glaciers) but that it also has a great deal of copper and silver and coal, besides being an ideal country for fur-trapping and fishing. As a result the revenue derived from it during the first forty years of its existence as an American territory has been twenty times as large as the original cost.

Just south of Alaska the mountain-range gets split into two parts, of which the eastern branch, the Rockies, turn farther inland, while the western branch continues to run exacdy parallel with the ocean. But while the Rockies never change their name until they lose themselves among the highlands of Mexico, the mountains of the Pacific slope, after they have bidden farewell to Mount McKinley, the highest'mountain of the Alaska range and the highest peak on the whole North American continent (20,300 feet), are known by quite a number of different names. In Canada they are called the St Elias Range and the Coast Range. But after they have passed Vancouver Island (a rocky island cut




THE THREE DISCOVERIES OF AMERICA

off from the mainland by Johnstone Strait and the Strait of Georgia) they are divided into two parts, of which the western half is still called the Coast Range while the eastern hills are known as the Cascades in Washington and Oregon and the Sierra Nevada in California. The wide open space between the two is the valley of the Sacramento river and the San Joaquin river, which meet in the middle just before they run into San Francisco bay, one of the widest and deepest and best-sheltered harbours of the world, which connects with the Pacific Ocean by means of the famous Golden Gate.


When the advance guard of the Spanish pioneers reached the valley it was entirely uncultivated. To-day, by means of irrigation, it has been turned into the fruit garden of the world, where apples and peaches and plums and oranges and apricots grow and prosper in exchange for a very reasonable expenditure of labour.

This valley proved to be a veritable godsend to California, for when the great gold rush of the forties of the last century had come to an end, the miners and their followers discovered that THey could hope to make quite a comfortable living by merely changing their profession and by becoming fruit farmers instead of prospectors. In Alaska and in Australia, once the veins of gold had been exhausted, there was no possible chance of feeding the multitudes, and they disappeared as fast as they had come, leaving behind them their empty towns and villages and tin cans. But California, instead of being impoverished by its golden treasures, as most gold-providing countries have been, was actually enriched by them, and the fact should be noted as unique in the history of mankind.

When it was shown that deep down below the soil there lay vast reservoirs of oil, the future of the State was entirely assured. It is true that the entire region is a bit shaky, and that the deep incision of the Gulf of California may cause an occasional shifting of the different layers of rock which are apt to be dangerous (specially when followed by fire), but earthquakes are only temporary inconveniences, while sunshine and an agreeable and even climate are permanent blessings. California has only started upon



THE DESERT



THE ZAMBESI FALLS



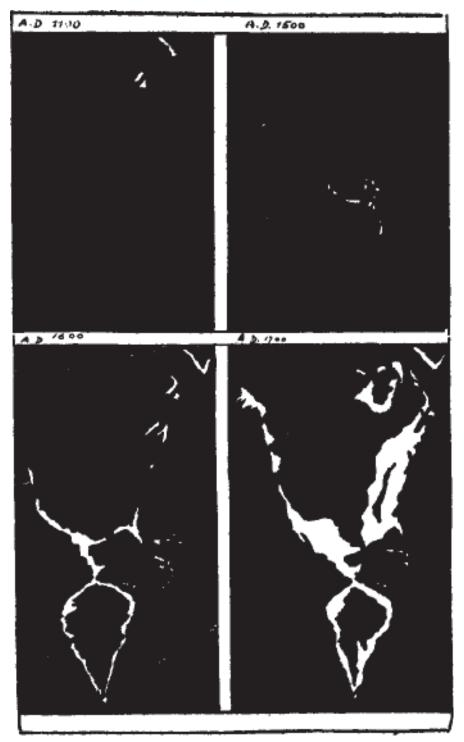
WASTE: THE DESERTED MINE

its career as one of the most densely populated spots of the entire northern continent.

Between the Sierra Nevada and the actual range of the Rockies lies an enormous valley consisting of three parts. In the north lies the Columbia plateau which sends the Snake river and the Columbia river to the Pacific, and in the south it is bordered by the Wasatch mountains and the Colorado plateau through which the Colorado river has dug its famous canyon. Between these two plateaux lies the depression known as the Great Basin, which the Mormons chose as their permanent place of residence after they had been forced to flee from the eastern part of the United States and which, in spite of its lack of moisture (the Great Salt Lake is full of water, but it is much saltier than the ocean), they have in less than a single century been able to turn into a most profitable venture.

That this entire region is of a highly volcanic nature and that it must have been shaken about considerably is shown by the fact that from the bottom of the Death Valley, which is 276 feet below the surface of the ocean, one can see the top of that Mount Whitney which, as I have said, is the highest peak (14,496 feet) of the United States, excluding Alaska.

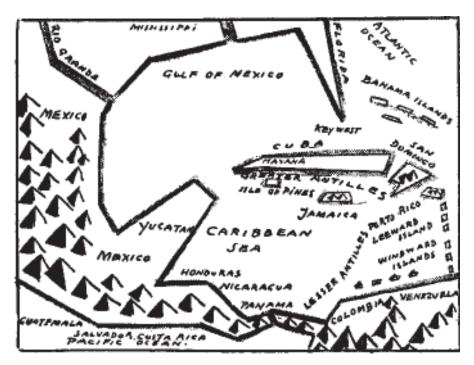
To the east of the Rockies lies that tremendous plain which on the north is bounded by the Arctic Ocean, on the south by the Gulf of Mexico, and on the east by the Laurentian highlands of Labrador and the Appalachians of the United States. That part of the world alone could, if brought under proper cultivation, feed the entire population of our globe. The so-called Great Plains (where the Rockies gradually slope off into the flat country) and the Central Plains, through which the Mississippi and the Missouri and the Ohio and the Arkansas and the Red rivers flow to the Gulf of Mexico, are one vast granary. The northern part is less well favoured because here the rivers, the Mackenzie and the Athabasca and the Saskatchewan and the Albany river, all lose themselves either in the Arctic Ocean or in Hudson Bay and are therefore only of local importance, being frozen lip for the greater part of each year. But the Missouri, which rises near the Yellowstone Park in Montana, and the



HOW AMERICA DAWNED UPON EUROPE

Mississippi (together with the Missouri the longest river in the world), which takes its origin on the divide between Lake Winnipeg in Canada and Lake Superior, are navigable almost all the way from their sources to their deltas and pass through a region that in centuries to come will resemble eastern China in its density of population.

The other lakes of this slightly elevated region, which is the




THE CARIBBEAN

divide between Hudson Bay (or the Arctic Ocean), the Atlantic, and the Gulf of Mexico, are Lake Michigan, Lake Huron, Lake Erie, and Lake Ontario. The latter two are connected by a short river which is unnavigable on account of a waterfall called Niagara (Niagara is wider than the Victoria Falls of the Zambesi river but only half as high, while Yosemite Creek beats them both with a sheer drop of 1430 feet over a precipice which is 2600 feet high), and they are therefore connected by a canal, the Wclland canal. The Huron lake and Lake Superior are also connected by a canal, the Sault Ste Marie canal, which has more

tonnage pass through its locks than the Panama canal and the Suez canal and the Kiel canal put together.

The waters of these lakes then pass into the Atlantic Ocean through the St Lawrence river, emptying into St Lawrence Bay, which is a sort of inland sea situated between the Canadian mountains in the west, the island of Newfoundland in the east (it was 'New' when John Cabot, the Genoese seafarer, found it in 1497 and in 1500 when it got its first Portuguese governor-general) and



IF THE CARIBBEAN SHOULD RUN DRY

Cape Breton Island and Nova Scotia and New Brunswick in the south. The name of the Cabot strait, separating Newfoundland from Cape Breton Island, bears witness to the fact that this region was first visited by an Italian.

As the northern part of Canada, the so-called North-Western Territory, is too cold to be entirely suited to the white man's occupation, we rarely hear of it except in connexion with its picturesque local police force. It is a land of lakes, and most of it used to belong to the Hudson's Bay Company. This company was founded in 1670, exacdy fifty-nine years after Henry Hudson, the discoverer of the bay that bears his name, had been murdered

there by his mutinous sailors. The "adventurers of England" who organized the company lived up to their name but without much discrimination. Had they been given another half-century they would have killed off all the live stock of the lakes and forests (even during the breeding season the slaughter of fiir-bearing animals did not cease) and the Indians, most liberally supplied with the fire-water, would have exterminated themselves completely by way of the gin bottle. Wherefore Queen Victoria intervened, annexed most of the Company's sovereign territory to her Majesty's dominions in Canada and left the Hudson's Bay Company behind as an historical curiosity which still (though greatly diminished in size) continues to do business in the same region (262 consecutive years under the same management—no mean record, if you please, for any business house!) but no longer on the old, irresponsible scale of former times.

The Labrador peninsula between Hudson Bay and the St Lawrence is too near the cold currents that come from Greenland's icy shores to be of value to anybody. But the Dominion of Canada is only at the threshold of its enormous future, and to-day suffers chiefly from a very serious lack of population.

Politically Canada is one of the most interesting remains of a former dream of empire. We are apt sometimes to forget that when George Washington was born the North American continent belonged for the greater part to France and to Spain, and that the English colonies along the coast of the Atlantic were only a small Anglo-Saxon enclave surrounded entirely by hostile nations. As early as 1608 the French had established themselves at the mouth of the St Lawrence. Then they had turned their attention to the interior, first of all travelling due west until Champlain reached Lake Huron. They explored the entire region of the Great Lakes, Marquette and Joliet found the upper part of the Mississippi, and La Salle in 1682 descended the river to the sea and took possession of its entire valley, which he called Louisiana after Louis XIV. By the end of the seventeenth century the French were laying claim to all the land as far as the Rocky Mountains, beyond which the territories of his Most

Catholic Majesty of Spain were supposed to begin. The Alleghenies, which were a real barrier in those days, separated this enormous French colonial empire from the English and the Dutch possessions along the Atlantic seaboard and from Florida, which was another colony of Spain.


If Louis XIV and Louis XV had known a little more geography —indeed, if a map had ever meant something more important to these artistic monarchs than a colour scheme that could be worked out very nicely in a new Gobelin—the people of New England and Virginia would now probably speak French, and the whole of North America would be administered from Paris, But those who decided the destinies of Europe did not realize what the New World meant. As a result of their indifference, Canada became English, Quebec and Montreal ceased to be French cities, and a few generations later New Orleans and the whole of the Far West were sold to the Republic that had been recently founded by a few rebellious little English provinces along the Adantic seaboard. And even the Great Napoleon thought that he had done a clever stroke of business when he looked at the stack of American golden dollars which he had got in exchange for what is now the richest part of the United States.

In 1819 Florida was added to these newly acquired domains, and in 1848 Texas and New Mexico and Arizona and California and Nevada and Utah were taken away from Mexico; and less than a hundred years after it had seemed certain that the northern half of the continent was to be a hinterland of two Latin powers, it had completely changed hands and had become an extension of the great north European plain.

As for the subsequent economic development of those heterogeneous parts which the chances of war, but above all things the indifference and lack of foresight of the original owners, had so suddenly and unexpectedly thrown together, it took on such proportions as the world had never seen. As soon as the first railways had been constructed and the first steamers had been built, hundreds of thousands of immigrants followed the water routes to the Great Lakes or crossed the Alleghenics to take their share of the Great Plains and make them ready for human habitation

and cultivate that wheat which was to make Chicago the most important grain centre of the world.

When the triangle between the Great Lakes, the Alleghenies, and the foothills of the Rockies was found to contain coal and oil and iron and copper in unprecedented quantities, this region became the great factory area of the new commonwealth, with cities like Pittsburgh and Cincinnati and St Louis and Cleveland



THE FIRST RAILWAY TRACK


and Detroit and Buffalo attracting labourers frOm all over the world to assist the earlier arrivals in exploiting these hidden treasures. And as these towns needed harbours from which to export their steel and iron and their oil and their motor cars, the old colonial settlements of the Atantic seaboard, New York and Boston and Philadelphia and Baltimore, achieved positions of eminence which they had never enjoyed before.

Meanwhile the southern States, at last emerging from the dark days of the reconstruction period (infinitely more disastrous than the Civil War itself had been), were scraping together enough money to begin cultivating their cotton crops without the assistance of slave labour. Galveston and Savannah and New Orleans returned to life. The railways and telegraph lines and telephone wires turned the whole country into one enormous farm and factory. Sixty million Europeans crossed the ocean in less than half a century and joined the earlier arrivals in planning and building and making and selling, and such a workshop as they set up the world had never seen before. But neither had Nature ever given a nation such unlimited opportunities as America enjoyed—a gigantic plain with an excellent climate and an excellent soil, protected on both sides by convenient mountain-ranges and practically uninhabited—almost inexhaustible resources—handy waterways to which history had added an almost more important gift, one nation and one language and no past.

What these advantages really mean to a nation we realize as soon as we go a little further down south and reach Mexico and Central America. Mexico, with the exception of the peninsula of Yucatan, where the ancient Mayans lived, is a mountainous region which slowly increases in height from the Rio Grande towards the south until in the Plateau of Sierra Madre and that of Anahuac it reaches peaks of sixteen and seventeen thousand feet. Most of these higher mountains like Popocateped (17,881 feet) and Orizaba (18,206) and Ixtaccihuad (16,960) are of volcanic origin, but Colima (13,092) is the only active volcano as I write.

On the Pacific side the Sierra Madre rises sharply from the coast; but on the Atlantic side the mountains slope down more gradually, and since the European invaders came from the east it was easy enough for them to find their way to the interior. The advance guard arrived during the first years of the sixteenth century. That was the time of Spain's great disappointment, because the new discoveries of that damnable Genoese had proved to be a flop, a howling failure, no gold, no silver, naked savages who lay down and died when you tried to make them work, and endless mosquitoes.

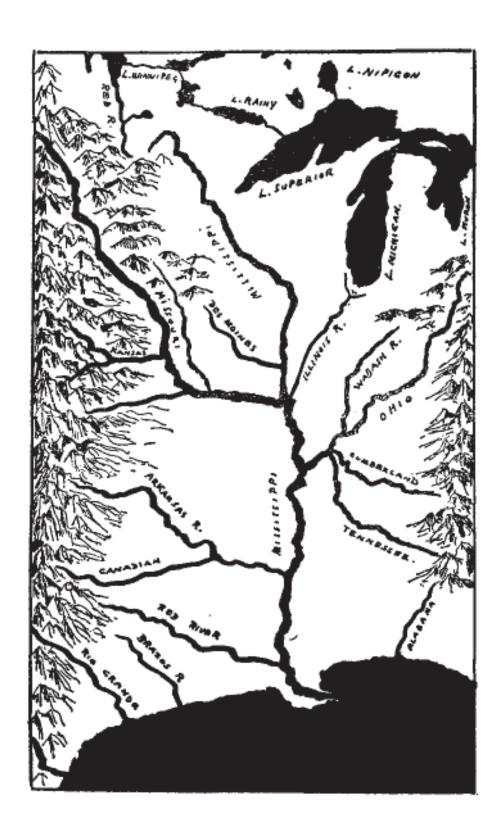
Then rumour began to spread that beyond the mountains of the adjacent mainland there lived an emperor of a people called the Aztecs, who dwelt in golden castles and slept in golden beds and ate from golden plates, Ferdinand Cortez and his three hundred adventurers landed in Mexico in 1519. With the help of one dozen cannon and thirteen blunderbusses he conquered the whole realm of poor Montezuma, who was strangled to death ere he could witness the complete annihilation of what only a short time before had been a nation not much less efficiently admini-



YOSEMITE

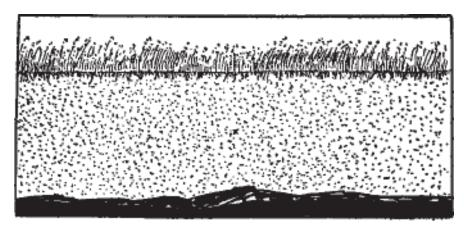
stered than the realm of the Habsburg monarch in whose name he was murdered.

After that and for almost 300 years, until 1810 to be exact, Mexico remained a Spanish colony and was treated as such. Several of her native products were no longer allowed to be cultivated for fear that they might compete with the less acceptable products of the mother country. And most of the wealth which the soil produced disappeared into the pockets of a few rich landowners, or was set apart for the use of those religious establishments



which even to-day are fighting to retain their hold upon the common lands.

Then, during the middle of last century, shortly after the grotesque adventure of poor Austrian Maximilian, who had hoped to become Montezuma's successor with the help of the French, it was discovered that Mexico was not only a very rich agricultural country but that her soil contained as much or perhaps more iron and oil deposits than the United States. Thereupon the 15,000,000 Mexicans, of whom nearly 40% were still of pure Indian stock,



THE SOIL OF THE PLAINS

were almost as badly off as they had been when Cortez first visited them. For now the big banking interests took a hand in their internal affairs and arranged for revolutions, which were then answered by counter-revolutions on the part of the natives, until the record of a hundred years (it averages twenty revolutions per year) was broken just before the Great War, and it seemed that the whole country would dissolve into murder and bloodshed. Fortunately during the Great War, when the big financial interests were otherwise occupied (that war cost a great deal of money), Mexico had a breathing space, and to-day a few strong men are trying to undo the harm of three centuries of neglect and sickness and ignorance, and apparendy with success, for Vera Cruz and Tampico (the two harbours on the Gulf) are reporting larger and larger export figures. For half a dozen years Washington and Mexico City have not merely been on speaking terms, but have actually spoken to each other almost politely, and with a smile.

The isthmus of central America which connects the two continents is exceedingly fertile, produces coffee, bananas, sugar, and whatever else foreign capital is willing to plant there; but the climate is hard on the white man, and the black man is not particularly interested in working for the white man, and the volcanoes, which abound in this region, are hard on both the blacks and the whites.


To most people Guatemala (unless they collect postage stamps), Honduras, Nicaragua, and Costa Rica are merely romantic names, for this one rule holds good all over the world: "the emptier the country's national treasury, the more elaborate its stamps." But the next country, the Republic of Panama, is of great importance, especially to the United States.

That this isthmus was only a very narrow strip of land had already been known to the Spaniards after Balboa from his peak in Darien had contemplated both oceans at one and the same moment. And as early as 1551 the Spaniards were playing with the idea of digging a canal of their own. Since then every generation was to hear of new plans. Every man of any importance in the realm of science favoured the world with at least one set of blue-prints showing how the puzzle could be best solved. But digging a canal through almost thirty miles of hard rock was a serious problem until Alfred Nobel made his unfortunate invention and gave us that dynamite with which he expected to remove tree-stumps and boulders from a farmer's field but which he never intended to be used for the more common purpose of killing one's neighbours.

Then came the California gold rush when thousands of people hastened to Panama so as not to be obliged to make the long detour *via* Cape Horn; and for them the trans-isthmus railway was built in 1855. Fifteen years later the world heard of the unexpected success of the Suez canal. Ferdinand de Lesscps, its author, now decided to try his hand at connecting the Pacific with the Atlantic. But the company he founded was scandalously mismanaged, and his engineers had made so many errors in their calculations, and his workmen died so miserably from malaria and yellow fever, that after eight years of struggle against the forces of Nature and

the less direct but even more disastrous forces of the Paris Exchange, the French company went most disreputably out of existence.

Then nothing was done for almost a dozen years, and palm trees grew out of the smokestacks of the locomotives left behind by de Lesseps, until finally in 1902 the United States Government



THE INTERIOR OF A VOLCANO AFTER THE OUTER CRUST HAS ERODED AWAY REMAINS BEHIND AS A SOLID MOUNTAIN

bought the rights of the bankrupt French concern. Thereupon Washington and the Republic of Colombia began to haggle about the price that America would eventually have to pay for a strip of land wide enough for her canal. Until Theodore Roosevelt, tired of the delay, arranged for a private little rebellion of his own in that somewhat out-of-the-way part of the world, recognized the new and independent Republic of Panama in less than twenty-four hours, and began to dig- That happened in 1903, and in 1914 the job was finished.

This changed the Caribbean Sea from an island sea to part of the

commercial highway between Europe and Asia, and it greatly increased the value of the islands which it cut off from the Atlantic Ocean. The Bahamas, which are English, and Cuba are a little too far out of the way, as is of course Bermuda, another English possession half-way between New York and Florida. But Jamaica (English) and Haiti and San Domingo (nominally independent, but ask Washington!) are in a better position to derive some benefits from the canal. So is Porto Rico and so are all the Lesser Antilles, the small islands to the east and the south, which face the Greater Antilles, Cuba, Haiti, Jamaica, and Porto Rico.

These Lesser Antilles were of much greater value to the European nations of the seventeenth century than the American mainland. For they were hot and sufficiently moist to raise sugarcane, and the slaves, once on shore, could not disappear in the jungle. To-day they still cultivate sugar and cocoa and coffee, but most of them would be deeply grateful if they could make a few extra pennies as half-way stations for ships bound from Europe to the Panama canal. In order of their appearance these are first the so-called Leeward Islands, St Thomas, Santa Cruz, St Martin, Saba, St John, St Eustatius (a small rock, chief port for smuggled supplies during the Revolution), Guadalupe, Dominica, and Martinique (very volcanic like most of the others, and almost destroyed by Mt Pelee in 1902).

The Windward Islands consist of Grenada, St Vincent, the Grenadines, and St Lucia, and are British. Blanquilla (which belongs to Venezuela), Bonaire, Curasao, and Oruba, which are Dutch, lie parallel to the coast of Venezuela. All of these islands once upon a time were part of the outer ridge of a mountain chain that connected the Guiana Range of Venezuela with the Sierra Madre of Mexico. That mountain ridge was destroyed, but the high individual tops remained behind.

From an industrial point of view none of these islands is doing too well. The abolition of slavery has destroyed their former riches, and to-day they are best known as winter resorts or coaling stations or oil-distributing centres. Only Trinidad, just off the delta of the Orinoco, retains some of her prosperity, because her volcanoes have favoured her with large asphalt deposits, worked by Hindus,


who came to take the place of the old slaves and who now form one-third of the total population.

During the war when we learned more geography and in a shorter space of time than we had ever done before (to forget most of it just as rapidly when we were no longer under any necessity of knowing where Kut-el-Amara and the Isonzo might be located) it was quite customary for the younger generation to switch from German (which soon was to be a dead language anyway) to Spanish, on the ground that there was "a great future for that language in South America." That future did not manifest itself while the actual fighting was going on. Indeed, business transactions with that vast continent suffered a very serious slump.

Afterwards we discovered the reason. All the technical details of foreign trade in Peru and Brazil and Ecuador, and whatever these other countries might be called, had thus far been entrusted to patient little German clerks who were supposed to be familiar with that sort of thing, which was most unfortunately beyond the mental reach of their employers. When South America joined the Allies (for most of them had a few German ships in their harbours and needed loans) these poor Teutonic ink-slingers had been sent to concentration camps, and the foreign correspondence of those South American commercial establishments had come to a sudden end, to be resumed as soon as peace had been declared and the Fritzes were back at their ledgers.

Gradually the truth then began to dawn upon us. Although South America is a continent of tremendous natural wealth, it is so hopelessly underpopulated and in many respects so far behind the rest of the world that at least another half-century must pass before it can be of the slightest value to any one except the few rich families \vho retain their possessions from the days of Spanish domination or who gained them afterwards in their quality of uncle or nephew to one of the quick-change South American presidents.

Now if in the present volume I devote only a few pages to South America, do not suspect me of anti-Latin feelings. On the contrary, being of northern descent myself, I am able to appreciate the many virtues of the southern races much better than they are able to do themselves. But at the outset I told you that I would try to write a 'human 'geography, being firmly convinced that the importance of any given piece of land depends entirely upon the sum total of the contributions the inhabitants of that particular territory, be it large or small, have made to the sum total of human



THE OLDEST MOUNTAINS ARE BY NO MEANS THE HIGHEST

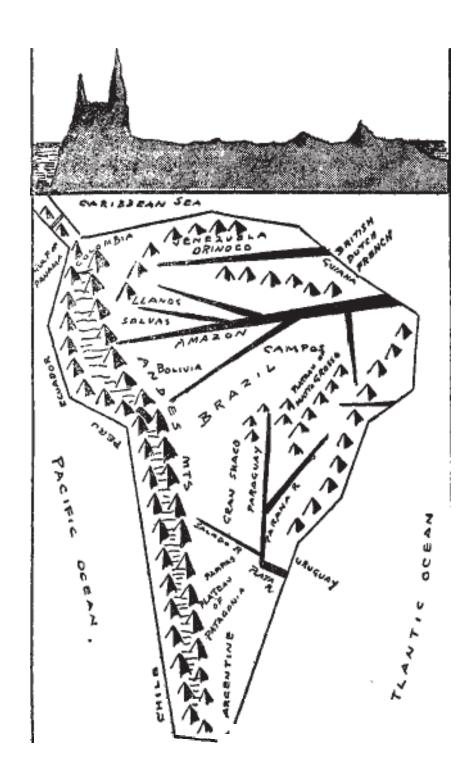
happiness in the form of science or commerce or religion or one of the arts. From that angle, alas, South America so far has been almost as barren as Mongolia. Which, I repeat, may be due to the lack of population, which in turn may be due to the fact that a great deal of South America lies just south of the equator, and that in the other parts the white man has never been able to replace the native, or is so swamped by half-breeds of different hue (mulattos, who are the descendants of whites and Negroes, Mestizos, who are the children of Indians and whites, or Zambos, who are the

offspring of Negroes and Indians) that they are never quite able to assert their political or intellectual powers.

South America has been the scene of some strange political experiments. A Brazilian empire was something quite new under the sun, and that extraordinary Jesuit free state in Paraguay (which lasted much longer than the empire on its eastern front) will probably always receive honourable mention in learned works devoted to applied Utopias. And South America produced at least one man of more than extraordinary ability, the great Bolivar, who not merely set his country free but who was directly or indirectly responsible for the successful outcome of most of the revolutionary movements of the entire continent. I do not for a moment doubt that there have been a great many other men who have loomed large in the local histories of Uruguay and Bolivia, but our planet at large has not heard of them, and I wonder seriously whether upon close acquaintanceship they would prove to be of the calibre that is necessary to elevate them to the rank of world figures. And so it will be sufficient for the purpose of this book if I present you with a brief catalogue of mountains, rivers, and states, and promise you faithfully that I will fill in the human details a thousand years hence.

The entire western coast of South America consists of a continuation of the Rockies and of the Mexican Sierra Madre, and it is known as the Cordilleras de los Andes, or the Andes for short. The Andes was the Spanish name which the conquerors had given to those irrigation canals which the Indians had built all over the slopes of their native hills. By merely destroying those canals and dams, the Spaniards were afterwards able to let many tribes starve to death, and since the Conquistadores had taken the long and dangerous trip across the ocean to get rich quick and not to found a permanent home in a new world, this was as good a way of robbing the natives of their possessions as any other.

When approaching the South Pole, the Andes break off into a number of islands of which Tierra del Fuego is the best known. Between Chile and Tierra del Fuego lies the strait which Magellan navigated with such great difficulty on the white man's first trip



SOUTH AMERICA

round the world, and which is still called after him. The southernmost point of the island is Cape Horn, so called after the native town of the man who discovered it (the littlee town of Hoorn in Holland). The Strait of Magellan is of course of great strategic



THE RAILWAY ACROSS THE ANDES

importance; hence the Falkland Islands which guard it are British territory.

The Andes, like the whole of this enormous mountain-range that runs from the Arctic to the Antarctic Circle, are volcanic. The Chimborazo in Ecuador (now extinct) is 20,702 feet high. The Aconcagua in the Argentine beats them all with 22,863 feet. While the Cotopaxi with 19,550 feet (also in Ecuador) holds the record for being the highest active volcano of the entire planet


The South American Andes resemble their North American sisters in two other respects. The high mountain ridges enclose several wide plateaux which form the natural confines for such states as Bolivia or Ecuador. Furthermore there are very few convenient passes, so that the railway between the Argentine and Chile, the only trans-Andean railway, has to climb to a height which far surpasses that of Swiss mountain passes like the St Bernard or the Gotthard ere it can bore its tunnels.

As for the mountains of the east, the Appalachians of South America, they consist of the Guiana ridge in the north and the Brazilian highlands in the east, each containing a number of independent sierras and serras of its own, and forming the remnants of a much vaster range which was gradually cut in two by the valley of the Amazon. Though not the longest river in the world the Amazon takes care of more water than any other. It literally has hundreds of branches, of which more than fifteen are as long as the Rhine, while several others, such as the Madeira and the Tapajos, are a great deal longer.

North of the Guiana mountains there is another valley, that of the Orinoco river. The Orinoco, which is actually connected with the Amazon by way of the curious Rio Negro (imagine the Ohio being part of the Mississippi and the Potomac at the same time!), is much better suited to navigation than the Amazon. For it does not have to break its way through the mountains just before it reaches the sea, as the Amazon is obliged to do, and its mouth is almost twenty miles wide, while the river itself, a terrific watercarri\*, maintains a steady depth of 300 feet for several hundred miles inland, which is of great convenience to sea-going vessels.

As for the Parana, the north-south river of South America, on the way to the sea it picks up the Paraguay and the Uruguay rivers and then becomes the Rio de la Plata on which Buenos Aires, the capital of the Argentine, is situated. Like the Orinoco, the Parana is a good inland waterway.

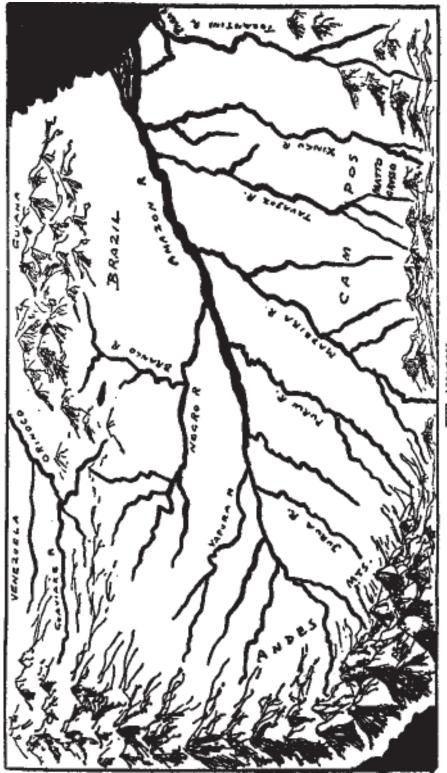
In one respect South America is much better off than most of the other continents, except Europe. It has practically no deserts. Except for northern Chile most of her country enjoys a sufficient amount of moisture, while the Amazon region and the whole of the eastern coast of Brazil are drenched by equatorial rains which make the Amazon territory much more densely and evenly wooded than that of the Congo. But as a result of its steady rainfall, the rest of the continent, especially in the southern part, which is not quite so near'the equator, is excellently suited for agriculture, and the Argentine pampas and the Orinoco llanos and the Brazilian campos are close rivals of the Great Plains of the northern continent.



THE LLANOS OF VENEZUELA

As for the countries which we find in South America to-day, few of them grew out of what we might call historical inevitability. They were the unexpected and haphazard results of successfiil revolutions rather than the products of slow growth and development. The United States of Venezuela with a population of 3,216,000 is a little too near the equator to develop a very energetic race of men. But round the lagoon of Maracaibo in the north oil has been discovered, and that has made Maracaibo the most important harbour of Venezuela, a position previously held by La Guaira, the port of Caracas, the capital, which lies rather inconveniently just behind a low mountain ridge that separates it from the sea

On the west of Venezuela lies Colombia with the capital city of



THR AMAZON

Bogota, which lies so far inland that it was a most inconvenient place to reach until the introduction of a regular aeroplane service with Barranquilla at the mouth of the Magdalena river. Colombia is fertile and has a great natural wealth, and furthermore, like the United States, it is situated on two oceans. But it will need lots of immigrants from northern Europe before it can begin to develop its natural resources.

Ecuador is also a poor country, and although the port of Guayaquil, the harbour of Quito, the capital, has done a great deal better since the opening of the Panama Canal, there is nothing to report about this nation except that it used to export a lot of quinine, and nowadays exports more cocoa than anything else.

Peru, further south along the coast of the Pacific, was the seat of a very powerful Indian State when the Spaniards first arrived in the New World. It was ruled by a caste of nobles, the Incas, or children of the sun, who elected the supreme ruler or the Inca of the whole country, who thereupon was granted despotic fights. Nevertheless and in spite of or because of their feudal character, the Peruvians had developed a much higher and much more human form of civilization than the Aztecs.

But when Pizarro reached these parts the Inca empire was more than 400 years old, and that is a long time for any particular form of government to last. There were many political parties in the land, and there was rivalry between different groups of nobles. Pizarro played one side against the other and then in 1531 conquered the whole country. He imprisoned the reigning Inca and turned the Indians into slaves. Whatever could be stolen or plundered was dragged away and sent to Spain. The ruins of the old Incas, the remnants of roads and casdes around Lake Titicaca high up in the Andes (3300 square miles of water 12,466 feet above seaJevel) and endless old bits of pottery and other bits of art show us what was lost when a capable and competent race was suddenly transformed into the indolent and miserable natives whose descendants now wander aimlessly through the streets of Cuzco, the old capital, or take part in some revolution.

Lima is the modern capital where the future fate of Peru's

treasures in silver and copper and oil is to be decided, unless the President of the Republic and his foreign banking friends have long since removed the contents of these mines and have deposited them in the vaults of the Banque de France. Such things are possible. They explain why this chapter can be so short.

Bolivia, the poor land-locked State, was not always a land-locked State, and La Paz, the capital, once upon a time had direct access to the sea. But during the famous saltpetre war of 1879-82, when Peru and Chile fought for the Arica district, Bolivia was foolish enough to side against Chile. When Chile won the war, Bolivia lost her coastal region. Bolivia is a very rich country. Among other things it is the third tin-producing country of the world, but a density of population of less than five per square mile, a total population of less than 3,000,000, and most of those Indians who remained behind when the Inca empire was destroyed—no, it will take a great deal of time to do anything with or for that unfortunate land.


The two southernmost states, Chile and the Argentine, are by far the most important of the entire continent, and their prosperity is a direct result of their geographical situation. They lie in the temperate zone. Hence they have fewer Indians (the tropics make them breed faster) and they have attracted a better class of immigrants.

Chile is richer in natural wealth than the Argentine. Arica (from where you take the train for Bolivia), Antofagasta, Iquique, and Valparaiso are the four most important harbours of the west coast of South America, just as Santiago, the capital, is the largest city of that entire region. The southern part of Chile is beginning to breed catde, which are slaughtered and frozen and sent to Europe from Punta Arenas on the Strait of Magellan.

As for the Argentine, it is the great cow country of South America. The flat territory along the Parana river, almost as large as one-third of Europe, is the richest part of the entire continent. Meat and wool and hides and butter are exported in such quantities that they have been able to affect their competitors' prices for those commodities in a most unpleasant fashion. The steady immigration of Italian labourers and farmers during the last ten years will

make the Argentine one of the greatest grain and flax producers of the western hemisphere, while the breeding of sheep on a large scale makes Patagonia one of the most dangerous competitors of Australia and New Zealand.

The capital of the Argentine is Buenos Aires, also on the Rio de la Plata, just opposite the small State of Uruguay, of which Montevideo is the capital. Uruguay has very much the same soil



IF THE STRAIT OF MAGELLAN SHOULD RUN DRY

and climate as the Argentine, and, having rid itself of the last of its Indian population, does in a small way, but very successfully, what the Argentinians are doing on such a very large scale that very often they run the risk of coming to grief through overspeculation and bad financial management.

Paraguay, the third of the Rio de la Plata States and in many ways the most favoured of them all, would now be prosperous if it had not been for the disastrous war of 1864-70, when the poor Indians, trained in military service by their former Jesuit masters (who however in 1769 had lost the country to the Spanish crown), had gone to war on behalf of a crazy man who also happened to

be their President. This poor man, having quite needlessly declared war on all his three powerful neighbours, continued the fight until five-sixths of the male population of die entire country had been killed. At the end of this period of slaughter conditions were so bad that the Paraguayans had to revert to polygamy to get their country repopulated. It will take another century, however, ere this rich little State can fully recover.

There remains one more country to be discussed—Brazil. As a colony it was badly neglected, first by the Dutch and afterwards by the Portuguese who forbade the natives and the setders to deal with anyone except a few accredited merchants in Lisbon, and who kept this entire region in a state of almost complete economic bondage until 1807, when the royal family of Portugal was forced to flee before Napoleon and moved over the Rio de Janeiro. Then the tables were turned, and for almost a dozen years the despised colony ruled the mother country. And when his Portuguese Majesty sailed for Lisbon in 1821 he left his son, Dom Pedro, behind as his representative. A year later the son proclaimed himself Emperor of an independent Brazil. And since then the Portuguese language is the only tie that binds the colony to the erstwhile mother country, for the House of Braganza, which had probably given Brazil the best government any South American State had ever enjoyed, was forced to abdicate in 1889 as the result of a military upheaval, and the last of the American emperors left for Paris and the cemetery.

Brazil, with 3,275,000 square miles of territory, and therefore as large as the United States and equal to half of the entire South American continent, is at the same time the richest of all the different countries south of the equator. It is divided into three parts—the Amazon lowlands, or the valley of the Amazon; the chastlands of the Adantic; and the highlands, where Santos is the town which provides half of the world with its daily coffee. Besides coffee Brazil grows rubber in the Para or Belem district, just south of the mouth of the Amazon, and in Manaos where the Rio Negro joins the Amazon. Then there are the tobacco and the cocoa of Bahia on the east coast, and the grazing fields of the high plateau of Matto Grosso. And finally there are the diamonds and the other

precious stones of the darkest interior, gems which are so difficult to reach that they have never been very thoroughly exploited. And the same holds true of the iron ore and the other metals which await the building of more railways.

And finally there are three little European colonies in South America, the only remnants of the old colonial possessions of the seventeenth and eighteenth centuries. They are British Guiana or Demerara; Dutch Guiana or Surinam, which the Dutch got in exchange for the New Netherlands and the city of Nieuw Amsterdam; and French Guiana or Cayenne. If the French had not chosen Cayenne as one of their penal colonies, and if we did not have an occasional scrap of unpleasant scandal coming from that lost and unhealthy swamp, we should feel tempted to forget that the Guianas existed. Which would probably be just as well, for they contribute very little to either prosperity or the sum total of happiness of the human race, and they are the living reminders of the day when the whole of South America meant but one thing to the visitor from over the seas—a rich storehouse to be plundered at will.

# Chapter XLVII

## A NEW WORLD

1 WANTED to find out how high Kilima Njaro was. After a book has been written and rewritten five or six times, rows of figures are apt to do strange things. What with copying and recopying and infinite corrections scribbled all around them, they have a way of playing hide-and-seek with themselves. One moment they are one thing. The next moment they are something else. If you have ever been snow-blind you will know what I mean.

"But," you will answer, "to find the height of one of the highest mountains can't be a really serious problem. Look it up in some reliable geography or in an encyclopedia."

That would be very simple if these blessed geographies, encyclopedias and almanacs were able to agree upon any given fact. But apparendy they are not. I have got most of the standard geographies on my desk and they are a subject of constant delight. Not that they are particularly amusing reading. Geography is not supposed to be a very amusing subject. But when it comes to doing tricks with mountain tops and oceans they are sublime. River basins and the drainage areas of inland seas stretch and shrink and shrink and stretch. The mean average temperature of any given part of the world never stays mean or average very long but makes the mercury of the different meteorological stations behave like a tape-machine during a financial panic. And the bottom of the ocean heaves and sighs like Noodle's tummy after a particularly exciting chase after a cat.

I don't want to destroy any further illusions in a world that has already lost its faith in so many things. But I come out of this struggle with 'the facts of geography' having a profound doubt about all further vital statistics. I suppose that this unfortunate diversity of opinions is the result of our incurable vice of nationalism,

Every little country must have a few figures all its own, so as to be able to manifest its sovereign independence.

But there are other problems, of which I shall enumerate a few. One half of the world measures weight and distance according to the decimal system. The other half sticks to the duodecimal system. To revaluate metres and kilometres into yards and miles accurately, not merely approximately, is no easy matter, as the gun manufacturers of the Great War learned to their intense discomfort. However, with the help of a competent mathematical assistant (I am no genius at that sort of thing) the necessary calculations can be made. But how about the proper names of countries and mountains and rivers? How should these be spelled? The Gulf of Chili-Gulf of Tjili-Gulf of Tschili-Gulf of Tshi-li—take your choice, my friends! Hindu-Kush— Hindoe-koesch—Hindu-Kutch—Hindu-Kusj—which do you prefer? But that would not be so bad if at least the different big language groups had been able to agree upon the proper way of spelling Russian or Chinese or Japanese or Spanish names. But every major tongue has at least two and sometimes three conflicting systems of transcribing these strange tongues into the native vernacular.

To add to this confusion of tongues, every tiny scrap of land that can boast of a dialect of its own now claims full and equal rights for ," the sacred language of its ancestors,' and the map of Europe that used to be fairly simple before the War has recently blossomed forth with a multicoloured linguistic flora which makes the reading of Mr Cook's old and reliable *Continental 'Railway Guide* a labour only to be compared to the efforts of Champollion while tackling Egyptian hieroglyphics.

I am not trying to formulate an alibi. What I have writ, I have writ, but please be lenient with some of my heights and depths. When eminent encyclopedias and statistical handbooks contradict themselves three or four times on three or four different pages, what is the poor amateur going to do?

I suppose in the end he will do what I did. He will call a plague upon all these learned tomes and buy himself a copy of an encyclopedia and he will say: "I am going to stick to this one book,

and if anybody wants to sue me because I have made Kilima Njaro 19,321 feet high (in the *Encyclopedia Britannica* it is 19,321; in the *Oxford Advanced Atlas*, 19,320; in the *Century Cyclopedia of Names*, 19,780; in *Chambers's Encyclopedia*, 19,680; in *Whitakers Almanack*, 19,720) I shall tell him to go and see the publishers of my encyclopedia and let him fight it out with them;'

But what I was going to say when I started upon this Kilima Njaro—Kiliman'djaro—Kilimantscharo—Kilimansjaro topic was this: I was looking for my almanac, which had inadvertently hidden itself behind a dozen atlases, and during that search I came across a pamphlet that had been sent me a short while before. It was a pamphlet devoted to the life and the work of Sir Ronald Ross. In very polite terms the author hinted that Sir Ronald, if not absolutely in want, was so far removed from affluence that we might do something about making him at least reasonably comfortable during the remainder of his days. Of course his needs were not exorbitant. Scientists rarely count their reward in shillings and pence. But having completely ruined his health in the pursuit of his studies, he could do nicely with a more convenient sort of invalid's chair.

I put the pamphlet aside and thought of Walter Reed. I have forgotten what his grateful country has done for his widow. If I remember rightly the good lady was given a' mailing frank' (such as any twelve-in-a-dozen American congressman enjoys), and of course she receives the pension that is usually paid to the widows of officers in the Medical Corps, and there is a hospitaj somewhere called after him.

Well, being in a meditative sort of mood, I looked for a volume on the history of epidemics. And then suddenly I was struck by an idea. These two men, Ross and Reed, did more for the development of this earth than hundreds of explorers whose names are familiar to every schoolboy. By discovering the cause of malaria and yellow fever and by showing us the way in which the world can be set free from those pestilential afflictions they have opened up more new territory than we shall be able to develop during the next hundred years. The million-murdering mosquito has at last

been called to a halt. Anopheles has been driven into a corner and has been forced to listen to the reading of his own death sentence.

It would be easy to add several pages to this chapter on the influence of medicine upon the geography of the world. Smallpox, beri-beri, sleeping sickness, and dozens of other ailments have had to be conquered before the greater part of our world could be made fit for man's permanent habitation. But all this is a little outside my own field, so to speak. I know too little about that subject. Nevertheless, the names of those two doctors have set me thinking and wondering.

There is a great deal of unrest in this world. When one looks at the map one finds litde bits of red appearing everywhere. Discontent is breaking out like a severe case of measles. And books by the ton are being written in an effort to diagnose the case and to suggest suitable remedies. I had never thought very much about it (an author leads such a sheltered life) until I came to write this book. Then suddenly the whole problem became so very simple, and Ross and Reed were responsible.

Day-dreaming over a map is really a very pleasant and instructive pastime. There lies Rhodesia—a whole world by itself. Cecil Rhodes killed a great many natives. But a grateful country overlooked these trifles and called a vast new province after him.


A little further northward lies the Congo with its Stanleyvilles and Leopoldvilles and the unmarked graves of coundess natives tortured to death because they were behind on their rubber quota or slow in bringing in elephant tusks.

Hudson gave his name to a bay which in turn bestowed its name upon a rich land company. America has never kept a single treaty with the Indians. What my own ancestors did unto the brown men of those far-away spice islands which they conquered three hundred years ago is usually not taught in the public schools of Holland, and it is perhaps just as well. What happened in the Putomayo region of South America is still in everybody's memory.

The crimes the different native potentates of Africa and the Arab slave-dealers committed in the silent Senegambian forests make us



DISCOVERY OF THE SOUTH POLE




THE IRRIGATION DAM

wish that Dante had reserved a special compartment in his Inferno for monsters of that particular variety.

The man-hunts with horses and dogs organized to exterminate the aborigines of Australia art rarely mentioned in the histories devoted to the early years of that distant continent.

Why go on?

I am merely repeating what everybody knows.



WE HAVE FERTILIZED FAR TOO MANY OF OUR FIELDS IN THIS WAY

But what few people seem to realize is that the Great Era of Exploitation has definitely come to an end, that the unwillingness of the victims to play that *role* any longer is causing uneasiness in many high places.

Very little is to be gained by sitting in judgment upon the Errors of the Past. It is more profitable to collect our thoughts and devise ways and means by which we shall be able to avoid future mistakes. Well, men and women like Reed and Ross show us the way.


Sentimental meditations upon the glories of a problematic Utopia will get us nowhere. To say that since we have spent dozens of centuries 'taking away' we must now spend other dozens of centuries' giving' will hardly solve the problem. Charity is as bad as brigandage. Charity is really just as unfair to the recipient as to the donor. (To set the Indian native free from the English Raj and then leave him undefended to the mercy of the Moslem mountaineers would be merely another blunder.)

Nor would it benefit the Chinese or the Javanese or the Burmese if we should suddenly pade up all our little railways and motors and flying machines and remove our telephone boxes and our petrol stations and bid them go back to the blessings of Gandhi's loin-cloth and the crocodile-gnawed sampan. The machine has come to stay. The natives have adapted their lives to fast means of transportation and communication. They have fallen into the habit of calling on the white man's doctor when the child develops diphtheria rather than sending grandmother to the voodoo priest. When they want to visit their friends, they prefer a motor-bus to a ten-hour walk across a painful track.

And a world accustomed to money and to bank-notes is not going back to the pails of honey and the spoonfuls of salt and all the other clumsy trivialities of ancient' means of barter.

For better or worse, this planet of ours has become one large, going concern, and the date over the doorway is 1933, not 933 or 33 B.C.

There is, however, a solution, and the labours of Reed and Ross show us the general direction of the road we shall have to follow. For these two men neither 'took 'nor' gave '—they 'co-operated.' They could never have done what they did without the assistance of thousands of others. Neither did they stamp out malaria and yellow fever for the exclusive benefit of the black man or the white man or the yellow man. Without regard to colour or creed they bestowed their blessings upon the whole of humanity. When Goethals and Dr Gorgas dug the Panama Canal (Goethals drew the blue-prints and Gorgas gave him the man-power with which to translate his drawings into cubic feet of excavated rock) they were not thinking of either the Pacific or the Adantic alone, nor



WHAT IS THE ANSWER?

of America alone, but of the world as a whole. When Marconi invented his wireless he did not stipulate, "Only Italian ships must be allowed to use the radio in case of disaster." The Zanzibar tramp was benefited as much as the fastest trans-Atlantic greyhound.

You probably see what I am driving at.

No, I am not going to suggest the formation of a new society. That is not necessary. The problem will take care of itself. If it does not, there won't be any problem in a couple of centuries because there won't be any people left to worry about it.

We no longer live in a world the future of which we can leave to itself. That policy went out when steam and electricity came in and when Patagonia and Lapland, Boston and Hankow became neighbours, able to confer with each other in less than two minutes. We are no longer manufacturing articles for ourselves alone or cultivating grain for our own village. Japan can make our matches cheaper than we can hope to do, and the Argentine can grow enough wheat to keep the whole of Germany from starving and at much smaller cost.

We can no longer offer the Chinese Coolie or the Rand Kaffir one-twentieth of the wages we would pay a white man, because, among other reasons, Moscow has a broadcasting station that carries very far and a staff of polygot announcers who inform the black and the yellow man that he is being cheated out of something that really belongs to him.

We are no longer able to plunder and filch and rob as heartily as our fathers did, because—well, if you really want to know—because our conscience won't let us, or, if we ourselves should have happened to be born without that spiritual compass, because the collective conscience of mankind has at last reached the point where it is beginning to get a first flickering suspicion that honesty and common decency are as inevitable in international affairs as they are in those of private citizens.

No, I am not going to preach a sermon, I am not going to send you home with a' message.' But if you have read thus far I would like to ask you to sit quite still for half an hour and draw your own conclusions.

Thus far we have always lived as if we were a sort of accident—as if our stay on this planet were only a matter of years, or at best of centuries. We have behaved with the indecent greed of passengers on a New Zealand train who know that they will only have ten minutes for the three-course dinner to be served at the next halting-place.

Gradually we are beginning to realize that we not only have been here quite a long time but that we are going to stay here almost indefinitely. Why the hurry and why the rush? When you move to a town where you expect to spend the rest of your days, you plan for the future. So do your neighbours, the butchers and bakers and grocers and the doctors and undertakers. If they didn't the whole place would be in such hopeless disorder that it would be uninhabitable before a week had passed.

When you come to think of it, is there really such a very great difference between the world at large and your own town or village? If there is any difference, it is one of quantity rather than quality. And that is all!

You will say that I have wandered all over the place, from Kilima Njaro by way of Dr Reed and Dr Ross to planetary-planning for the future.

"But what," as Alice might have asked, "is the use of a Geography without a little travelling?"

# A FEW FACTS

Area of the earth	196,950,000 sq. m.	Area o	f Continents
" land	57,510,000 ,,	Asia	17,000,000 sq. m
" " water	139,440,000 ,,	Africa	11,500,000 ,,
,		North America	8,000,000 ,,
Area of	<sup>c</sup> Oceans	South America	6,800,000 ,,
Pacific	68,634,000 sq. m.	Europe	3,750,000 ,,
Atlantic	41,321,000 ,,	Australia	3,000,000 ,,
Indian	29,340,000 ,,		
Equatorial	circumference of the	ne earth 24,9	902 miles
Meridiana	1 circumference of th	ne earth 24,8	360 miles
Diameter	through equator	7,9	926.5 miles
Diameter	through Poles	7,8	899.988 miles
Highest m	ountain, Mt Everest	29,	141 feet
_	ole, between Philippin	· · · · · · · · · · · · · · · · · · ·	
1	, 11		

Population of Continents

Japan

# Population of the Earth

35,410 feet

Asia	1,013,000,000	In round figures	2,000,000,000
Europe	475,000,000	-	
N. and S. America	210,000,000		
Africa	150,000,000		
Australia	6,250,000		

Highest Mountains of each Continent

## Longest Rivers

_	v		O	
Asia	Everest	29,141 ft.	Mississippi-Missouri	4,194 miles
S. America	Aconcagua	22,863 ft	Amazon	4,000 ,,
N. America	McKinley	20,300 ft.	Nile	3,600 ,,
Africa	Kilima Njaro	19,321 ft.	Yangtze	3,400 ,,
Europe	Mont Blanc	15,781 ft.	Ob	2,500 ,,

# Population of Largest Cities

# INDEX

Acre, Palestine, 180 Acropolis, the, Greece, 102, 103-104 Adam's Bridge, Palk Strait, 318 Adana, Turkey in Asia, 298 Addia Ababa, Abyssinia, 419, 428 Adelaide, Australia, 387 Aden, Arabia, 309; Gulf of, 428 Adrian IV, Pope, 233 Adrianople, Turkey, 299 Adriatic Sea, 96, 114, 117, 125, 185, 263, 264 Acgaleus, Mount, Greece, 103 Aegean Sea, 84, 85, 96, 97, 102, 265, 291, 319 Afghanistan, 291-292 Africa, 82, 84, 87, 89, 96, 395-436; geology of, 395-396; Negroes of, 396-408; population of, 396-399; early discoveries in, 399-400; slavery in, 400-408; Barbary Coast, 408; Algeria, 408-410; Morocco, 412, 414; Sahara Desert, 414; Egypt, 415-418; the Sudan, 418-425; the Mahdi rising, 425-426; Abyssinia, 427, 428; East Africa, 428-430; South Africa, 431-433; the African islands, 433-434; character of, 434-436 Agadir, Morocco, 412 Agra, India, 324 Alianbad, India, 324 Allahabad, India, 324 Allaphadi, India, 324 Alleghenics, the, 455, 456 Alps, the, 46, 53, 85, 96, 97, no, 113, T16, 118, 128, 147, 165-166, 170, 289, 290 Amazon River, 434, 440, 469, 475 Amboinese, the, 375 America, 82, 89, no, 437-476; geographical features of, 437-441; early explorations in, 441-445; Alaska, 445-446; the Rockies, 446-450; the Great Plains, 450; the lakes, 452-453; the United States, 455-457; Mexico, 457-460; the Panama Canada, 454-455; the United States, 455-457; Mexico, 457-460; the Panama Canada, 461-462; the West Indies, 463; South America, 464-476 Amherst, William Pitt, Lord, 344 Amsterdam, Holland, 209, 211, 212, 214, 431 Amu-Darya River, Turkestan, 279 Andura River, Siberia, 248, 250 Anahuac plateau, Mexico, 457 Anatolia, mountains of, Turkey, 300 Anders, the, 55, 456 Alps, the, 46, 53, 85, 96, 97, no, 113, T16, 118, 128, 147, 165-166, 170, 289, 290 Amazon River, 434, 440, 469, 475 Amboinese, the, 37 America, 82, 89, no, 437-476; geographical features of, 437-441; early explorations in, 441-445; Alaska, 455-45; the Worth-Western Territory, 453-454; the North-Western Territory, 453-454; the North-Western Territory, 453-454; the North-We
--

### 490 THE HOME OF MANKIND

Angora, Turkey, 300, 301 Ani, Transcaucasia, 296 Annam, Indo-China, 329, 346 Antananarivo, Madagascar, 433 Anti-Lebanon Mountains, Syria, 303 Antilles, the Greater and Lesser, West Indies, 463 Antioch, Syria, 298 Antofagasta, Chile, 473 Antwerp, Belgium, 157, 160 Apennine Mountains, Italy, 108, 112, 118, 124, 125, 147 Apia, Samoa, 394 Appalachian Mountains, North America, Apulia, Italy, 124-125 Arabia, 308-312, 395 Arabian desert, 302 Arabian sea, 291, 313, 319 Arabs, 308-312, 412, 414; as slave-dealers, 405-407 Aragon, Spain, 139 Aral Sea, Central Asia, 238, 284 Ararat, Mount, Armenia, 51, 294-296 Arcadia, Greece, 104-105 Arcadians, 104-105 Archangel, Russia, 247 Arctic Ocean, 59, 81, 84, 85, 197 Ardennes, the, 157, 158 Argentine, the, 51, 469, 473~474 Arica, Chile, 473 Arizona, 455 Arkansas River, 450 Armenia, 51, 294-297 Armenians, 296-297 Arno River, Italy, 118, 119 Arpa River, Transcaucasia, 296 Artois, France, 156 Aryans, 319-321 Ascension Island, 400, 433 Asia, 82, 84, 87, 89, 96, 106, 108, in, 277-366; Asia Minor, 96, 106, 294, 297-307; discovery of, 277-280; influence on world of, 281-282; central highlands of, 283-290; Afghanistan-, 291-293; Persia, 293-294; Armenia, 294-297; Arabia, 308-312; India, 313-325; Burma, 326-327; Siam, 327-328; French Indo-China, 328-330; the Malay States, 330; China, 331-347; Manchuria, 348-352; Japan, 353-366 Asia Minor, 96, 106, 294, 297-307 Asir, Arabia, 309

Assuan, Egypt, 418 Assvria, 106 Astronomy, early conceptions of, 27, 28; influence of Church upon, 28-29 Athabasca River, Canada, 450 Athens, Greece, 101, 103-104, 105, 106 Atlantic Ocean, 52, 54, 56, 57, 84, 87, 88, 90, no, 174, 202, 230; depth of, 176 Atlas Mountains, North-west Africa, 398, 410 Atmosphere—see Air Attica, Greece, 100, 101, 102-103, 104 Auckland, New Zealand, 390 Australia, 81, 82, 84, 89, 220, 378-388; discovery of, 378-379; development of, 387-Austria, 85, 183, 184-187; history of, 184-187, 260 Avignon, France, 146 Azerbaijan, Republic of, Transcaucasia, 297 Azores, the, 369, 400, 433, 443 Azov, Russia, 247 Aztecs, 457-458, 472 BABLNBERC FAMILY, the, 185 Babylon, 302 Babylonia, 106, 282 Bagdad, 297 Bagdad railway, 297-298, 300 Bahama Islands, 463 Bahia, Brazil, 475 Baikal, Lake, Siberia, 238, 248, 283, 434 Baku, Russia, 293 Balbao, Vasco Nunez, 461 Balearic Isles, 119 Bali, island of, Dutch East Indies, 377 Balkan peninsula, 96, 266, 326 Balkans, the, mountains, 97, no, 185, 268 Balkash, Lake, Central Asia, 283 Balkh, Afghanistan, 293 Baltic Sea, 65, 66, 84, 85, 88, 92, 107, 182, 183, 207, 210, 242, 258 Baltimore, Maryland, 456 Baluchistan, Asia, 291, 292, 293 Bangkok, Siam, 327, 330

Balkh, Afghanistan, 293
Baltic Sea, 65, 66, 84, 85, 88, 9
183, 207, 210, 242, 258
Baltimore, Maryland, 456
Baluchistan, Asia, 291, 292, 29
Bangkok, Siam, 327, 330
Banka, Dutch East Indies, 377
Barbary coast, the, 408
Barbary pirates, 408, 409
Barcelona, Spain, 130
Barometer, invention of, 40
Barranquilla, Colombia, 472
Basle, 169
Basques, 131

Batavia, Java, 375, 431	Brahmanism, in India, 322, 335; in Java,
Bath, England, 225	37I-372
Bavaria, Germany, 180, 184	Brahmaputra River, 289, 290, 314, 319, 323
Bedouins, 434	Brandenburg, Germany, 181
Beet-sugar, discovery of, 181	Bratislava—see Pressburg
Beirut, Syria, 298	Brazil, 470, 475-47 <sup>6</sup>
Belem, Brazil, 475	Brazilian Highlands, the, 475
Belgium, 157-163	Bremen, Germany, 182, 264
Belgrade, Serbia, 263, 265	Brenner Pass, Alps, 116, 168, 186, 267
Benares, India, 314, 316, 324	Breslau, Germany, 178
Bengal, Gulf of, 313; Bay of, 326	Bricg, Switzerland, 172
Benin, Bight of, Africa, 405	Brindisi, Italy, 124
Benue River, West Africa, 422	Brisbane, Australia, 387
Berbers, 131, 398	Bristol, 405
Bergen, Norway, 202, 203	Bristol Channel, 227
Bering, Vitus, 248	British East Africa Company, the, 429
Bering Strait, 445	British East India Company, the, 323
Berlin, 74, 119, 178, 180	British Guiana, South America, 476
Bermuda, 463	Brittany, 148
Berne, Switzerland, 127, 165	Brno—see Brunn
Bessarabia, Balkans, 270, 271	Brooke, Sir James, 376
Biarritz, 142	Bruges, Belgium, 158, 159
Billiton, Dutch East Indies, 377	Brunn (Brno), Czechoslovakia, 262
Biscay, Bay of, 84	Brussels, 162
Bismarck, Otto, Prince von, <b>270</b> , 271	Bucharest, Rumania, i n , 271
Bizerta, Tunis, 410	Budapest, 262
Black Forest, the, 175	Buddha, 286, 322
Black Sea, 63, 84, 85, 97, 182, 184, 240,	Buddhism, in Tibet, 285-286; in India, 327;
242, 243, 247, 264, 270, 291, 297	in Japan, 356-358
Blanquilla Island, Venezuela, 463	Buenos Aires, 474
Bodo, Norway, 203	Buffalo, America, 456 Buitenzorg, Java, 375
Boeotia, 100  Poors, 418, 410, 431	
Boers, 418—419, 431	Bulgaria, 107, 265, 266-269
Bogota, Colombia, 472 Bohemia, 85, 184, 185, 260, 261-262	Burgas, Bulgaria, 268 Burgundy, France, 156, 158
Bohnerwald, 261	Burma, 326-327, 330
Bokhara, Central Asia, 279, 293	Bushmen, in Africa, 431
Bolivia, South America, 284, 466, 469, 473	Byzantium, 115, 241, 267
Bologna, Italy, 116	Byzantium, 113, 241, 207
Bolshevism, 251-255	CABOT, JOHN, 453
Bombay, 323	Cabot Strait, America, 453
Bonaire, island, Dutch West Indies, 463	
	Cadiz, 139 Caesar, Julius, 147
Boothia Felix, island, Arctic Ocean, 67 Bordeaux, no, 155-156	Cairo, Egypt, 416, 417, 418, 419
Borneo, 81, 211, 371, 374, 375-376> 377	Calabria, Italy, 108, 123
Bosnia, 263	Calcutta, 314, 316, 323; Black Hole of, 324
Bosporus, the, 96, 267, 297, 298	Caledonia, 221
Boston, Massachusetts, 456, 484	Calicut, India, 264
Botany Bay, Australia, 387	California, 55, 448-450, 455, 461
Bothnia, Gulf of, 207	Cambodia, Asia, 328
Boxer Rebellion, 346, 351, 407	Cameroon, Africa, 430
Bradford, England, 228	Campagna, Italy, 120
Brahma, 322	Canada, Dominion of, 454-455
Diminu, 322	Cunada, Dominion OI, 131-133

Canary Islands, Africa, 400, 433, 443 I Chiltern Hills, 225 Canberra, Australia, 387 Chimborazo, Mountain, Ecuador, 51, 468 China, 115, .331-347; general description Cannes, 142 Canton, China, 339, 344, 364 of331-Northern China, 332-334; religion of, 335-336; Shan-tung, 336-Canton River, China, 339 338; Central China, 338-339; Opium Cape Breton Island, Canada, 453 War in, 339-340, 345; Southern China, Cape Horn, 372, 468 339; foreign trade of, 336, 340; early Cape Verde Islands, North Atlantic, 369, history of, 340-344; Western influence 400. 433 on, 344-347 Capetown, 431, 432 China Sea, 349 Capri, Italy, 112 Christian II, King of Denmark, 206 Caracas, Venezuela, 470 Christian IV, King of Denmark, 201 Carcassonne, France, 152 I Christianity, 281, 344, 360-361 Cardiff, 227-228 I Christiansand, Norway, 202 Caribbean Sea, 55, 56, 462 Chronometer, invention and use of, 75-Carlsbad, Czechoslovakia, 262 Caroline Islands, Oceania, 393 Carpathian Mountains, 85, 97, 185, 240, Cincinnati, Ohio, 456 Clcmenceau, Georges, 243, 256, 257, 267, 270 Cleveland, Ohio, 456 Carthage, Africa, 125, 399, 410 Climate, 35-38 Carthaginians, 399 I Clive, Sir Robert, 324 Casas, Bartolome\* de las, 400-402 Clyde River, Scotland, 230 Cascade Mountains, North America, 448 Cnossus, Crete, 103 Caspian Sea, 85, 90, 238, 241, 242, 244, 267, Coal, in France, 156; in Belgium, 157; in 291, 293, 297 Germany, 182; in Great Britain, 230; in Caste system, in India, 320-322 Yugoslavia, 265 Castile, Spain, 134-135, 139 Catalonia, Spain, 134 Coast Range, the, California, 446, 448 Cattegat, the, 203 Cochin-China, 329 Caucasian Mountains, the, 51, 270, 297 Colima, mountain, Mexico, 457 Cologne, Germany, 180, 201 Cawnpore, India, 324 Colombia, Republic of, South America, Cayenne-see Guiana, French Cebu, Philippines, 368 462 472 Celebes, Dutch East Indies, 211, 375 Colorado River, North America, 17, 450 Celts, 92, 147, 240 Columbia Plateau, North America, 450 Cervantes, Don Miguel dc, 135 Columbia River, North America, 450 Ccttc, France, 156 Columbus, Christopher, 55, 69, 88, ij6, Ceuta, Morocco, 412 139, 400, 443 Cevennes, the, France, 85, 150 Communism, 252-255 Cevlon, 318, 319, 372, 428 I Comorin, Cape of, Travancore, 318 Chad, Lake, Africa, 419, 422-424 Compass, mariner's, invention and use of, Champagne, Natal, 156 65, 66-68 Champlain, Samuel de, 454 Confucius, 335, 342, 345, 347 Ch'ao Hsien-see Korea Congo Free State, 407, 426 Charlemagne, 158, 185 Congo River, 64, 238, 406, 419, 421, Charleroi," Belgi urn, 157 424, 426, 427, 428, 434, 435, 470 Charles V, Emperor, 402 Conquistadores, 466 Cheviot Hills, 229 Constance, Lake of, 46 Cbi-fu, China, 337 Constantinople, 92, 96, 115, 146, 200, 243, Chicago, 456 246, 265, 273, 275, 297, 298, 299-300, Chih-li, Gulf of, China, 332, 336, 337 324, 428 Chile, 466, 469, 473 Continents, 81-88; definition of, 81 Chilkat Pass, Alaska, 447 Cook, Captain James, 379, 387, 393

INDEX 493

Cook Islands, Pacific Ocean, 390, 391 I Darling River, Australia, 380 Cook Strait, New Zealand, 390 Dawna Range, Tenasserim, 327 Dawson, Canada, 446 Copais, Lake, Greece, 101 Copenhagen, 127, 189, 190-192, 205 Dayton, Ohio, 88 Dead Sea, the, 51, 242, 279, 303, 307 Copts, 398 Coral islands, formation of, 391-392 I>eath Valley, California, 450 Deccan plateau, India, 313, 317, 318, 319 Coral Sea, the, 380 Cordova, Spain, 134, 138 Dejney, S., 248 Corfu, Greece, 100 Delagoa Bay, Portuguese East Africa, 432 Delft, 214 Corinth, Gulf of, 96; istlimus of, 97, 107; canal, 107 . Delhi, India, 324 Demerara—see British Guiana Cork, Ireland, 235 Denmark, 84, 188-192, 193, 221; agricul-Cornwall, 227 ture of, 189; history of, 191-192 Coromandel, Madras, 317, 323 Corsica, 108, 119 Deshima, Japan, 362, 364 Cortez, Ferdinand, 458, 460 Detroit, 456 Diaz, Bartholomew, 400 Cossacks, 247 Diepo Negoro, insurrection of, 407 Costa Rica, Central America, 461 Cotopaxi, mountain, Ecuador, 468 I Dijon, France, 156, 170 Dinaric Alps, the, 96, 100, 185, 263, 266 Cotswold Hills, 225 Cremona, Italy, 116 Disraeli, Benjamin, 270, 415 Crete, 64, 303 Dnieper River, 174, 240, 241, 242, 243, 257 Crimean Peninsula, Russia, 243 Dniester River, 240, 241, 243 Croatia, Yugoslavia, 263 Domestic animals, origin of, 282 Dominica, island, West Indies, 463 Croats, 263 Cromwell, Oliver, 234 I Dover, Strait of, 225 Crusades, the, in the Balkans, 267; in Asia I Drakensberg Ridge, Africa, 431 Minor, 279; in Palestine, 304 Drave River, Yugoslavia, 263, 265 j Dravidians, 319, 321 Cuba, 56, 264, 368, 402 Dublin, 228, 235 Cumberland, 229 Curacao, Caribbean Sea, 463 j Dubrovnik-see Ragusa Currents, air-see Wind and Air Dubrudja, Rumania, 271 Duna River, Russia, 243 Currents, ocean, 53-59 Cuzco, Peru, 472 Dupleix, Joseph-Francois, 324 Cyclades Islands, Aegean Sea, 106 Czechoslovakia, 260-262 43<sup>1</sup>, 433 Czechs, 260-262 j Dutch East Indies, 354, 371-377, 378 Dutch Guiana (Surinam), 476 DACIA, Roman province, 271 i Dutch West India Company, 404 Dahomey, French West Africa, 430 Dvina River, Latvia, 174

Daimyos, 359, 365 Dakar, Senegal, 419 Dalai Lama, the, 286, 287 Damascus, 67, 297, 301, 409 Damietta, Egypt, 416 Dampier, William, 380 D'Annunzio, Gabriele, 125 Dante, % Danube River, 63, 86, 96, 97, no, 182,184, 256, 263, 264, 265, 267, 270, 272 Danzig, 180, 189, 257; Gulf of, 181 Dardanelles, the, 297 Daricn, Panama, 461

Dutch East India Company, 362-364, 379, Dwina River, Russia, 247 EARTH, axis of, 26, 77-79; early conceptions of, 27-29; shape of, 26, 27-30; crust of, 42, 43, 45; changes on surface of, 44-49; influence of man upon surface of, 47-49, Earthquakes, in Greece, 100; in Italy, in-112; in Japan, 354-355 East Anglian Ridge, the, 225 East China Sea, 354 East Indies, the, 371-374 Easter Island, Oceania, 393

## 494 THE HOME F MANKIND

Ebro River, Spain, 131, 134 Ecuador, 51, 468, 469, 472 Edinburgh, 230 Edom, Palestine, 303 Egypt, 106, 396, 415-418 Eire, 231-235 El Hasa, Arabia, 309 El Hejaz, Arabia, 309 El Obeid, Kordofan, 424, 425 Elba Island, 108, 119 Elbe River, Germany, no, 262 Elbruz, mountain, Caucasus, 51, 238 Eleusis, Greece, 105 Elgon, mountain, British East Africa, 429 Emin Pasha-see Schnitzer, Dr Eduard England, 81, 85, 88, 216-229 English, in India, 323-324 English Channel, 218, 225 Epaminondas, 100 Ephesus, 300 Epirus, Greece, 99-100 Erie, Lake, 238, 452 Erivan, plain of, Armenia, 296 Erz Mountains, Germany, 175, 177, 185, Esbjerg, Denmark, 190 Escurial, palace of the, Spain, 139-140 Esthonia, 206 Ethiopia, 428 Ethiopians, 398, 399, 428 Etna, Mount, Sicily, 124 Euboic Sea, Greece, 101 Euphrates River, Mesopotamia, 108, 297, 302 Europe, 81, 82, 83-88, 89, 90; advantages of, as a continent, 84-87; coastline of, 84; climate of, 84; geology of, 85; rivers of, 86-87; character of population of. 87-88 Everest, Mount, Himalayas, 43, 51, 284, 288 Eyre, Lake, Australia, 386

FALKLAND ISLANDS, South Atlantic, 468
Faroe Islands, the, 193
Fashoda, Sudan, 399
Federated Malay States, 330
Fellahin, race, 398, 415
Fellatah, race, 421
Ferrara, Italy, 116
Fez, Morocco, 412 '
.Figueras, Pyrenees, 130

Fiji Islands, the, 393, 394 Finland, 206, 208, 275-276; Gulf of, 242, 247 Finns, 92, 240, 272, 275 Firth of Forth, the, 230 Firth of Lome, the, 230 Fiume, Italy, 125, 264 Flanders, 157, 159-160 Flinders, Matthew, 379 Flinders range, Australia, 386 Florence, Italy, no, 117, 118, 119, 121 Flores, island, Dutch East Indies, 377 Florida, 56, 455, 463 Foreign Legion, French, 414 Formosa, island, Japan, 339, 346, 350 France, 85, 141-156; climate of, 141, 142; early history of, 144-149; eastern boundaries of, 149-152; character of inhabitants of, 152-155; industries of, 155-156 Franconia, Germany, 180 Frederick the Great, 183 French Guiana, 476 French Indo-China, 328-330 Fujiyama, Mount, Japan, 51, 366 Fyen, Denmark, 191

GALICIA, 243, 257 Galileo, 33, 40, 119 Gallivara, Sweden, 207 Galveston, Texas, 457 Gal way, Ireland, 235 Gama, Vasco da, 139, 313, 400 Gambia River, West Africa, 420 Ganges River, India, 87, 282, 289, 313, 314, 316, 317, 319, 323, 324, 336 Garonne River, France, 150, 155 Gartok, Tibet, 51 Gascony, France, 150 Gaza, Palestine, 301 Gdynia, Germany, 183 Geneva, Switzerland, no; Lake of, 144 Genghis Khan, 66, 279, 283, 286, 334 Genoa, Italy, 6y, 88, 118, 119, 121, 280 Georgia, Strait of, British Columbia, 448 German East Africa, 429 German East Africa Company, 427 Germanic races, 90-92, in, 240 Germany, 85,174-183; early history of, 174-180; medieval history of, 180-181; modern history of, 181; natural resources of, 181-182; results of Great War on, 182-183 Gessi, Romolo, 424 Ghent, Belgium, 158, 159

INDEX 495

Gibraltar, Spain, 136, 412 Grenada, island, West Indies, 463 Glaciers, 48, 114, 275 Grenadines, the, West Indies, 463 Gladstone, William Ewart, 418-419, 425 Grenoble, France, no Glasgow, Scotland, 230 Grey range, the, Australia, 386-387 Guadalquivir River, Spain, 134, 138 Goa, India, 313, 360 Gobi Desert, Mongolia, 283, 351 Guadalupe, island, Mexico, 463 Godfrey, Thomas, and invention of the Guam, Pacific Ocean, 394 sextant, 74 Guatemala, Central America, 329, 461 Goeschenen, Switzerland, 172 Guayaguil, Ecuador, 472 Goethals, George Washington, 482 Guiana ridge, South America, 440, 463,." Gold Coast, West Africa, 430 Guinea, Africa, 431; Gulf of, 399, 405, 421 Golden Gate, San Francisco, 448 Golden Horn, the—see Constantinople Gulf Stream, the, 54, 55-59, 84, 195, 199, Gomorrah, Syria, 303 203, 442 Good Hope, Cape of, 400, 417 Gurkhas, 289 Gordon, General Charles George, 345, 424, Gutenberg, Johann, 62 Guyenne, 152 Gorgas, William Crawford, 482 Gypsies, 92, 187 Gotaland, Sweden, 205 Gothenburg, Sweden, 203, 208 HAARLEM, Holland, 214 Granada, Spain, 139 Habsburg family, 169, 181, 185, 186-187, Grand Banks of Newfoundland, the, 56, 261, 273 Hadley, John, and invention of the sextant, Grand Canal, the, China, 337 Grand Canyon, the, Arizona, 17 Hadramut, Arabia, 309 Gravity, law of, 30 Hague, The, 214 Great Basin, America, 451 Hai-nan, island, China, 339 Great Belt, Denmark, 190 Haiti, West Indies, 402, 463 Great Britain, 216-235; geology of, 216-Halae, Gulf of, Greece, 102 218; geographical position of, 218-220; Hamburg, Germany, 182, 264 history of, 220-223; population and Hamites, 396-398 situation of, 223-228; Wales, 224, 227-Hammerfest, Norway, 199, 202 228; Scotland, 229-231; Ireland, 231-235 Hangchow, China, 337, 339 Great Fold, the, Central Asiatic Highlands, Hankow, China, 338 Hannibal, 124, 399 289 Great Salt Lake, Utah, 47, 450 Hanoi, French Indo-China, 329-330 Great Wall, the, China, 331-332 Hanover, 178 Great War, the, Greece and, 104, 107; Italy Hanyang, China, 338 and, 118, 125; France and, 141; Belgium Harrison, John, and invention of the chroand, 157, 158; Luxemburg and, 164; nometer, 75 Germany and, 182-183; the Balkans and, Harz Mountains, Germany, 177 263, 271, 274; Armenia and, 296; Turkey Hawaiian Islands, the, 393 and, 298; Asia Minor and, 301; Arabia Hedin, Sven, 283 and, 309; China and, 338, 347; Japan Heimin, Japanese caste, 359 and, 353; New Zealand and, 392; Mexico Hekla, volcano, Iceland, 195 and, 460 Helmholtz, Ludwig von, 378 Greece, 84, 96-107; Thessaly, 98-99; Epi-Helmund River, Afghanistan, 292 rus, 99-100; Boeotia, I00-I0I Attica, Helsinki (Helsingfors), Finland, 276 101-103; Arcadia, 104-105; Sparta, 105 Helvetian Confederation—see Switzerland Greeks, 92; and Egypt, 398 Henry V, King of England, 223 Greenland, 56, 193, 194, 378, 442 Henry VIII, King of England, 223 Greenland Current, the, 59 Herat, Afghanistan, 292 Greenwich, 74, 75, 76 Herring fisheries, North Sea, 210

#### 496 THE HOME F MANKIND

Herzegovina, 263 Hicks Pasha, 424 Hidcyoshi, Toyotomi, 362 . Himalaya Mountains, 45, 51, 53, 288-290, 313-314 319 Hindu Kush Mountains, Asia, 292, 313, Hinduism, 313, 314, 318, 323, 335 Hindustan, 314 Hobart, Tasmania, 387 Hohenzollern family, 180-181, 182 Hokkaido, 353, 360 Hokusai, 366 Holland—see Netherlands Holy Roman Empire, the, 181, 185-186 Holyhead Island, 228 Honduras, Central America, 329, 461 Hong-kong, China, 339 Honolulu, Hawaii, 394 Honshu, Japan, 353, 360 Horn, Cape, 461 Hottentots, 431 Hu-peh, China, 338 Hudson, Henry, 453 Hudson Bay, 450, 452, 453, 454 Hudson's Bay Company, 453-454 Humber River, 221, 225 Hunan, China, 338 Hungarians, 272-274 Hungary, 272-274 Huns, 282 Hunyadi, John, 272 Huron, Lake, North America, 238, 452, Hwang-Ho, China, 332, 336-337, 340, 341, 342, 345. 434, Hyderabad, India, 293 Hymettus, Mount, Greece, 104

IBERIAN PENINSULA, 127 Ibn Batuta, 422 Icebergs, 57 Iceland, 193-196, 442 He dc France, the, 149 Ilmen, Lake, Russia, 242 Iloilo, Philippines, 368 Incas, 472 India, 313-325; religion in, 318-319; caste system in, 320, 321-322 Indian Archipelago—see Dutch East Indies Indian Ocean, the, 52, 308 Indians, American, 445 Indus River, 289, 290, 313, 314, 319, 323

Inn River, Austria, 186 Innsbruck, Austria, 186 Insulinde—'see Dutch East Indies Ionian Sea, 100 Iquique, Chile, 473 Iran, plateau of, South-west Asia, 291 Iraq, Kingdom of, 302 Ireland, 218, 231-235 Irish Sea, the, 233 Irkutsk, 250 Iron, in France, 156; in Belgium, 157; in Germany, 178; in Great Britain, 227; in Sweden, 207; in Yugoslavia, 265; in Rumania, 271 Iron Gate, Rumania, 97 Irrawaddy River, Burma, 327 Irun, Pyrenees, 130 Ischia, island of, Mediterranean, 112, 122 Ismailia, Asia, 301 Istrian peninsula, Italy, 113-114, 125, 263 Italy, 84, 85, 96, 106, 108-126; geological formation of, 108, m, 112; volcanic eruptions in, 112; northern Italy, 114-118; Rome, 120-121; southern Italy, 118-123; Sicily, 123; Malta, 124; east coast of, 124-125; Sardinia, 125-126 Ithaca, Greece, 100 Ivan the Great, 245, 246-247

Ivory Coast, West Africa, 430 Ixtaccihuatl, Mount, Mexico, 457

JAFFA, Palestine, 66, 298, 301 Jagiellan family, 258 Jamaica, Welt Indies, 405, 463 Japan, 115, 348-350, 351, 353-366; size and population of, 348-349; foreign expansion of, 349-352; earthquakes in, 354-355; history of, 356-365; Christian missionaries and, 360-362; Dutch East India Company and, 362-363; opening up of, 364-366

Japanese Sea, 354 Java, island of, 87, 119, 211, 330, 354, 367, 371, 372, 373-374, 375, 407 Jericho, Palestine, 307 Jerusalem, Palestine, 63, 74, 301, 304, 306,

Jesuits, influence of, on geographical development of countries, 131; in Japan, 361-362

Jews, in Spain, 139; in Poland, 257; in Asia, 281; in Palestine, 302-306; in North Africa, 409

Jibuti, East Africa, 419, 428 |ohn o' Groats, 330 Johnstone Strait, 448 Joliet, L., 454 Jordan River, Palestine, 303 Jucar River, Spain, 138 Judaism, 281 Judea, 303 Juneau, Alaska, 446 Jura Mountains, France, 85, 166 Jute, cultivation of, 316 Jutland, 191

KABUL, Afghanistan, 292 Kabyle, race, 412 Kaffir nation, 432 Kalahari Desert, Bechuanaland, 216, 432, Kamchatka, Siberia, 353, 367 Kanin peninsula, Russia, 247 Karachi, India, 323 Karakoram Mountains, Kashmir, 284, 290 Karelia, Russia, 276 Kashmir, India, 289 Kebnekaise, Mount, Sweden, 208 Kemal Pasha, 300 Kenya Colony, 429 Khangai Mountains, Mongolia, 283 Khartum, 425, 426 Khasi Hills, Assam, 314 Khirthar Mountains, India, 291, 313 Khiva, Central Asia, 292 Khmers, race, 328 Khorosan, Persia, 293 Khyber Pass, Asia, 292, 319 Kia-ju-kwan, China, 331 Kiang Hung, China, 346 Kiao-Chow, China, 338, 346 Kiel Canal, Germany, 182, 453 Kiev, Russia, 244 Kilauea, volcano, Hawaii, 393 Kilima Njaro, Mount, British East Africa, 51, 428-429, 435, 477, 479, 485 Kinchinjinga, Mount, Himalayas, 51, 284 Kingstown, Ireland, 228 Kinsai, China, 339 Kirghiz Steppes, Central Asia, 284 Kiruna, Sweden, 207 Kitchener, Lord, 425 Klondyke, 446 Kobe, Japan, 353 Kokand, Uzbeg, 293

Kolyma River, Siberia, 248 Konigsberg, Germany, 181 Kordofan, East Africa, 424 Korea, 349-350, 356; Strait of 349, 35° Kosciusco, Mount, Australia, 386, 387 Kovno, Lithuania, 257 Krakatoa, island, Dutch East Indies, 43, 372 Krakow, Poland, 257 Krasnovodsk, Turkestan, 293 Kublai Khan, 279, 286, 334, 343 Kuenlun Range, Tibet, 284 Kurdistan, Turkey in Asia, 293, 294 Kurds, 301, 302 Kuro Siwo, Japanese current, 54-55, 359-360 Kusht, Asia, 292 Kuvile, Japanese current, 360 Kwang-tung, China, 353 Kwcichow, China, 338 Kyoto, Japan, 353, 354, 359 Kyushu, island, 353, 361

LA GUAIRA, Venezuela, 470 La Paz, Bolivia, 51, 473 La Salle, R. C. de, 454 Labrador, 84, 440, 450, 454; Current, 56, 57, 59 Laconia, plain of, Greece, 105 Ladoga, Lake, Russia, 242 Ladrones Islands, Pacific Ocean, 355, 394 Lago di Como, Italy, 114 Lago di Garda, Italy, 114, 115 Lake Maggiore, Italy, 114, 115 Lagos, West Africa, 430 Laing, Major Gordon, 422 Landes, the, France, 156 Land's End, 218 Lao-tsze, 342 Laos, French Indo-China, 330 Lapland, 199, 202, 207, 275 Lapps, 275 Larissa, Greece, 99, 101 Latin race, 92 Latitude, measurement of, 70-74 Laurentian highlands, America, 450 Lavigerie, Cardinal, 405 Lead-line, the, use of, 68 Lebanon Mountains, 302, 303 Leeds, 228 Leeward Islands, Atlantic Ocean, 463 Leipzig, Germany, 178 Lena River, Siberia, 238, 248

Kola peninsula, Russia, 276

## 498 THE HOME OF MANKIND

Leningrad, 242 Leopold II, King of Belgium, 406, 426 Lesseps, Ferdinand de, 416, 461, 462 Letts, 92, 240 Leyden, Holland, 214 Lhasa, Tibet, 285, 286 Liao-tung, Manchuria, Gulf of, 331; peninsula, 337 Liberia, West Africa, 430 Libya, North Africa, 414 Libyan Desert, 415 Ltege, 157 Light, speed of, 30-31 Ligurian Alps, 118 Ligurian Sea, 146 Lima, Peru, 472 Limerick, Ireland, 235 Lindesnaes, Norway, 198, 200 Lisbon, Portugal, 117, 134 Lithuania, 189 Lithuanians, 92, 240 Little Belt, Denmark, 190 Liverpool, 405 Livingstone, David, 405, 426 Li viand, 206 Livorno (Leghorn), Italy, 119 Lob-nor, lake, Turkestan, 283 Lofoten Islands, Norway, 199, 200 Log, use of, in navigation, 68 Logroiio, Spain, 131 Loire River, France, 150 Lombardy, Italy, 115 London, 182, 225, 405 Longitude, measurement of, 70-74 Lorraine, France, 148, 156, 183 Lotschberg tunnel, Alps, 172 Louisiana, America, 454 Lourenco Marques, Portuguese East Africa, Lovat River, 242, 243 Low Countries-w Netherlands

Lovola, Ignatius, 131

Lucknow, India, 324

Lulea, Switzerland, 207 Luther, Martin, 180

Luzon, Philippines, 367-368

Lyons, no, 144, 168, 170

Ludd, Syria, 301

Luxemburg, 164

Lualaba River, Belgian Congo, 426

Liidcfitz, British South-west Africa, 432

Lucerne, Lake, Switzerland, 167

Macassar, Dutch East Indies, 375 Macedonia, Greece, 96, 265 McKiniey, Mount, Alaska, 51, 238, 446 Madagascar, Indian Ocean, 81, 395, 433 Madeira, island, Atlantic Ocean, 433 Madeira River, South America, 469 Madras, India, 323 Madrid, 86, in, 130, 134, 140 Magdalena River, Colombia, 472 Magdeburg, Germany, 178 Magellan, Ferdinand, 280, 368, 369, 466-468, 473 Magellan, strait of, 466-468, 473 Magnetic poles, the, 67 Magyars, 92, 272 Mahdi-see Mohammed Ahmed Main River, Germany, 182 Majuba Hill, battle of, 418 Malabar, India, 313, 317 Malacca peninsula, Asia, 328, 330 Malar, Lake, Sweden, 205 Malaria, discovery of cause of, 479-480 Malay Islands-see Dutch East Indies Malay Peninsula, 330, 377 Malaysia—see Dutch East Indies Malines, Belgium, 158 Ma!mo, Sweden, 208 Maloja Pass, Alps, 116 Malta, island of, Mediterranean, 124 Manaos, Brazil, 475 Manchu dynasty, 332, 343, 345, 346, 347 Manchukuo, 407 Manchuria, Asia, 332, 338, 343, 349, 350, Manchus, 351

MACAO, China, 339, 360

Mandalay, Burma, 327 Manhattan, island, 81, 309 Manila, Philippines, 368 Manzanarcs River, Spain, 134 Maoris, 389-390 Maps, 60-64; ancient, 60-62; Roman, 62-63; medieval, 63; Polynesian, 63-64 Maracaibo, lagoon of, South America, 470 Marathon, Greece, 102 Marconi, Count Guglielmo, 482-484 Marco Polo, 277, 279, 313 Marcus Aurelius, 186 Mariana Islands, Pacific, 355 Marienbad, Czechoslovakia, 262 Marienburg, Germany, 180 Maritxa River, Bulgaria, 267

Marmora, Sea of, 84, 96, 297, 301

Marquesas Islands, Pacific Ocean, 390, 393 Marquette, J., 454 Marseilles, 110, 145 Marshall, islands, Pacific Ocean, 393 Martinique, island, West Indies, 43, 463 Marx, Karl, 254 Massachusetts, 405 Matoppo Mountains, Rhodesia, 431 Matto Grosso, Brazil, 475 Maui, Hawaii, 393 Mauretania, West Africa, 433 Mauritius, island, Indian Ocean, 372, 433 Maximilian, Emperor of Mexico, 460 Mayans, tribe, 457 Mayence, Germany, 201 Mecca, Arabia, 286, 309-310 Medina, Arabia, 297, 301, 309, 310 Mediterranean Sea, 65, 66, 81, 84, 96, 103, 107, 108, no Mekong River, French Indo-China, 328, 329, 346 Melanesia, Oceania, 394 Melbourne, 387 Melilla, Morocco, 412 Memphis, Egypt, 417 Menam River, Siam, 327 Mencius, 342 ' Meridian,' the, 74 Mersey River, Great Britain, 225 Merv, Central Asia, 293 Mesopotamia, 302 Messina, Italy, 112, 124; Strait of, 123 Meuse River, France, 145, 148, 157, 160, 209, 211, 214 Mexico, Gulf of, 56, 87, 450 Mexico City, 51, 139, 369, 455 Michigan, Lake, North America, 238, 452 Micronesia, Oceania, 394 Milan, Italy, no, 116, 169, 172 Mindanao, Philippines, 368 Ming dynasty, 334, 343 Miquelon, island, Atlantic Ocean, 57 Mississippi River, 87, 434, 45°-452> 454 Missolonghi, Greece, 268 Missouri River, 450, 452 Mitrovitsa, Yugoslavia, 265 Modena, Italy, 116 Mogador, Morocco, 436 Mogul dynasty, 324 Mohdcs, plain of, Hungary, 273 Mohammed, 293, 309-310,311, 427 Mohammed Ahmed (the Mahdi), 424-425 Mohammedanism, 281, 311

Mohammedans, in Spain, 137-140; in Palestine, 301, 302, 304, 306; in Tibet, 286; in Arabia, 311; in the Philippines, 368; in the Dutch East Indies, 372; in Africa, 402; in the Sudan, 424-425 Moldau River, Czechoslovakia, 262 Molucca Islands, 211, 369, 375 Mongolia, 283, 332, 351 Mongolian Desert, 334 Mongolians, 343, 361 Monrovia, Liberia, 430 Mons, Belgium, 156, 157, 158 Mont Blanc, France, 51, 152, 435 Mont Ccnis Tunnel, Alps, 170 Mont Pelee, America, 463 Montana, America, 450 Montenegro, 107, 263 Montevideo, Uruguay, 474 Montezuma, 458, 460 Montreal, Canada, 455 Moon, influence of, on earth, 33-34 Moors, in Spain, 135-139 Morava River, Yugoslavia, 265 Moravia, 260 Moray Firth, Scotland, 230 Morca, Greece, 97 Mormons, 450 Morocco, 412, 414 Morrison, Robert, 344 Moscow, 86, 245, 247, 248, 249 Mountains of the Moon—see Ruwenzori Mozambique, Portuguese East Africa, 433 Murman Coast, North Russia, 247, 276 Murray River, Australia, 380 Mycenae, Greece, 105, 106

NAGASAKI, Japan, 353, 362, 364 Nanking, China, 339, 345 Naples, Italy, 121-122 Napoleon I, Emperor of France, 124, 132, 172, 181, 182, 186, 187, 455 Napoleon III, Emperor of France, 409, 416 Narbonne, France, 150 Narvik, Norway, 202, 207 Natal, South Africa, 418, 432 Nauplia, Greece, 105-106 Navarre, Spain, 131, 134, 139 Navigation, science of, 67, 70-76 Nazareth, Palestine, 301 Negro race, 396 Negros, Philippines, 368 Nejd Desert, Arabia, 308 Nepal, India, 51, 289

Ocean currents—4§e Currents Neva River, Russia, 174, 242, 247 Nevada, America, 455 Odense, Denmark, 190 Oder River, Germany, 180, 182 New Brunswick, Canada, 453 New Caledonia, island, South Pacific Oeta, Mount, Greece, 102 Ocean, 390, 393 Ohio River, America, 450 New Guinea, 81, 377 Oil, in Rumania, 270; in Persia, 294 Oise River, France, 150 New Hebrides, Pacific Ocean, 393 New Mexico, 455 Oka River, Russia, 244 Okhotsk Sea, Siberia, 248 New Orleans, America, 455, 457 New South Wales, Australia, 387, 388, 390 Olympus, Mount, Greece, 98 New York, 227, 456, 463 Oman, Arabia, 309 New Zealand, 389-392 Omar I, Caliph, 415 Newfoundland, 453 Omar Khavvam, 293 Newton, Sir Isaac, 74 Onega River, Russia, 247 Niagara Falls, 452 Ontario, Lake, 434, 452 Nicaragua, Central America, 440, 461 Opium, cultivation of, 316, 340 Opium War, the, 339, 340, 345 Nicea, Asia Minor, 324 Nicuw Amsterdam, 404 Or an, Algeria, 410 Nieuwport, Belgium, 157 Orange Free State, the, 431 Niger River, Africa, 421, 422, 434, 435 Orange River, 431, 435 Oregon, America, 448 Nigeria, Africa, 419, 430 Nijni-Novgorod, Russia, 244 Orinoco kiver, Soudi America, 463, Nile River, Africa, 67, 108, 301, 396, 398, 469 414, 415, 418, 419, 424, 426, 428, 434 Orizaba, Mount, Mexico, 457 Orkney Islands, Scotland, 230 Nineveh, Iraq, 302 Nish, Serbia, 265 Orleans, France, 150 Nishapur, India, 293 Oruba Islands, South America, 463 Osaka, Japan, 353 Nobel, Alfred, 461 Oslo, Norway, 201-202, 205, 218 Normandy, 149, 152 Normans, 222, 233 Oslofjord, the, 202 Norrkoping, Sweden, 208 Ostend, Belgium, 157 Norse pirates, 200-201, 243, 441-442 PACIFIC OCEAN, the, 43, 52, 54, 87, 380; North America, Europe compared with, 86-87; natural advantages of, 437-440; Norse depth of, 52, 367 discoverers in, 441-442; early explorers of, Padua, Italy, 116 442-445; Alaska, 446, 447; the Rockies, Palaeologa, Zoc, 246 447, 450; California, 448, 450; Canada, Palestine, 51, 64, 302, 304, 306-307, 309, 452-455; the southern states, 456-457 311 North Cape, Norway, 198, 230 Palk Strait, Asia, 318 Pamir Mountains, 284 North Island, New Zealand, 389, 390 Pamir, Plateau of, 284, 291, 292, 294 North Pole, the, 26, 53, 71-74 North Sea, the, 65, 84, 88, 107, 174, 182, Pamplona, Spain, 130 209, 210, 225, 230, 257 Panama, Isthmus of, 445; Canal, 453, 461, North Stan—see Pole Star 463, 472, 482 North-western Territory, Canada, 453 Panay, Philippines, 368 Norway, 84, 198-203, 204, 205 Panderma, Asia Minor, 301 Nova Scotia, 453 Pari, Brazil, 475 Novgorod the Great, city of, 244 Paraguay, South America, 440, 466, 469, 474-475 Nubian Desert, 415, 425 Numidia, Africa, 399 Parana River, South America, 440, 469, Nyasa, Lake, British Central Africa, 428,434

Pomeraxua, Germany, 206 Paris, 63, 74, in, 130, 149, 150, 153, 156, Pompeii, 123 172, 201 Park, Dr Mungo, 421 n Pondicherry, Asia, 323 Popocatepetl, Mount, Mexico, 457 Parnassus, Mount, Greece, 100 Population of the world, 17, 18, 89-92 Parsecs, 323 Port Arthur, Manchuria, 337, 346 Patagonia, South America, 474 Port Darwin, Australia, 387 Paul of Tarsus, 297, 300 Port Jackson, Australia, 387 Pei-Ho, China, 332 Port Philip, Australia, 387 Peking, China, 279, 332-334, 339, 346. Port Said, Egypt, 416, 417 Peloponnesus, 97, 106 Port Sudan, Africa, 425 Penang, Malay peninsula, 330 Porto Rico, 368, 402, 463 Peneus River, Greece, 99 Portsmouth, Peace of, 350 Peninsulas of Europe, 84 Portugal, 88, 135, 404 Pennine Alps, the, 172 Portuguese, in Japan, 363; in the Philip-Pentclicus, Mount, Greece, 103 Pergamum, 301 pines, 369; in Java, 374; in Africa, 400, Portuguese East Africa, 432 Perry, Commodore Matthew Galbraith, 365 [402 Posen, Poland, 258 Persia, 293-294 Persian Gulf, the, 309 Pozsony, Czechoslovakia, 262 Prague, Czechoslovakia, 218, 262 Perth, Australia, 386, 387 Peru, 51, 139, 472 Prehistoric animals, 19 Pressburg, Czechoslovakia, 262 Peshawar, India, 292 Peter the Great, 85, 247 Pretoria, Transvaal, 432 Peutinger, Conrad, 62 Pripet marshes, Russia, 240 Provence, France, 145-146 Philadelphia, 74, 456 Philac, Temple of, Egypt, 418 Prussia, 180, 181-182, 183, 186, 192 Prussians, 240 Philippine Islands, 43, 51, 52, 280, 355, Ptolemy, 70 360, 367-370 Philippopolis, Bulgaria, 268 Punjab, the, India, 313, 314, 323 Puntas Arenas, South America, 473 Philistines, 302, 303 Puszta, the, Hungary, 274 Phoenicians, 227 Picardy, France, 152, 156 Putomayo region, South America, 480 Piccard, Professor, 43 Pyrenees, the, 85, no, 129, 130 Pilate, Pontius, 279 Pilsen, Czechoslovakia, 262 QUARNERO, BAY OF, 125 Quebec, Canada, 455 Pindus, Mountains, Greece, 99 Pinto, Mendes, 360 Queensland, Australia, 380, 387, 388 Quetta, Baluchistan, 293 Pisa, Italy, 119 Quito, Ecuador, 51, 472 Pittsburgh, 456 Pizarro, Gonzalo, 472 Planets, Greek conception of, 27-28 RABAT, Morocco, 412 Ploesci, Rumania, 270 Racial groups, 90-92 Plutarch, 100 Raffles, Sir Stamford, 330 Po River, Italy, 108, no, 113-114, 115, 116, Ragusa, Yugoslavia, 263-264 Rain. 41-42 147 399 Rangoon, Burma, 327, 330 Podolia, Russia, 243 Raratonga, island, Pacific Ocean, 390-391 Poitiers, France, 150, 178 Ravenna, Italy, 116, 117 Poland, 183, 189, 256-259 Pole Star (North Star), the, 66, 71 Red River, America, 450 ' Polish Corridor,' the, 258 Red Sea, the, 303, 308, 309, 310, 415, 418, Polish Revolution, the, 250 419, 425, 427, 428 Polynesia, 394 Reed, Walter, 479, 480, 481, 482, 485 Polynesians, 389 Reunion Island, Indian Ocean, 433

## THE HOME

Reykjavik, Iceland, 194 Rheims, France, 156 Rhine River, Germany, 63, no, 148, 169, 178-180, 182, 201, 209, 211, 214 Rhodes, Cecil, 432, 480 Rhodes, Greece, 97 Rhodesia, 432, 480 Rhodope Mountains, Bulgaria, 97-98, 268 Rh6ne River, France, no, 116, 144, 145, 168, 172 Rice-growing, in India, 316 Riesengebirgc, Germany, 185 Riff Mountains, Morocco, 411 Riffs. 408. 412 Rimini, Italy, 124 Rio Grande, America, 284, 457 Rio de Janeiro, 475 Rio Negro, Brazil, 469, 475 Rio de Oro, 433 Rio de la Plata, Argentine, 469, 474 Riviera, the, 118, 156 Rockall Island, Atlantic Ocean, 394 Rockies, the, North America, 446, 450, 456 Romani, the, 266-267 Romanov dynasty, the, 85, 86, 238, 244, 247 Romans, 278-279; in Austria, 186; in the Netherlands, 209; in England, 220; in Russia, 240; in the Balkans, 267 Rome, 103, 106, no, 112, 118, 120-121, 122, 146, 241, 286 Roncesvalles, pass of, 130 Roosevelt, Theodore, 462 Rosetta, Egypt, 416 Roskilde, Denmark, 190 Ross, Sir James, 6y Ross, Sir Ronald, 479, 480, 481, 482, 485 Rotterdam, 211, 214, 264 Royal Observatory, the, Greenwich, 74 Rumania, 97, 184, 270-271 Rurik family, the, 247 Russia, 85-86, 236-255; size of, 236-239; history of, 240-251; Tartar invasion of, 245-246; Romanov dynasty in, 247-251; Siberia, 249-251; Bolshevism in, 252-255 Russo-Japanese War, the, 350 Ruwenzori, Mount, Africa, 429, 435

SABA ISLAND, West Indies, 463
Sabine Mountains, Italy, 119
Sacramento River, California, 448
Sahara Desert, 308, 309, 353, 395, 399, 412-414, 418, 422, 434
Saigon, Cochin-China, 329

St Bernard Pass, Switzerland, 51, 116, 168
St Brandon, island, Mauritius, 434
St Elias Range, America, 446
St Eustatius, island, West Indies, 463
St Gotthard Pass, 116,166, 169, 172; range, 166; tunnel, 170-172
St Helena, island, South Atlantic Ocean, 400, 431
St John, island, West Indies, 403
St Kilda, island, Scotland, 218
St Lawrence Bay, Canada, 453
St Lawrence River, Canada, 440, 453, 454

St Lawrence River, Canada, 440, 453, 454
St Louis, America, 456
St Lucia, island, West Indies, 463
St Martin, island, West Indies, 463
St Petersburg, Russia, 247, 249
St Pierre, island, Atlantic Ocean, 57
St Thomas, island, West Indies, 463
St Vincent, island, West Indies, 463
Sakhalin, island, Japan, 350, 354

Salambria River, Greece, 99
Salamis, battle of, 103
Salonika, *Gr&\$c*, 99, 265
Salzburg, Austria, 186
Samar, Philippines, 368
Samarkand, Turkestan, 292
Samoa, Pacific Ocean, 392, 393, 394
Samoan Islands, 389
Samurai, Japanese caste, 359, 365

Samurai, Japanese caste, 359, 365
San Domingo, West Indies, 463
San Francisco, California, 364, 448
San Joaquin River, California, 448
St Quentin, France, 150
Santa Cruz, Teneriffe, 433
Santa Cruz, island, West Indies, 463
Santander, Spain, 131
Santiago, Chile, 473
Santos, Brazil, 475
Sadne River, France, 144, 145

Saratov, Russia, 242 Sarawak, Borneo, 376 Sardinia, Italy, 108, 119, 125-126 Sargasso Sea, Atlantic Ocean, 55 Saskatchewan River, Canada, 450 Sassanid dynasty, 293 Savannah, 457 Save River, Yugoslavia, 263, 265

Savoy, 142, 170 Savoy, House of, 116, 126 Saxons, 221-222 Scandinavian peninsula, 197-208 Scheldt River, 157, 209, 211, 214 Schleiwig-Holstein, Germany, 183, 3c\* IN EX 503

Sabnitzan Dr. Eduard (Engin Dasha) 426	Skagerrak, Norway, 202
Schnitzer, Dr Eduard (Enain Pasha), 426-	Skagway, Alaska, 446
Schwartz, Berthold, 282	Skoplje, Yugoslavia, 265
Schwartz, Berthold, 262 Schwyz, Switzerland, 168, 169	Slavery, 400-407, 424
• •	Slavs, 92, 240-241, 245, 256, 260, 267
Scilly Islands, 64, 227	Slovaks, 260
Scotland, 229-231	Slovenes, 263
Scutari, Turkey, 301	
Seasons, the, 77-80	Smyrna, 67, 297, 300
Sebastopol, Russia, 247	Sofia, Bulgaria, 268
Seine River, France, 147, 149, 150	Sol way, Scotland, 229
Seistan, Lake, Persia, 292	Somaliland, 419, 428
Semarang, Java, 375	Song-Koi River, Asia, 329
Semites, 396, 398, 399	South America, 438, 440, 464-476
Senegal River, Africa, 419, 420, 421	South Australia, 387, 388
Senegambia, Africa, 420	South China Sea, 326
Seoul, Korea, 350	South Island, New Zealand, 390
Sepoy Rebellion, the, 407	South Pole, 26, 53, 71-74
Serajevo, Yugoslavia, 263	South Sea Empire, 393
Serbia, 107, 263-265	Sovietism, 254, 255
Serbs, 263	Spain, 84, 85, 88, 127-140; the Pyrenees,
Severn River, England, 228	129-132; Moors in, 135-139
Seville, Spain, 117, 134, 138, 139	Spaniards, the, in Japan, 362; in the Philip-
Sextant, the, use of, 74-75	pines, 368-369, 370; in America, 457-
Sfax, Tunis, 410	460
Shan-si, China, 336	Sparta, Greece, 105
Shan-tung, China, 336, 337-338	Speke, John Hanning, 426
Shanghai, China, 339, 340, 345	Sporadcs, islands, Aegean Sea, 106
Shari River, Africa, 422-424	Stanley, Sir Henry M., 426, 429
Sheffield, 228	Stanley Falls, Belgian Congo, 427
Shensi, China, 338	Stavanger, Norway, 199, 202
Shetland Islands, Scotland, 218, 230	Stettin, Germany, 182
Shikoku, Japan, 353	Stockholm, Sweden, 205
Shintoism, 356-358	Straits Setdements, Malay Peninsula, 330
Shipka Pass, Bulgaria, 98, 268	Strassburg, 178
Shott Plateau, Algeria, 410	Struma River, Bulgaria, 268
Siam, 327-328, 330; Gulf of, 326	Su-chow, China, 331, 339
Siberia, 236, 248, 249-250, 280	Sudan, Africa, 301, 398, 414, 416, 418-425
Sicilians, 123-124	Suez, 301, 417; Canal, 323, 415, 416-417,
Sicily, 108, 123-124, 125	
Sidon, Palestine, 298	425, 453, 461
Siebenbergen, Rumania, 271	Sulaiman Mountains, Baluchistan, 292, 313
Sierra de Guadarrama, 134	Suleiman the Great, Sultan, 273
Sierra Leone, West Africa, 430	Sulu Sea, East Indies, 368
	Sumatra, East Indies, 211, 371, 372, 374,
Sierre Madre, Mexico, 457 Sierra Nevada, California, 448, 450	376-377
	Sun, distance of, from earth, 30-31; size of,
Sileria Cormany 183	33-34; as source of heat, 37—38
Silesia, Germany, 183	Sunda Strait, East Indies, 372
Simplon Tunnel, the, 170, 172; as trade-	Superior, Lake, North America, 238, 434,
route, 116	452
Singapore Straite Settlements 330	Surabaya, Java,375
Singapore, Straits Settlements, 330	Surinam—see Dutch Guiana
Sinkiang, Asia, 283	Suva, Pacific Ocean, 394
Sitka, Alaska, 249	Svealand, Sweden, 205

Swahili language, 430 •
Swakopmund, South-west Africa, 432
Sweden, 197, 198, 20a, 203-208, 276;
history of, 205-206; influence of, on
Finland, 276
Switzerland, 165-173; languages of, 165;
history of, 167-170; railways and tunnek
in, 170-172
Sydney, Australia, 387
Syr-Darya, Asia, 279
Syria, 302

Syrian desert, the, 309 Szechwan, China, 338

TABLE BAY, Cape of Good Hope, 419
Table Mountain, Cape of Good Hope, 419
Tagus River, Portugal, 134
Tahiti, Pacific Ocean, 394
Taiping Rebellion, the, 345
Taj-Mahal, the, 324
Takoradi, Gold Coast, 430
Tamatave, Madagascar, 433
Tampico, Mexico, 460
Tandjong Priok, Java, 375
Tanen-Taung-gyi Mountains, Asia, 327
Tanganyika, Lake, Africa, 427, 428, 432, 434

Tanganyika Territory, 429
Tangier, Africa, 412
Tannenberg, battle of (1410), 180
Tapajos River, South America, 469
Taranto, Italy, 125
Tarim River, Asia, 283
Tarim basin, Turkestan, 284
Tartars, 245-246, 282, 334
Tashkend, Turkestan, 292
Tasman, Abel, 379, 389
Tasman Sea, 390
Tasmania, 379, 387, 388
Taurus Mountains, Asia Minor, 297
Tea, cultivation of, in India, 317

Teheran, Asia, 294
Tehuantepec, Gulf of Mexico, 368
Tell, William, 165, 169
Tell Sea, the, Africa, 410
Tempe Valley Greece, 99
Tencriffe Island, Africa, 433
Teutonic Order, the, 180

Teutons, 221 Texas, 455

Thames River, 221, 225 Thebes, Egypt, 417-418 Theiss River, Hungary, 272 I Thermopylae, Greece, 101-102 Thessaly, Qceece, 96, 101 Thorn, Poland, 183 Thorshavn, Faroe Islanan, 193 Thrace, Greece, 96 96 Thun, Lake, Switzerland/166 Tiber River, Italy, 103, 119, 120 Tiberia|, Lake of, 303 Tibet, 51, 284-288, 332 Ticino River, Switzerland, 168 Tides,^cause of, 34 Tien-shaa.Mountains, Asia, 283, 284 Tientsin, China, 337

Tierra del Fuego, South America, 466

Tigris River, 302

Timbuktu, French Sudan, 414, 421-422 Timor, Dutch East Indies, 377

Timor, Dutch East Indies, 3 Timor Sea, 387

Tirano, Albania, 266

Tisa River, Hungary-see Theiss River

Titicaca, Lake, Peru, 51, 472

Togo, Africa, 430

Tokyo, Japan, 353, 354, 355, 366

Toledo, Spain, 135 Tomsk, Siberia, 250

Tongking, French Indo-China, 329-330, 346 Tonle-Sap, Lake, French Indo-China, 328

Torricelli, Evangelista, 40 Toulouse, France, 150 Tours, France, 178

Trade-routes, over the Alps, 168-169; through Russia, 241; between India and Europe, 292; from Asia to Rome, 298

Trade-winds, 36 Transjordania, 309

J Transvaal, the, South Africa, 418, 431

Transylvania, 271 Transylvanian Alps, 185

Trebizond, 297 Treves, in

Trieste, Italy, 125, 264

Trinidad, island, British West Indies, 463

Tripoli, Syria, 414-415, 422 Tromso, Norway, 202 Trondheim, Norway, 201, 202 Troy, 301

1 roy, 301

Tsing-ling-shan Mountains, Asia, 332

Tsing-tao, China, 338 Tsushima Islands, Japan, 349

Tuaregs, 414

I Tundra region, the, Russia, 247

Tunis, 408, 410 I Tunisia, 399

IN Turanian'Desert, Asia, 291 Turin, Italy, 116, 126, 170 Turkestan, 279, 2% 332 Turkey, 275, 296^3\*60 Turks, in Austria 185, 187; in the Balkans, 268-269; in ftungary, 272-274; in Ar-250, 257 menia, 296-298; in the Great War, 298 Tuscany, 118 Tyer, Russia, 241 Tync River, 229 Tyre, Palesjpe, 298 Tyrol, Austria, 185 Tyrolean Mountains, the, 186 Tyrrhenian Sea, the, Italy, 108, 120 Vovvodika, 265 UGANDA, Central Africa, 425 Ukraine, Russia, 244, 270 Union of South Africa, 432-433 Union of Soviet Socialist Republics, 238 Unterwalden, Switzerland, 168, 169 Upsala, Sweden, 205 Uraga Bay, Japan, 365 Ural Mountains, Europe, 85, 90, 236-238, 244, 248, 249, 267 Ural River, Russia, 245 Uri, Switzerland, 168, 169 Uruguay, South America, 466, 474 Uruguay River, 469 Uskub, Yugoslavia, 265 Utah, America, 455 Utamaro, Japan, 366 Utrecht, Peace of, 404 Uzbeg Republic, Asia, 293 VAAL RIVER, South Africa, 431 Valencia, Spain, 138 Valparaiso, Chile, 473 Vancouver Island, America, 446-448 Vardar River, Yugoslavia, 265 Vardo, Norway, 199, 203 Varna, Bulgaria, 268 Vasa, Gustavus, 206

Valencia, Spain, 138
Valparaiso, Chile, 473
Vancouver Island, America, 446-448
Vardar River, Yugoslavia, 265
Vardo, Norway, 199, 203
Varna, Bulgaria, 268
Vasa, Gustavus, 206
Venezuela, 470, 472
Venice, 67, 85, 88, no, 114, 116-117, 118, 121, 264, 280
Vera Cruz, Mexico, 460
Verdi, Giuseppe, 417
Verona, 116
Versailles, France, 156
Versailles, Treaty of, 125, 183, 186; Congress of, 273
Vesuvius, volcano, 122-123
Victoria Lake, Rhodesia, 426, 427, 428-429, 434

Victoria, province, Australia, 387, 388
Victoria Falls, 452
Vienna, 170, 184, 186, 264;,
Vienna, Congress of (1815), 162, 164, 409,
Virginia, 455
Vistula River, Poland, 180, 182, 183, 240, 250, 257
Vitoria, Spain, 132
Volcanoes, action of, 43-44; in Iceland, 195; in the Dutch East Indies, 371; in Hawaii, 393; in the Andes, 468
Volga River, Russia, 113, 174, 241-242, 244
Volo, Greece, 99
Vosges Mountains, France, 85, 148, 150

WADAI MOUNTAINS, 424 Wadelai, Uganda, 426 Wady Haifa, 425 Wahhabites, African tribe, 311 Walachia, 270 Wales, 218, 224, 225, 227-228 Walloons, 160-162, 163 Ward, Frederick, 345 Warsaw, 257 Washington, George, 454 Washington, America, 449, 4613, 462, 463 Wassen, Switzerland, 172 Watt, James, 228, 344 Wci-hai-wei, China, 337, 338, 346 Welland Canal, America, 452' Wellington, New Zealand, 389 Weltevreden, Dutch East Indies, 375 Wescr River, Germany, 182 Western Australia, 384, 387, 388 White Horse Hills, England, 225 White Sea, Russia, 247 Whitney, Mount, America, 435 Wind, nature of, 36, 40-41; work of, 41; effect of, on ocean surface, 53-54 Windward Islands, the, 463 Winnipeg, Lake, Canada, 452 Wlachs, 267, 270 Wright, the brothers, 88 Wu Sung, China, 340 Wuchang River, China, 338 Wurttemberg, 180

XENOPHON, 301, Ximcnes, Cardinal, 401

YABLONOI MOUNTAINS, Siberia, 28s Yalu River, Korea, 350 " Yangtze-kiang, 332, 337, 338, 339, 342, 345 Yedo, Japan, 353-354, 364 Yellow River, China, 282 Yellow Sea, China, 331, 336, 337, 354 Yellowstone Park, North America, 390, 450 Yemen, Arabia, 309 Yen-shan Fu, China, 334 Yenisei River, Siberia, 248 Yenking, China, 334 Yokohama, Japan, 353, 360 York, England, 221 Yosemite Creek, the, 452 Yucatan, peninsula of, Mexico, 457 Yugoslavia, 263-265 Yukon River, 446 ZAMBESJ RIVER, South Africa, 427, 428, 435, 452
Zamboanga, Philippine Islands, 368
Zambos, South American race, 465-466 '
Zante, island, Greece, 100
Zanzibar, 427, 430, 432
Zealand, island, Denmark, 190
Zeebrugge, Belgium, 157
Zodiac, signs of, 29-30
Zones, the, 79
Zoroaster, 293, 323
Zulus, 418, 434
Zungana, Asia, 284
Zurich, Lake, 167

Zuyder Zee, Holland, 214, 215